

## **CLEARING PERMIT**

Granted under section 51E of the Environmental Protection Act 1986

Purpose Permit number:	10173/1
<b>Duration of Permit:</b>	From 23 July 2023 to 22 July 2028
Permit Holder:	IGO Newsearch Pty Ltd

The Permit Holder is authorised to clear native vegetation subject to the following conditions of this Permit.

#### PART I - CLEARING AUTHORISED

- 1. Land on which clearing is to be done Exploration Licence 80/4608 Exploration Licence 80/5199
- 2. Clearing authorised (purpose)

The Permit Holder is authorised to clear native vegetation for the purpose of mineral exploration.

#### 3. Area of Clearing

The Permit Holder must not clear more than 0.5 hectares of native vegetation within the area shaded yellow in Figure 1 and areas shaded yellow in Figures 2 to 3 of Schedule 1.

#### 4. Type of Clearing Authorised

The Permit Holder shall not clear native vegetation unless the purpose for which the clearing is authorised is enacted within 3 months of the authorised clearing being undertaken.

#### 5. Direction of clearing

The Permit Holder must conduct clearing activities in a slow, progressive manner into one direction to allow fauna to move into adjacent native vegetation ahead of the clearing activity.

#### PART II - MANAGEMENT CONDITIONS

### 6. Avoid, minimise and reduce the impacts and extent of clearing

In determining the amount of native vegetation to be cleared under this Permit, the Permit Holder must apply the following principles, set out in descending order of preference:

- (a) avoid the clearing of native vegetation;
- (b) minimise the amount of native vegetation to be cleared; and
- (c) reduce the impact of clearing on any environmental value.

#### 7. Weed control

When undertaking any clearing or other activity authorised under this Permit, the Permit Holder must take the following steps to minimise the risk of the introduction and spread of *weeds*:

- (a) clean earth-moving machinery of soil and vegetation prior to entering and leaving the area to be cleared;
- (b) ensure that no known *weed*-affected soil, *mulch, fill* or other material is brought into the area to be cleared; and
- (c) restrict the movement of machines and other vehicles to the limits of the areas to be cleared

#### 8. Flora management

- (a) Prior to undertaking any clearing authorised under this Permit, the Permit Holder shall engage a *botanist* to conduct a *targeted flora survey* of the Permit Area for the presence of threatened flora listed in the *Wildlife Conservation (Rare Flora) Notice* and *priority flora* in accordance with *EPA Technical Guidance*.
- (b) Where threatened flora or *priority flora* are identified in relation to Condition 9(a) of this Permit, the Permit Holder shall ensure that:
  - (i) prior to undertaking any clearing authorised under this Permit, the Permit Holder shall provide the results of the *targeted flora survey* in a report to the *CEO*;
  - (ii) no clearing occurs within 50 metres of identified threatened flora, unless approved by the CEO; and
  - (iii) no clearing of identified *priority flora* occurs and no clearing occurs within 10 metres of identified *priority flora*, unless first approved by the *CEO*.

#### PART III - RECORD KEEPING AND REPORTING

#### 9. Records to be kept

The Permit Holder must maintain records relating to the listed relevant matters in accordance with the specifications detailed in Table 1.

No.	Relevant matter	Spec	ifications
1.	In relation to the authorised clearing activities generally	(a)	the location where the clearing occurred, recorded using a Global Positioning System (GPS) unit set to Geocentric Datum Australia 1994 (GDA94), expressing the geographical coordinates in Eastings and Northings;
		(b)	the date that the area was cleared;
		(c)	the size of the area cleared (in hectares);
		(d)	actions taken in accordance with Condition 4;
		(e)	actions taken in accordance with Condition 5;
		(f)	actions taken to avoid, minimise, and reduce the impacts and extent of clearing in accordance with Condition 6; and
		(g)	actions taken to minimise the risk of the introduction and spread of weeds in accordance with Condition 7.
2.	In relation to flora management pursuant to Condition 8	(h)	the name and location of each <i>threatened flora</i> and/or <i>priority flora</i> species, recorded using a Global Positioning System (GPS) unit set to Geocentric Datum Australia 1994 (GDA94), expressing the geographical coordinates in Eastings and Northings;
		(i)	actions taken to demarcate each <i>threatened f</i> lora and/or <i>priority flora</i> species recorded and their relevant buffers; and
		(j)	actions taken to avoid the clearing of <i>threatened flora</i> and/or <i>priority flora</i> species.

Table 1: Records that must be kept

#### 10. Reporting

- (a) The Permit Holder shall provide a report to the CEO by 31 July each year for the life of this Permit, demonstrating adherence to all conditions of this Permit, and setting out the records required under Condition 9 of this Permit in relation to clearing carried out between 1 July and 30 June of the previous financial year.
- (b) If no clearing authorised under this Permit was undertaken between 1 July and 30 June of the previous financial year, a written report confirming that no clearing under this permit has been carried out, must be provided to the *CEO* by 31 July of each year.
- (c) Prior to 22 July 2028, the Permit Holder must provide to the CEO a written report of records required under Condition 10 of this Permit where these records have not already been provided under Condition 10(a) or 10(b) of this Permit.

#### DEFINITIONS

In this Permit, the terms in Table 2 have the meanings defined.

#### **Table 2: Definitions**

Term	Definition	
botanist	means a person who holds a tertiary qualification in environmental science or equivalent, and has a minimum of 2 years work experience in identification and surveys of flora native to the bioregion being inspected or surveyed, or who is approved by the <i>CEO</i> as a suitable <i>botanist</i> for the bioregion.	
CEO	the Chief Executive Officer of the Department responsible for administering the clearing provisions contained within the <i>Environmental Protection Act 1986</i> or an Officer with delegated authority under Section 20 of the <i>Environmental Protection Act 1986</i> .	
clearing	has the meaning given under section 3(1) of the EP Act.	
condition/s	a condition to which this clearing permit is subject under section 51H of the EP Act.	
department	means the department established under section 35 of the <i>Public Sector Management Act 1994</i> (WA) and designated as responsible for the administration of the EP Act, which includes Part V Division 3.	
EP Act	Environmental Protection Act 1986 (WA)	
environmental specialist	means a person who holds a tertiary qualification in environmental science or equivalent, and has experience relevant to the type of environmental advice that an environmental specialist is required to provide under this Permit, or who is approved by the <i>CEO</i> as a suitable environmental specialist.	
fill	means material used to increase the ground level, or to fill a depression.	
local provenance	means native vegetation seeds and propagating material from natural sources within 200 kilometres and the same Interim Biogeographic Regionalisation for Australia (IBRA) subregion of the area cleared.	
mulch	means the use of organic matter, wood chips or rocks to slow the movement of water across the soil surface and to reduce evaporation.	
native vegetation	has the meaning given under section 3(1) and section 51A of the EP Act.	
priority flora	means those plant taxa described as priority flora classes 1, 2, 3, or 4 in the Department of Biodiversity, Conservation and Attractions' <i>Threatened and Priority Flora List for Western Australia</i> (as amended);	
threatened flora	means those plant taxa listed as threatened flora under the <i>Biodiversity Conservation Act 2016</i> .	
weed/s	<ul> <li>means any plant –</li> <li>(a) that is a declared pest under section 22 of the <i>Biosecurity and Agriculture</i></li> </ul>	

	Management Act 2007; or	
(b)	(b) published in a Department of Biodiversity, Conservation and Attraction	
	species-led ecological impact and invasiveness ranking summary,	
	regardless of ranking; or	
(c)	not indigenous to the area concerned.	

## **END OF CONDITIONS**

1-

Travis Inman General Manager Mine Closure and Environmental Services Resource and Environmental Compliance Division 30 June 2023

Officer with delegated authority under Section 20 of the Environmental Protection Act 1986

# **SCHEDULE 1**

The boundary of the area authorised to be cleared is shown in the map below (Figure 1 - 3).

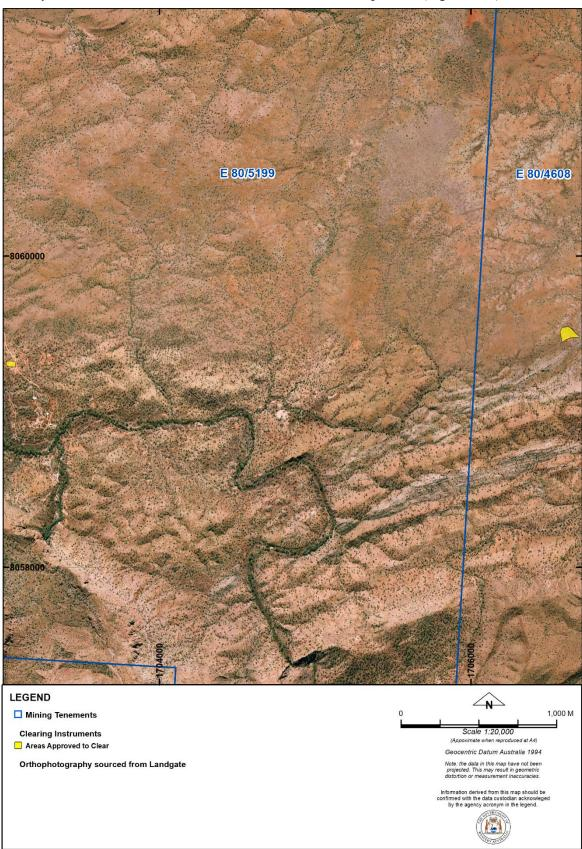


Figure 1: Map of the boundary of the area within which clearing may occur




Figure 2: Map of the boundary of the area within which clearing may occur




Figure 3: Map of the boundary of the area within which clearing may occur