

# **Attachment 2**



# **Supporting Documentation**

26

**Native Vegetation Clearing Permit** 

West Star 100x100 Drilling Programme

26 May 2023



## **TABLE OF CONTENTS**

| 1. | INTROI  | DUCTION  | 6  |
|----|---------|--|----|
|    | 1.1     | Summary of Proposal  | 8  |
|    | 1.2     | Proponent Details  | 8  |
|    | 1.3     | Proposed Clearing Activities   | 8  |
|    | 1.4     | Relevant Approvals   | 9  |
| 2. | BASEL   | INE ENVIRONMENTAL DATA   | 11 |
|    | 2.1     | Climate  | 11 |
|    | 2.2     | Existing Land Use  | 12 |
|    | 2.2.1   | Land Tenure  | 12 |
|    | 2.2.2   | Native Title and Aboriginal Heritage   | 12 |
|    | 2.3     | Soil Landscapes  | 13 |
|    | 2.4     | Flora and Vegetation   | 15 |
|    | 2.4.1   | Interim Biogeographic Regionalisation for Australia  | 15 |
|    | 2.4.2   | Regional Vegetation Mapping  | 16 |
|    | 2.4.3   | Flora and Vegetation Surveys   | 17 |
|    | 2.4.4   | Flora of Conservation Significance   | 18 |
|    | 2.4.5   | Local Vegetation Mapping   | 19 |
|    | 2.4.6   | Conservation Reserves and Significant Vegetation Communities                                       | 21 |
|    | 2.4.7   | Groundwater Dependent Ecosystems   | 23 |
|    | 2.5     | Vertebrate Fauna   | 24 |
|    | 2.5.1   | Vertebrate Fauna Surveys   | 24 |
|    | 2.5.2   | Habitat Mapping  | 24 |
|    | 2.5.3   | Conservation Significant Fauna   | 25 |
|    | 2.5.3.1 | Northern Quoll (Dasyurus hallucatus)   | 27 |
|    | 2.5.3.2 | Greater Biliby (Macrotis lagotis)  | 27 |
|    | 2.5.3.3 | Ghost Bat ( <i>Macroderma gigas</i> ) and Pilbara Leaf-nosed Bat ( <i>Rhinonicteris aurantia</i> ) | 28 |
|    | 2.5.3.4 | Western Pebble Mound Mouse (Pseudomys chapmani)  | 28 |
|    | 2.5.3.5 | Long-tailed Dunnart (Sminthopsis longicaudata)   | 29 |
|    | 2.5.3.6 | Gane's Blind Snake - Pilbara (Anilios ganei)   | 29 |
|    | 2.5.3.7 | Pilbara Olive Python (Liasis olivaceus barroni)  | 29 |
|    | 2.5.4   | Migratory and Marine Bird Species  | 30 |
|    | 2.6     | Hydrology and Hydrogeology   | 31 |
|    |         |  |    |



| 3. | ENVIR | CONMENTAL IMPACTS AND MANAGEMENT                            | 33 |
|----|-------|---|----|
|    | 3.1   | Flora and Vegetation  | 33 |
|    | 3.1.1 | Potential Risk Pathways and Impacts                         | 33 |
|    | 3.1.2 | Direct Loss of Vegetation                                   | 33 |
|    | 3.1.3 | Direct Loss of Flora of Conservation Significance           | 34 |
|    | 3.1.4 | Degradation of Vegetation                                   | 34 |
|    | 3.1.5 | Management Measures   | 35 |
|    | 3.2   | Terrestrial Fauna   | 36 |
|    | 3.2.1 | Potential Risk Pathways and Impacts                         | 36 |
|    | 3.2.2 | Direct Loss of Fauna  | 37 |
|    | 3.2.3 | Direct Loss of Fauna Habitat                                | 37 |
|    | 3.2.4 | Habitat Degradation and Fragmentation                       | 37 |
|    | 3.2.5 | Management Measures for Fauna                               | 39 |
|    | 3.3   | Hydrology and Hydrogeology                                  | 41 |
|    | 3.3.1 | Potential Risk Pathways and Impacts                         | 41 |
|    | 3.3.2 | Degradation to the Quality of Surface Water and Groundwater | 41 |
|    | 3.3.3 | Changes to Surface Water Flows                              | 41 |
|    | 3.3.4 | Management Measures for Surface Water and Groundwater       | 41 |
| 4. | ASSE  | SSMENT AGAINST THE 10 CLEARING PRINCIPLES                   | 43 |
| 5. | CONC  | LUSION  | 44 |
| 6. | REFFI | RENCES  | 45 |



## **List of Tables**

| Table 1  | Key Details of the Proposed Clearing                                 | 8   |
|----------|--|-----|
| Table 2  | Key Details of the Proponent   | 8   |
| Table 3  | Hierarchy of Soil-landscapes Intersecting the PPE                    | .14 |
| Table 4  | Beard Vegetation Units Intersecting the PPE                          | .16 |
| Table 5  | Conservation Significant Flora Identified within 10km of the PPE     | .18 |
| Table 6  | Vegetation Types Mapped Across the PPE                               | .19 |
| Table 7  | Major Habitat Types Mapped Across the PPE                            | .25 |
| Table 8  | Conservation Significant Fauna Identified within 10km of the PPE     | .26 |
| Table 9  | Risk Pathway, Impacts & Management Measures for Flora and Vegetation | .35 |
| Table 10 | Risk Pathway, Impacts & Management Measures for Fauna                | .39 |
| Table 11 | Risk Pathway, Impacts & Management Measures for Fauna                | .42 |
| Table 12 | Assessment against the 10 Clearing Principles                        | .43 |
|          |  |     |

## **List of Figures**

| Figure 1        | General location of the West Star Prospect                                    | 7      |
|-----------------|---|--------|
| Figure 2        | Purpose Permit Envelope (PPE) for West Star 100x100 Drilling Prog             | ramme9 |
| Figure 3        | Climate Averages Marble Bar Station 4106                                      | 12     |
| Figure 4        | Heritage Sites and Survey Areas   | 13     |
| Figure 5        | Location of PPE within the Capricorn and Rocklea Systems of the Nu Hills Zone | •      |
| Figure 6        | Location of the PPE within the Chichester IBRA Subregion and the V            | •      |
| Figure 7        | Conservation Significant Flora Identified within 10km of the PPE              | 19     |
| Figure 8        | Vegetation Types Mapped Across the PPE  | 21     |
| Figure 9        | Conservation Reserves and Significant Vegetation Communities Map              | o23    |
| Figure 10       | Fauna Habitat and Significant Fauna Mapped Across the PPE                     | 25     |
| Figure 11       | Conservation Significant Fauna Identified within 10 km of the PPE             | 31     |
| Figure 12. Imag | ge of Fig Pool, located in the eastern side of the PPE                        | 32     |

### **LIST OF APPENDICES**

### Appendix 1: Protected Matters Search Tool Results



## **ABBREVIATIONS**

The following table described various abbreviations and acronyms used throughout this report.

| Abbreviation | Meaning   |
|--------------|---|
| ASRIS        | Australian Soil Resource Information System                     |
| BC Act       | Biodiversity Conservation Act 2016                              |
| The Bureau   | Bureau of Meteorology   |
| CPS          | Clearing Permit System  |
| DBCA         | Department of Biodiversity, Conservation and Attractions        |
| DCCEEW       | Department of Climate Change, Energy, the Environment and Water |
| DMIRS        | Department of Mines, Industry Regulation and Safety             |
| DPIRD        | Department of Primary Industries and Regional Development's     |
| DPLH         | Department of Planning Lands and Heritage                       |
| DWER         | Department of Water and Environment Regulations                 |
| Ecologia     | Ecologia Environment Pty Ltd                                    |
| EP Act       | Environmental Protection Act 1986                               |
| EPBC Act     | Environment Protection and Biodiversity Conservation Act 1999   |
| ESA          | Environmental Sensitive Area                                    |
| Fortescue    | Fortescue Metals Group Limited                                  |
| GDE          | Groundwater Dependent Ecosystem                                 |
| IBRA         | Biogeographic Regionalisation for Australia                     |
| IDE          | Indicative Disturbance Envelope                                 |
| LUC          | Land Use Certificate  |
| NVCP         | Native Vegetation Clearing Permit                               |
| PEC          | Priority Ecological Community                                   |
| PMST         | Protected Matters Search Tool                                   |
| POW          | Programme of Work   |
| PPE          | Purpose Permit Envelope   |
| RIWI Act     | Rights in Water and Irrigation Act 1914                         |
| Spectrum     | Spectrum Ecology Pty Ltd  |
| TEC          | Threatened Ecological Community                                 |
| UCL          | Unallocated Crown Land  |



#### 1. INTRODUCTION

Fortescue Metals Group Limited (Fortescue) is proposing to clear native vegetation for the purpose of mineral exploration drilling and associated track construction to test and evaluate the West Star Project area for large tonnage iron ore resources. The proposed clearing is located approximately 110 kilometres (km) south-east of the township of Port Hedland within the Pilbara bioregion of Western Australia (Figure 1).

The West Star prospect is part of the larger Iron Bridge Magnetite Project, with mining and extraction currently occurring at the neighbouring North Star and Eastern Limb deposits. The West Star 100x100 drilling programme aims to extend and evaluate the area for large magnetite iron ore resources to add to the resource value of Iron Bridge. The programme consists of reverse circulation (RC) and diamond (DD) drilling and associated track construction within the 50m boundary of declared rare flora species *Quoya zonalis*. This programme will be conducted in stages, with the first stage expected to only include the clearing of 5 drill pads and associated tracks. Depending on results, further drilling will be conducted to further define the resource.

A maximum of 21.24 hectares (ha) of native vegetation within a permit area of 1332 ha may be cleared in order to complete the proposed drilling programme. The proposed permit boundary is shown on Figure 2.

This document has been prepared to support Fortescue's application for a Permit to Clear Native Vegetation (Purpose Permit) under the *Environmental Protection (Clearing of Native Vegetation)* Regulations 2004. It describes the scope of the proposed activities and clearing areas, as well as an assessment of the activities and clearing areas against the 10 'Clearing Principles', as defined in Schedule 5 of the *Environmental Protection Act 1986* (EP Act).





Figure 1 General location of the West Star Prospect



#### 1.1 Summary of Proposal

The key details of the Prospect and the proposed clearing are represented in Table 1.

Table 1 Key Details of the Proposed Clearing

| Site Details             |  |   |      |  |  |
|--------------------------|--|---|------|--|--|
| Prospect Name            | West Star  |   |      |  |  |
| Description of Operation | Fortescue Metals Group Limited (Fortescue) proposes to clear native vegetation for the purpose of mineral exploration drilling and associated track construction to test and evaluate the West Star Project area for large tonnage iron ore resources. |   |      |  |  |
| Total Clearing Proposed  | Indicative Disturbance Footprint of 21.24 ha, within a Purpose Permit Envelope of 1332 ha  |   |      |  |  |
| Townsont Dataile         | Tenement Details   | Tenement Details Tenem Details                                |      |  |  |
| Tenement Details         | M45/1226   | FMG Magnetite Pty Ltd (61%)<br>Formosa Steel IB Pty Ltd (39%) | Live |  |  |
| Clearing Method          | Clearing will be majority raised blade, with blade down clearing used for cut-<br>and-fill tracks and pads.  |   |      |  |  |
|                          | Clearing will be conducted mechanically using earth moving equipment.  |   |      |  |  |
| Purpose of Clearing      | The clearing is for the purpose of mineral exploration drilling and associated track construction to test and evaluate the West Star Project area for large tonnage iron ore resources.  |   |      |  |  |

#### 1.2 Proponent Details

Details of the relevant proponent are contained in Table 2 below.

Table 2 Key Details of the Proponent

| Proponent Details      |                  |                                |       |                      |  |
|------------------------|------------------|--------------------------------|-------|----------------------|--|
| Company Name           | Fortescue Metal  | Fortescue Metals Group Ltd     |       |                      |  |
| <b>ACN</b> 002 594 872 |                  |                                |       |                      |  |
| Postal Address         | Level 2, 87 Adel | aide Terrace, East Perth WA 60 | 04    |                      |  |
| Voy Contact            | Name             | Rikki Hughes                   | Phone | +61 8 6235 9312      |  |
| Key Contact            | Position         | Approvals Project Geologist    | Email | rihughes@fmgl.com.au |  |

#### 1.3 Proposed Clearing Activities

A maximum of 21.24 ha of native vegetation will be cleared within a permit boundary of 1332 ha.

The West Star exploration drilling programme consists of reverse circulation (RC) and diamond (DD) drilling, and associated pad and track construction. The RC drilling involves 170 holes on pads 20m wide and 25m long, and the DD drilling involves 10 holes on pads 20m wide and 30m long. The construction of 33.8 km of access tracks and drill lines, with an average width of 4.5m, are also required to allow light vehicles (LVs), earthworks machinery and drill rigs to safely access



the exploration programme. This exploration programme will be conducted in stages, with the first stage expected to only include the clearing of 5 drill pads and associated tracks. Depending on results, more drilling (within approved limit) will be conducted to further define the resource.

Fortescue proposes to clear native vegetation for the purpose of mineral exploration drilling and associated track construction, which has an Indicative Disturbance Footprint (IDF) of 21.24 ha (Figure 2). The purpose of this application is to allow the clearing of tracks and pads, which in some instances are within the 50 m buffer zone of known *Q. zonalis* individuals, required for the undertaking of Fortescue's exploration activities across the West Star Prospect.

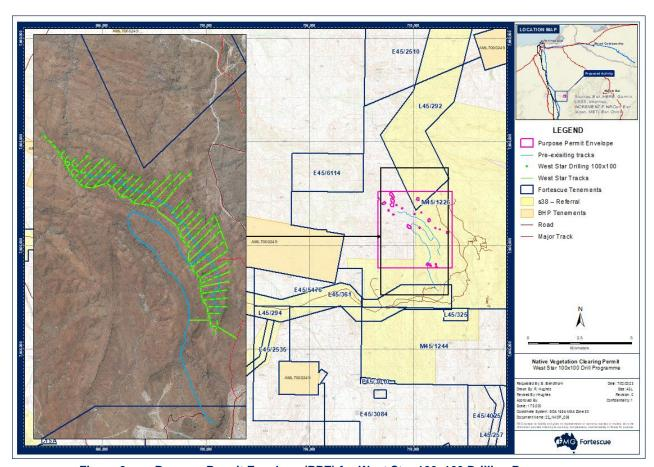


Figure 2 Purpose Permit Envelope (PPE) for West Star 100x100 Drilling Programme

#### 1.4 Relevant Approvals

A Native Vegetation Clearing Permit is required, as the proposed disturbance is located within an Environmentally Sensitive Area (ESA) declared under section 51B of the EP Act. Exemptions under the *Environmental Protection (Clearing of Native Vegetation) Regulations 2004* do not apply.

A programme of works (PoW) application has been submitted (RegID 118469) to the Department for these proposed activities, with this Native Vegetation Clearing Permit compiled to support this application due to the presence of several ESAs within the area.



As the proposed clearing for the exploration drilling programme, subject to this permit application, falls within 50 meters of known *Quoya zonalis* plants and, although all proposed disturbance is planned to avoid all recorded individuals, there may be inadvertent impacts as a result of the proposed works. Therefore, Fortescue will apply for an 'Application for Authorisation to Take Flora' under Section 40 of the *Biodiversity Conservation Act 2016* (BC Act) to account for any inadvertent impacts to the nearby *Quoya*.



#### 2. BASELINE ENVIRONMENTAL DATA

#### 2.1 Climate

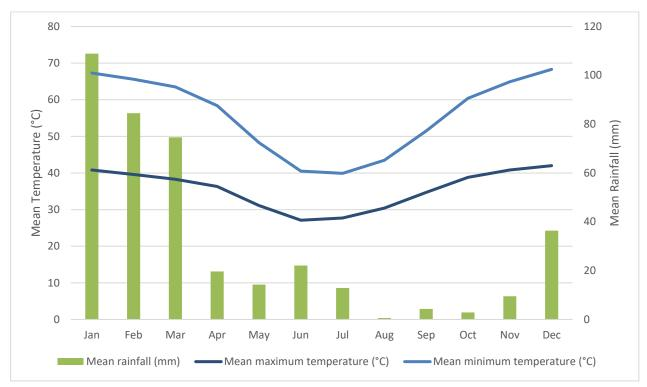
The PPE is located within the Pilbara biogeographic region of Western Australia and experiences an arid-tropical climate with two distinct seasons; a hot summer from October to April and a mild winter from May to September. Temperatures are generally high, with summer temperatures frequently exceeding 40°C. Light frosts occasionally occur inland during July and August.

The Pilbara region includes two broad climatic zones; Coastal areas, as well as some higher rainfall inland areas, which have a semi-desert tropical climate, and can experience between 9 and 11 months of dry weather, with hot humid summers and warm winters. The remaining inland areas have a dry desert climate, typically with higher temperatures and lower rainfall, and often experience up to 12 months of dry weather, with hot dry summers and mild winters (van Vreeswyk, et al., 2004).

The closest climatic station is Marble Bar (Station Number 004106), which is 60 km NE of North Star. This station has a record of monthly climate statistics from 2000 – 2022 for temperature and rainfall (Figure 3). The monthly maximum temperatures range from 27.1°c to 42.0°c, with the hottest month being Marble Bar. While monthly minimum temperatures range from 12.2°c to 26.5°c, with the coldest month being July. The average annual rainfall for Marble Bar is 391.8mm, with January and August being the wettest (108.9mm) and driest (0.6mm) months, respectively (The Bureau, 2022).

Tropical cyclones, many of which originate in the Timor Sea, along with local thunderstorms, produce much of the summer and early autumn rainfall. Although tropical cyclones in the Pilbara region are considered a significant environmental risk in coastal areas, with respect to Marble Bar and the project area, the risk of environmental damage to these inland areas is not as high. The driest months are in spring (August to October), and winter rainfall is highly variable, generally decreasing from the coast through to inland areas (McKenzie & Bullen, 2009).





**Climate Averages Marble Bar Station 4106** Figure 3

#### 2.2 **Existing Land Use**

#### 2.2.1 **Land Tenure**

The proposed disturbance occurs on Mining Licence 45/1226, held in joint venture by FMG Magnetite Pty Ltd (61%) and Formosa Steel IB Pty Ltd (39%). FMG Magnetite Pty Ltd is a wholly owned subsidiary of Fortescue located at Level 2, 87 Adelaide Terrace, East Perth WA 6004.

The proposed disturbance occurs on unallocated crown land (UCL) and Wallareenya Pastoral Lease. The manager of this lease will be notified of the activities prior to commencement.

#### Native Title and Aboriginal Heritage

The proposed activities contained within this NVCP lie across the Nyamal People #1 Native Title Determination Area (Figure 4).

To ensure compliance with the Aboriginal Heritage Act 1972 (AHA) Fortescue conducts both archaeological and ethnographic surveys over all land prior to the commencement of ground disturbing works. These surveys will be completed prior to conducting disturbance in relation to this PoW. In line with Fortescue's obligations under the AHA, all sites recorded during heritage surveys

Native Vegetation Clearing Permit: West Star Drilling Programme - M45/1226

Page 12 of 48 ELP-2922

<sup>\*</sup> Classifications are based on standard nomenclature described by Threatened Species Scientific Committee (TSSC 2016a)

<sup>\*\*</sup> This report is currently in draft and has not yet been finalised.



will be avoided by the PoW. Fortescue will also comply with new *Aboriginal Cultural Heritage Act* 2021 (ACHA) as it comes fully into effect.

Should sites of Aboriginal heritage significance be identified in the disturbance area through heritage surveys still to be completed, the proposed activity will be adjusted to avoid these sites. Following completion of heritage surveys, if deviations are required outside of the PoW area or in excess of the allowable disturbance under that PoW, Fortescue will apply to the Department of Mines, Industry Regulation and Safety (DMIRS) for a new PoW. This risk averse approach has been discussed with the Department of Planning, Lands and Heritage (DPLH) and endorsed, as it provides a high level of protection for heritage sites.

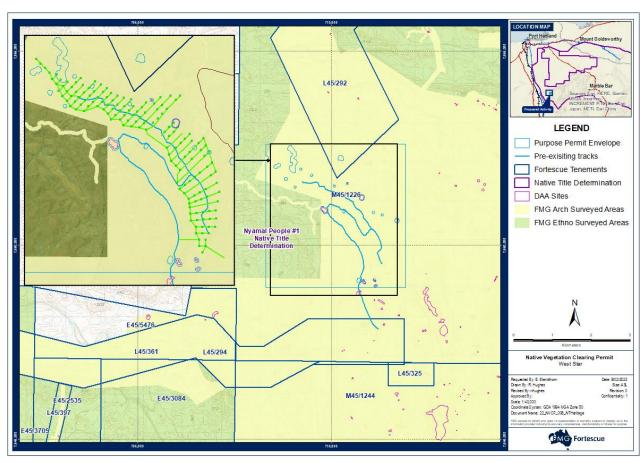


Figure 4 Heritage Sites and Survey Areas

### 2.3 Soil Landscapes

The Department of Primary Industries and Regional Development's (DPIRD) have developed Technical Report 313; Soil-Landscape of Western Australia's Rangelands and Interior (Tille, 2006). This document describes the hierarchy of soil-landscape mapping units; each level is a subdivision

Native Vegetation Clearing Permit: West Star Drilling Programme – M45/1226

Page 13 of 48

<sup>\*</sup> Classifications are based on standard nomenclature described by Threatened Species Scientific Committee (TSSC 2016a)

<sup>\*\*</sup> This report is currently in draft and has not yet been finalised.



of its preceding level. Western Australia is divided into five main Regions, which are then subdivided into Provinces. Provinces are in turn sub-divided in zones, which are then sub-divided into systems.

Tille's (2006) document also provides a description of the soil-landscape regions, provinces and zones, while Vreeswyk et al. (2004) provides a description for the land systems in Technical Bulletin 92; An Inventory and Condition Survey of the Pilbara Region, Western Australia. The PPE is located within Western region, Fortescue province, Nullagine Hills zone and Capricorn and Rocklea systems (Table 3; Figure 5).

Table 3 Hierarchy of Soil-landscapes Intersecting the PPE

| Table 3            | Hierarchy of Soil-landscapes Intersecting the PPE |   |             |
|--------------------|---|---|-------------|
| Hierarchy<br>Level | Name Description                                  |   | Extent (ha) |
| Region             | Western<br>Region                                 | Undulating plateaux (with plains, hills and ranges and coastal plains) on the rocks of the Yilgarn and Pilbara Cratons, Capricorn and Albany-Fraser Orogens and Carnarvon and Perth Basins. Deep sands (mostly red), Loamy earths (mostly red), Shallow loams (mostly red), Sandy duplexes, Stony soils and Sandy earths (mostly red). Mulga shrublands, spinifex grasslands and eucalypt woodlands/forests with acacia shrublands (and some mallee scrub, heaths and halophytic shrublands). Located in the west of Western Australia between Port Hedland, Israelite Bay, Cape Leeuwin and Exmouth. | 120,140,000 |
| Province           | Fortescue<br>Province                             | Hills and ranges (with stony plains and some alluvial plains and sandplains) on the volcanic, granitic and sedimentary rocks of the Pilbara Craton. Stony soils with Red loamy earths and Red shallow loams (and some Red/brown non-cracking clays, Red deep sandy duplexes and Red deep sands). Spinifex grasslands with kanji and snappy gum (and some mulga shrublands and tussock grasslands). Located in the Pilbara between Dampier, Port Hedland, Jigalong, Paraburdoo and Pannawonica.  | 16,005,000  |
| Zone               | Nullagine<br>Hills Zone                           | Hills and ranges (with some stony plains) on volcanic and sedimentary rocks of the Pilbara Craton (including the Hamersley Basin) with Stony soils and Red shallow loams and sands.   | 1,716,666   |
| System             | Capricorn<br>System                               | Rugged sandstone hills, ridges, stony footslopes and interfluves supporting low acacia shrublands or hard spinifex grasslands with scattered shrubs.  | 529,600     |
|                    | Rocklea<br>System                                 | Basalt hills, plateaux, lower slopes and minor stony plains supporting hard spinifex and occasionally soft spinifex grasslands with scattered shrubs.   | 2,299,300   |

The Capricorn Land System expands across 5,296 km² of the Pilbara and is typically associated with hilly ranges. It is characteristic of ragged sandstone hills and prominent ridges supporting shrubby spinifex grasslands. The predominant surface geology is sedimentary rocks, comprised of sandstone, greywacke, dolomite and shale.

Native Vegetation Clearing Permit: West Star Drilling Programme – M45/1226

Page 14 of 48

<sup>\*</sup> Classifications are based on standard nomenclature described by Threatened Species Scientific Committee (TSSC 2016a)

<sup>\*\*</sup> This report is currently in draft and has not yet been finalised.



The Rocklea Land System is widespread and very common, covering 12.7% of the Pilbara region with an area of 22,993 km<sup>2</sup>. It is characteristic of hills and plateaux landforms. The predominant surface geology is basalts and dolerite, and the soils are primarily stony soils, red shallow loams and some red shallow sands'.

A majority of clearing for the programme will be completed with a raised-blade, resulting in the shallow (<0.3 m) disturbance of soils for track and pad construction. However, in some circumstances, where pads and tracks are to be constructed on hillsides or uneven grounds, bladedown clearing will be utilised. Risks associated with acidic and metalliferous drainage, sodic and dispersive materials, and naturally occurring radioactive materials are 'not considered relevant' to the Project. The PPE is classified as 'Extremely Low Probability' for Acid Sulfate Soils. The potential occurrence of Acid Sulfate Soils across the PPE was inferred from CSIRO (2014) mapping provided by the Australian Soil Resource Information System (ASRIS).

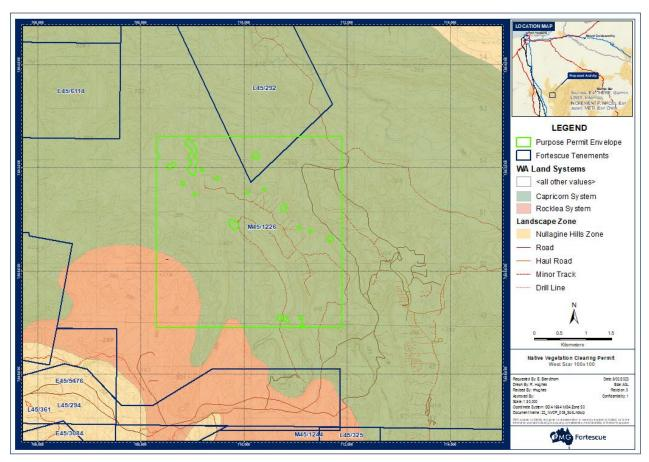


Figure 5 Location of PPE within the Capricorn and Rocklea Systems of the Nullagine Hills Zone

#### 2.4 Flora and Vegetation

#### 2.4.1 Interim Biogeographic Regionalisation for Australia

Native Vegetation Clearing Permit: West Star Drilling Programme – M45/1226

Page 15 of 48 ELP-2922

<sup>\*</sup> Classifications are based on standard nomenclature described by Threatened Species Scientific Committee (TSSC 2016a)

<sup>\*\*</sup> This report is currently in draft and has not yet been finalised.



The PPE is located within the Pilbara biogeographic region of the Interim Biogeographic Regionalisation for Australia (IBRA). The Pilbara biogeographic region incorporates 17,831,892 ha and is further divided into the Chichester (PIL1), Fortescue Plains (PIL2), Hamersley (PIL3) and Roebourne (PIL4) subregions, described in the 2002 Biodiversity Audit of Western Australia's 53 Biogeographical Subregions (McKenzie, et al., 2002). The PPE occurs entirely within the Chichester subregion of the Pilbara bioregion (Figure 6).

The Chichester subregion, as described by McKenzie, et al. (2002), is the northern section of the Pilbara Craton consisting of undulating Archean granite and basal plains with significant areas of basaltic ranges. The dominant land use of the area is grazing of native pastures, with a number of Aboriginal lands and Reserves, Crown Reserves, Conservation Areas and Mining leases (Kendrick and McKenzie, 2001). The vegetation of the Chichester subregion is described by Kendrick and McKenzie (2001) as predominantly tree and shrub steppe (hummock grassland) communities with *Eucalyptus* trees, *Acacia* shrubs and *Triodia pungens* and *T. wiseana* hummock grasses. Mulga (*Acacia aneura*) communities occur in valleys and short bunch grasslands occur on alluvial plains. Soils are primarily hard alkaline red soils on plains and pediments, and shallow and skeletal soils on the ranges.

The climate is semi-desert tropical, average 300 mm rainfall, usually in summer cyclonic or thunderstorm events. Winter rain is not uncommon. Drainage occurs to the north via numerous rivers (e.g. De Grey, Oakover, Nullagine, Shaw, Yule, Sherlock). Subregional area is 9,044,560ha (McKenzie, et al., 2002).

#### 2.4.2 Regional Vegetation Mapping

Vegetation association units have been mapped and described on a regional scale by Beard (1975) and updated by DPIRD (2012). These vegetation association units are broad scale descriptors and attempt to depict the native vegetation as it was presumed at the time of European settlement. The PPE intersects the George Ranges 82 vegetation association unit which is dominated by hummock grasslands and low tree steppes with snappy gums over *Triodia wiseana* (Table 4; Figure 6)

Table 4 Beard Vegetation Units Intersecting the PPE

| Association      | Description  | Pre-European<br>Extent (ha) | Current<br>Extent (ha) | Extent mapped within the Purpose Permit Envelope (ha) |
|------------------|--|-----------------------------|------------------------|---|
| George Ranges 82 | Hummock grasslands, low tree steppe; snappy gum over <i>T. wiseana</i> | 317,182                     | 316,855                | 1332  |

Native Vegetation Clearing Permit: West Star Drilling Programme – M45/1226

Page 16 of 48 ELP-2922

<sup>\*</sup> Classifications are based on standard nomenclature described by Threatened Species Scientific Committee (TSSC 2016a)

<sup>\*\*</sup> This report is currently in draft and has not yet been finalised.



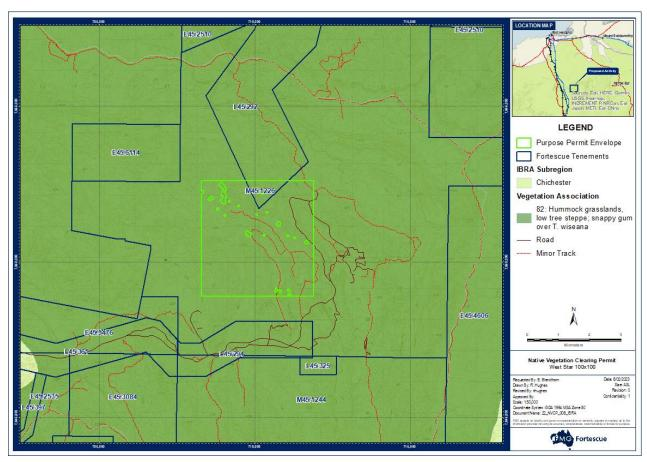


Figure 6 Location of the PPE within the Chichester IBRA Subregion and the Vegetation Association Unit

#### 2.4.3 Flora and Vegetation Surveys

A total of 10 flora and vegetation surveys have been conducted within a 10 km radius of the PPE, with four of the surveys encompassing the PPE area.

In 2011, a Level 2 Vegetation and Flora Assessment (NS-AS-EN-0001) was undertaken by ecologia Environment, on behalf of Fortescue (ecologia, 2012a); and in 2015, they undertook a regional flora survey (662MIC0023-5530-SV-EN-0001) across the Marble Bar area (ecologia, 2016).

In 2020, Spectrum Ecology undertook a *Quoya zonalis* targeted survey (IB-RP-EN-0003) and a Targeted Flora and Vegetation Survey (NS-0000-RP-EN-0001), on behalf of Fortescue (Spectrum, 2020; Spectrum, 2021).

As well as the above surveys, a search of the DBCAs Threatened and Priority Flora database (DBCA, 2022) and regional survey records was undertaken over a 10 km radius from the PPE (Table 5).

Native Vegetation Clearing Permit: West Star Drilling Programme – M45/1226

Page 17 of 48 ELP-2922

<sup>\*</sup> Classifications are based on standard nomenclature described by Threatened Species Scientific Committee (TSSC 2016a)

<sup>\*\*</sup> This report is currently in draft and has not yet been finalised.



#### 2.4.4 Flora of Conservation Significance

One threatened flora species, as listed under the Environment Protection and Biodiversity Conservation Act 1999 (EPBC Act) and the Biodiversity Conservation Act 2016 (BC Act), was identified within the 10 km search area. In addition, four flora species, as listed under the Department of Biodiversity, Conservation and Attractions (DBCA) priority list, were identified within the 10 km search area (Table 5; Figure 7). Of the five conservation significant flora species identified, only the Quoya zonalis (Endangered) and Ptilotus mollis (Priority 4) occur within close proximity to the PPE (Figure 9).

Table 5 Conservation Significant Flora Identified within 10km of the PPE

| Species Name                                   | EPBC Act*  | BC Act**   | DBCA<br>listed*** | Recorded in<br>Survey or<br>database search |
|--|------------|------------|-------------------|---|
| Quoya Zonalis (Pilbara Foxglove)               | Endangered | Schedule 2 | -                 | Database, Survey                            |
| Themeda sp. Panorama (J. Nelson et al. NS 102) | -          | -          | P1                | Database                                    |
| Triodia basitricha                             | -          | -          | P3                | Database                                    |
| Ptilotus mollis                                | -          | -          | P4                | Database, Survey                            |
| Goodenia nuda                                  | -          | -          | P4                | Database, Survey                            |

<sup>\*</sup> Classifications are based on standard nomenclature described by Threatened Species Scientific Committee (TSSC 2016a)

<sup>\*\*</sup> This report is currently in draft and has not yet been finalised.



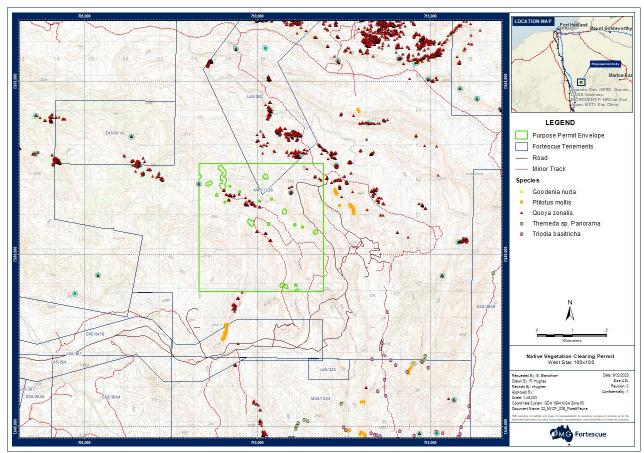


Figure 7 Conservation Significant Flora Identified within 10km of the PPE

#### 2.4.5 Local Vegetation Mapping

The PPE intersects 13 vegetation types mapped by ecologia (ecologia, 2012a). These include the *Acacia* Shrubland, *Triodia* Hummock Grassland and Ficus Open Woodland (minor) vegetation types (Table 6; Figure 8).

Table 6 Vegetation Types Mapped Across the PPE

| Vegetation Type                      | Brief Description  |
|--------------------------------------|--|
| Acacia Sparse<br>Shrubland (AaTw1)   | Grevillea wickhamii, Acacia acradenia and Acacia orthocarpa sparse mid shrubland over Triodia wiseana sparse hummock grassland over Dampiera candicans isolated herbs. |
| Triodia Hummock<br>Grassland (AaTw2) | Acacia acredinia open mid shrubland over Triodia wiseana hummock grassland.  |
| Triodia Hummock<br>Grassland (AaTw3) | Acacia tumida and Grevillea wickhamii sparse tall shrubland over Acacia acradenia open mid shrubland over Triodia wiseana hummock grassland.                           |
| Triodia Hummock<br>Grassland (AaTw4) | Acacia acradenia and Acacia inaequilatera sparse mid shrubland over Triodia wiseana and Triodia lanigera hummock grassland.  |

#### Native Vegetation Clearing Permit: West Star Drilling Programme - M45/1226

Page 19 of 48 ELP-2922

<sup>\*</sup> Classifications are based on standard nomenclature described by Threatened Species Scientific Committee (TSSC 2016a)

<sup>\*\*</sup> This report is currently in draft and has not yet been finalised.



| Vegetation Type                             | Brief Description  |
|---|--|
| Triodia Hummock<br>Grassland (AiTb)         | Acacia inaequilatera and Grevillea wickhamii sparse tall shrubland over Acacia acradenia sparse mid shrubland over Triodia basedowii and Triodia wiseana hummock grassland.                                    |
| Acacia Open<br>Shrubland (AoTw)             | Acacia orthocarpa open tall shrubland over Triodia wiseana open hummock grassland and Eriachne pulchella isolated tussock grasses.   |
| Acacia Shrubland<br>(ApTp)                  | Acacia pyrifolia, Acacia acradenia, Tephrosia rosea and Indigofera monophylla mid shrubland, over Triodia pungens open hummock grassland.  |
| Acacia Open<br>Shrubland (AtTw)             | Acacia tumida and Grevillea wickhamii open tall shrubland over Triodia wiseana open hummock grassland.   |
| Triodia Hummock<br>Grassland (EIApTw)       | Eucalyptus leucophloia isolated trees over Acacia ptychophylla sparse shrubland over Triodia wiseana open hummock grassland over Dampiera candicans and Polycarpaea holtzei isolated herbs.                    |
| Ficus Open Woodland<br>(FpAtCo)             | Ficus platypoda open woodland over Acacia tumida and Gossypium robinsonii sparse tall shrubland over Cymbopogon obtectus and Eriachne mucronata sparse tussock grassland and Cyperus hesperius isolated sedges |
| Triodia Open<br>Hummock Grassland<br>(SpTI) | Solanum phlomoides isolated low shrubs over Triodia lanigera open hummock grassland  |
| Triodia Hummock<br>Grassland (Tw1)          | Triodia wiseana and Triodia schinzii hummock grassland and Eriachne mucronata isolated hummock grasses   |
| Triodia Hummock<br>Grassland (Tw4)          | Triodia wiseana hummock grassland  |

<sup>\*</sup> Classifications are based on standard nomenclature described by Threatened Species Scientific Committee (TSSC 2016a)

 $<sup>\</sup>ensuremath{^{**}}$  This report is currently in draft and has not yet been finalised.



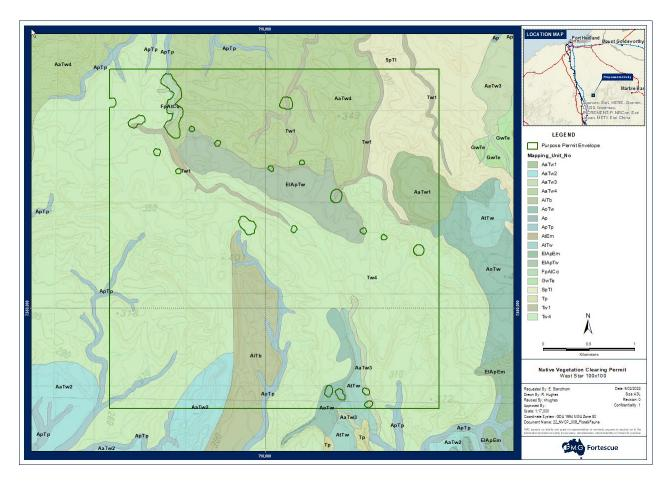


Figure 8 Vegetation Types Mapped Across the PPE

### 2.4.6 Conservation Reserves and Significant Vegetation Communities

In Western Australia, a vegetation community can be classified as a Threatened Ecological Community (TEC) by the Western Australian Minister for Environment, based on the assessment and recommendation of the Threatened Species Scientific Committee. TECs that are listed to be of State conservation significance in Western Australia are considered to be Environmentally Sensitive Areas (ESA) under Part V of the EP Act.

Potential TECs that do not meet survey criteria are added to the Priority Ecological Community (PEC) list under Priority 1, 2 or 3. Ecological communities that are adequately known, are rare but not threatened, meet criteria for "Near Threatened", or that have been recently removed from the threatened list, are placed in Priority 4. Conservation dependent ecological communities are placed in Priority 5.

The database searches reveal that the PPE does not occur within or intersect with any known TEC or PEC. However, as the PPE area intersects with the 50m buffer zone of known declared rare

Native Vegetation Clearing Permit: West Star Drilling Programme – M45/1226

Page 21 of 48

ELP-2922

<sup>\*</sup> Classifications are based on standard nomenclature described by Threatened Species Scientific Committee (TSSC 2016a)

<sup>\*\*</sup> This report is currently in draft and has not yet been finalised.



flora species, Quoya zonalis (EPBC endangered), it is considered to intersect with an ESA, as described under Part V of the EP Act.

Targeted and regional flora surveys and government database searches have identified a combined total of 128 Q. zonalis plants within the PPE area; however, a recent targeted Q.zonalis survey conducted by ecologia Environment in October 2022\*\* (report in draft) identified an additional 650 Q.zonalis plants within the PPE area.

This taxon is thought to be relatively abundant within the North Star area, with an estimated 9,848 individuals from 67 populations in 2015 (ecologia, 2016). Additionally, a total of 1'278 individuals were recorded within three areas around the North Star Project, with only 41 identified with the PPE area, during a targeted Quoya zonalis survey by Spectrum (2020). Q. zonalis was often recorded as groups of plants and was commonly recorded on rocky hillslopes high in the landscape, especially on mesa edges and gullies, and on rocky granite outcrops (Spectrum, 2020).

<sup>\*</sup> Classifications are based on standard nomenclature described by Threatened Species Scientific Committee (TSSC 2016a)

<sup>\*\*</sup> This report is currently in draft and has not yet been finalised.



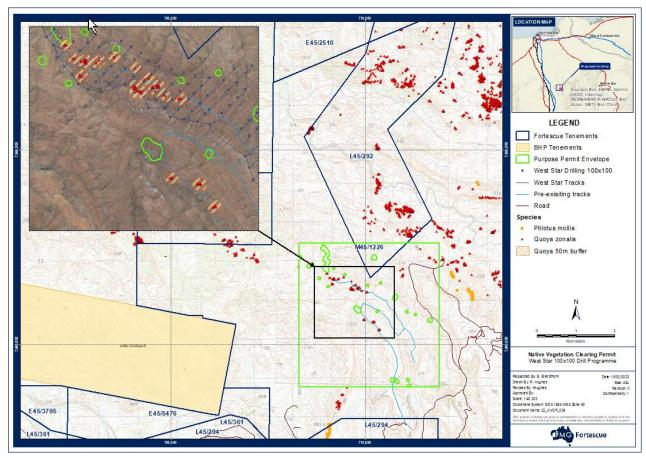


Figure 9 Conservation Reserves and Significant Vegetation Communities Map

#### 2.4.7 Groundwater Dependent Ecosystems

Groundwater Dependent Ecosystems (GDE) are ecosystems that require permanent or intermittent access to groundwater. GDEs are dependent on the presence of groundwater to meet some, or all, of their water requirement to maintain their communities of plants and animals, ecological processes and ecosystem service (Richardson, et al., 2011).

A review of the GDE Atlas found the PPE to occur within an area mapped as moderate potential for a GDE. Whilst vegetation communities mapped in the PPE (ecologia, 2012a) are not identified to be groundwater dependent, at least 19 stygofauna taxa have been recorded at the North Star Project area and surrounds (Subterranean Ecology, 2012). There is evidence to suggest that the surveyed area is part of a wider, continuous subterranean habitat.

Deeper sections of the Iron Bridge Banded Ironstone Formation, where minor volumes of groundwater in fractured rock systems may be encountered, do not contain cavities and therefore do not provide habitat for stygofauna (Subterranean Ecology, 2012). The alluvial aquifer associated

Native Vegetation Clearing Permit: West Star Drilling Programme – M45/1226

Page 23 of 48

<sup>\*</sup> Classifications are based on standard nomenclature described by Threatened Species Scientific Committee (TSSC 2016a)

<sup>\*\*</sup> This report is currently in draft and has not yet been finalised.



with the Turner River provides a large area of suitable stygofauna habitat along with many other alluvial aquifers surrounding the North Star area.

A majority of clearing for the programme will be completed with a raised-blade, resulting in the shallow (<0.3 m) disturbance of soils for track and pad construction. However, in some circumstances, where pads and tracks are to be constructed on hillsides or uneven grounds, bladedown clearing will be utilised. Potential risks associated with blade-down clearing are minimal and are not expected to impact GDEs, as the disturbance will be on hillsides and mesas and is not expected to intersect groundwater.

#### 2.5 Vertebrate Fauna

#### 2.5.1 Vertebrate Fauna Surveys

A desktop assessment identified four vertebrate fauna surveys that were undertaken within 10 km of the PPE, one of which encompasses the PPE area.

Ecologia Environment undertook a Level 2 Terrestrial Vertebrate Fauna Assessment (660NS-00000-RP-EN-0001) across the PPE in 2011 on behalf of Fortescue (ecologia, 2012b).

A search of the Protected Matters Search Tool (PMST) (Appendix 1), DBCAs Threatened and Priority Flora database and regional survey records (DCCEEW, 2022; DBCA, 2022) was undertaken over a 10 km radius from the PPE.

#### 2.5.2 Habitat Mapping

The PPE intersects two habitat types mapped by ecologia Environment (ecologia, 2012b). These include the Hills/Ranges/Plateau and the Rocky Escarpments (Ridges / Mesa / Cliffs / Outcrops / Breakaways) habitat types (Table 7; Figure 10).

A majority of the PPE area (96.6%) is mapped as the Hills/Ranges/Plateau habitat. This habitat type is characterised by an open vegetation structure with small clumps of Spinifex and scattered low and mid-sized shrubs (ecologia, 2012b). Critical habitat for conservation significant fauna species Northern Quoll, Pilbara Leaf-nosed Bat and Pilbara Olive Python within the PPE area is associated with the Rocky Escarpments habitat, which covers less than 4% of the PPE area.

The Rocky Escarpments fauna habitat was identified as being of conservation significance as it was critical habitat for the Northern Quoll and the Pilbara Leaf-nosed Bat. Where this habitat coincides with permanent or long-term pools, it was also considered critical habitat for the Pilbara Olive Python (ecologia, 2012b). The Rocky Escarpments habitat provides denning habitat for the Northern Quoll, roost caves for the Pilbara Leaf-nosed Bat and the Ghost Bat, and rock faces and permanent water pools for the Pilbara Olive Python to forage, shed their skin and mate.

Native Vegetation Clearing Permit: West Star Drilling Programme – M45/1226

Page 24 of 48

<sup>\*</sup> Classifications are based on standard nomenclature described by Threatened Species Scientific Committee (TSSC 2016a)

<sup>\*\*</sup> This report is currently in draft and has not yet been finalised.



| Table 7 | Major Habitat | ypes Mapped | Across the PPE |
|---------|---------------|-------------|----------------|
|---------|---------------|-------------|----------------|

| Habitat Type  | Brief Description  |  |
|---|--|--|
| Hills/Ranges/Plateau  | Open vegetation structure with low sparse Eucalypts and shrubland of <i>Acacia</i> sp. <i>Senna</i> sp. and <i>Solanum lasiophyllum</i> over tussock grassland of <i>Triodia</i> sp. |  |
| Rocky Escarpments<br>(Ridges/Mesa/Cliffs/Outcrops/Breakaways) | Cliff faces along rocky ridges and breakaways with numerous vertical and horizontal crevices and rocky gorges with semi-permanent waterholes.  |  |

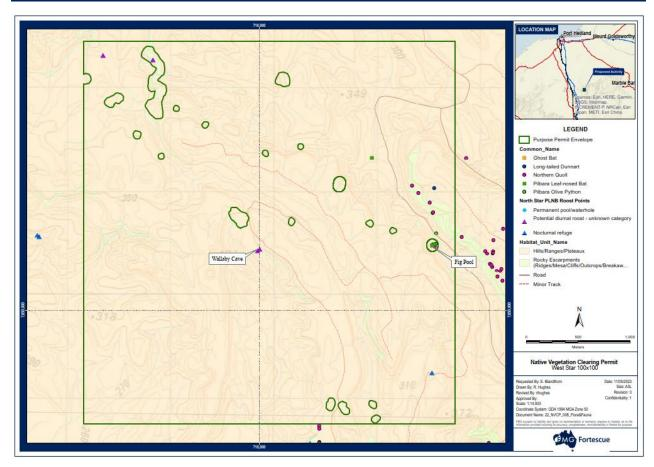


Figure 10 Fauna Habitat and Significant Fauna Mapped Across the PPE

#### 2.5.3 Conservation Significant Fauna

A total of 15 vertebrate fauna species, listed as either threatened fauna (EPBC Act, BC Act Schedule) or as priority fauna (DBCA Priority list) have been recorded within, or have the potential to occur within, the 10 km search area (Table 8; Figure 11). Of the 15 conservation significant fauna species identified, three threaten and one priority species have been recorded within the PPE.

Both the Northern Quoll and Long-tailed Dunnart species were recorded by ecologia Environment during the fauna survey in 2012 (ecologia, 2012b). Additionally, fauna monitoring surveys

Native Vegetation Clearing Permit: West Star Drilling Programme – M45/1226

Page 25 of 48

<sup>\*</sup> Classifications are based on standard nomenclature described by Threatened Species Scientific Committee (TSSC 2016a)

<sup>\*\*</sup> This report is currently in draft and has not yet been finalised.



conducted on behalf of Fortescue during 2014, 2015/16 and 2019 recorded Northern Quoll, Pilbara Leaf-nosed Bat and Pilbara Olive Python species within the PPE area.

Table 8 Conservation Significant Fauna Identified within 10km of the PPE

| Smaring Name  | Conservation Status                   |            | Recorded in Survey |                            |  |
|---|---------------------------------------|------------|--------------------|----------------------------|--|
| Species Name  | EPBC Act                              | BC Act     | DBCA listed        | or Database Search         |  |
| Birds   |                                       |            |                    |                            |  |
| Calidris ferruginea (Curlew Sandpiper)  | Critically<br>Endangered<br>Migratory | Schedule 1 | -                  | Database Search            |  |
| Erythrotriorchis radiatus (Red Goshawk)   | Endangered                            | Schedule 2 | -                  | Database Search            |  |
| Pezoporus occidentalis (Night Parrot)   | Endangered                            | Schedule 2 | -                  | Database Search            |  |
| Rostratula australis) / (Rostratula<br>benghalensis (sensu lato)) (Australian<br>Painted Snipe) | Endangered<br>Migratory               | Schedule 2 | -                  | Database Search            |  |
| Falco hypoleucos (Grey Falcon)  | Vulnerable                            | Schedule 3 | -                  | Database Search            |  |
| Mammals   |                                       |            | •                  |                            |  |
| Dasyurus hallucatus (Northern Quoll)  | Endangered                            | Schedule 2 | -                  | Database Search,<br>Survey |  |
| Macrotis lagotis (Greater Bilby)  | Vulnerable                            | Schedule 3 | -                  | Database Search            |  |
| Macroderma gigas (Ghost Bat)  | Vulnerable                            | Schedule 3 | -                  | Database Search,<br>Survey |  |
| Rhinonicteris aurantia (Pilbara Leaf-nosed Bat)   | Vulnerable                            | Schedule 3 | -                  | Database Search,<br>Survey |  |
| Pseudomys chapmani (Western Pebblemound Mouse)  | -                                     | -          | P4                 | Database Search,<br>Survey |  |
| Sminthopsis longicaudata (Long-tailed Dunnart)  | -                                     | -          | P4                 | Database Search,<br>Survey |  |
| Dasykaluta rosamondae (Little Red Kaluta)   | -                                     | -          | Other              | Survey                     |  |
| Reptiles  |                                       |            |                    |                            |  |
| Liasis olivaceus barroni (Olive Python -<br>Pilbara subspecies)                                 | Vulnerable                            | Schedule 3 | -                  | Database Search,<br>Survey |  |
| Liopholis kintorei (Great Desert Skink)   | Vulnerable                            | Schedule 3 | -                  | Database Search            |  |
| Anilios ganei (Gane's blind snake - Pilbara)  | -                                     | -          | P1                 | Database Search,<br>Survey |  |

Based on preferred habitat, species which are possible and likely to occur within the PPE are discussed below.

Native Vegetation Clearing Permit: West Star Drilling Programme – M45/1226

Page 26 of 48

<sup>\*</sup> Classifications are based on standard nomenclature described by Threatened Species Scientific Committee (TSSC 2016a)

<sup>\*\*</sup> This report is currently in draft and has not yet been finalised.



#### 2.5.3.1 Northern Quoll (Dasyurus hallucatus)

Northern Quolls are broadly distributed across the Pilbara bioregion. Habitat considered critical to the survival of this species includes rocky gorges and escarpments, diverse eucalypt forests with hollow logs, and offshore islands (DCCEEW, 2005).

The Level 2 Terrestrial Vertebrate Fauna Assessment (660NS-00000-RP-EN-0001) by ecologia Environment (ecologia, 2012b) identified potential denning habitat for the Northern Quoll among the rocky escarpment habitat type within the PPE area, with at least 20 confirmed individuals of the Northern Quoll within the rocky escarpments/gullies and drainage habitats mapped across the survey area. A total of seven individual recordings were noted within the PPE area during this fauna survey, all associated with the Rocky Escarpment habitat mapped on the eastern edge of the PPE.

Some potential denning habitat may occur within the rocky escapements in the eastern boundary, however this area will be avoided during proposed activities and ground-disturbing activities will only be conducted during the day. The PPE area may also be utilised by the Northern Quoll, whilst foraging or transiently moving through the area; however, as the proposed disturbance is majority on the top of mesas and hills, away from the cliff edges, and the disturbance is low impact and temporary, it is unlikely that the proposed works will have a significant impact on the conservation status or distribution of this species.

#### 2.5.3.2 Greater Biliby (Macrotis lagotis)

The Bilby is a solitary, nocturnal animal that digs and shelters in burrows. The species occupies a wide range of vegetation types including open tussock grassland on uplands and hills; mulga woodland/shrubland on ridges and rises; and, hummock grassland (spinifex) growing on sandplains and dunes, drainage systems, salt-lake systems and other alluvial areas. Distribution of the species is now largely restricted to the Gibson, Little Sandy and Great Sandy Deserts, and parts of the Pilbara, Dampierland, Central Kimberley and Ord-Victoria Plains bioregions.

No sign of bilbies were found during the vertebrate survey conducted by ecologia (2012b) or any records noted during Government database searches. However, some habitat suitable for bilbies may exist within the area, particularly the stony plains with Spinifex and scattered shrubs habitat type in the southwest.

The PPE may be utilised by bilbies, whilst foraging or transiently moving through the area; however, as the proposed disturbance is not considered ideal habitat for this species, it is unlikely that the proposed works will have a significant impact on its conservation status or distribution.

<sup>\*</sup> Classifications are based on standard nomenclature described by Threatened Species Scientific Committee (TSSC 2016a)

<sup>\*\*</sup> This report is currently in draft and has not yet been finalised.



#### 2.5.3.3 Ghost Bat (*Macroderma gigas*) and Pilbara Leaf-nosed Bat (*Rhinonicteris aurantia*)

The Ghost Bat and Pilbara Leaf-nosed Bat (PLNB) are mainly found in the arid zone near rock outcrops, and roosts in caves, mines and rock clefts. The main threat to the Ghost Bat and Pilbara Leaf-nosed Bat is the loss of its remaining roost sites (DCCEEW, 2022; DCCEEW, 2022). A survey undertaken across the region identified potential foraging and dispersal habitat for the Pilbara Leaf-nosed Bat among the Rocky ridge/breakaway/gorge and Drainage line/River/Creek (Minor/Major) habitat types mapped by ecologia (2012b). The Hills, Ranges Plateaux and Minor Drainage Lines habitats may be used for foraging and dispersal by these species, although they do not represent denning, roosting, or breeding habitat.

Results from the survey by ecologia Environment (2012b) included one record of the Ghost Bat and 18 records of the PLNB within the rocky escarpments and gorges/gullies habitats across the survey area.

Additionally, a regional bat survey (650GV-5530-RP-EN0002) by GHD in 2020 contained 126 recordings of the PLNB and 10 recordings of the Ghost Bat. It also included the identification of several potential roosting sites within the PPE area; one classed as a nocturnal refuge in the southeast corner of the PPE and one as a Diurnal Roost (occasional use)\* (GHD, 2021). The latter cave (Wallaby Cave) is located adjacent to an existing track (Error! Reference source not found., w hich will be maintained as part of this proposed disturbance, however, no new disturbance is expected here.

Vegetation (NS-AS-EN-0001) and fauna (660NS-00000-RP-EN-0001) mapping by ecologia Environment (ecologia, 2012a & 2012b), and targeted bat surveys (650GV-5530-RP-EN0002) by GHD (2021) across the region have indicated the potential for suitable roosting, dispersal and foraging habitat to occur within PPE. Notably, only a small area (<4%) within the PPE may provide foraging and roosting habitat for both species. As the proposed disturbance is located away from the identified diurnal roosts and nocturnal refuges, and a majority of disturbance is planned on the top of mesas and hills, away from the cliff edges, it is unlikely that the proposed works will have a significant impact on the conservation status or distribution of either species.

#### 2.5.3.4 Western Pebble Mound Mouse (*Pseudomys chapmani*)

This mouse is widely distributed, but patchy within the region, occurring across the central and southern Pilbara and extends into smaller ranges of the Little Sandy Desert (Start, 2008). Western Pebble-mound mice inhabit gently sloping hills of rocky ranges where the ground is stony and vegetated by Spinifex with a sparse overstorey of eucalypts and scattered shrubs of *Senna*, *Acacia* and *Ptilotus*. Ecologia (2012b) recorded four burrows/mounds of Western Pebble-mound Mouse within the *Triodia* Hummock Grassland and Acacia Shrubland habitats mapped across the survey area. It is possible that the Western Pebble-mound Mouse may be found within the PPE. However,

Native Vegetation Clearing Permit: West Star Drilling Programme – M45/1226

Page 28 of 48

<sup>\*</sup> Classifications are based on standard nomenclature described by Threatened Species Scientific Committee (TSSC 2016a)

<sup>\*\*</sup> This report is currently in draft and has not yet been finalised.



the temporary nature of the clearing will unlikely have a significant impact on the conservation status or distribution of this species.

#### 2.5.3.5 Long-tailed Dunnart (Sminthopsis longicaudata)

The Long-tailed Dunnart is common in rocky screes, flat top hills and plateaus, sandstone ranges and breakaway habitat in the Pilbara, in spinifex hummock grasslands with sparse overstorey (Western Australian Museum , 2021). Ecologia (ecologia, 2012b) recorded one individual of the Long-tailed Dunnart within the PPE area, associated with *Triodia* Hummock Grassland and *Acacia* Shrubland habitat.

As the PPE encompasses vegetation habitats suitable for Long-tailed Dunnarts, this species may be found in the PPE, however it is unlikely that the proposed disturbance will have a significant impact on the conservation status or distribution of this species.

#### 2.5.3.6 Gane's Blind Snake - Pilbara (Anilios ganei)

The Gane's Blind Snake grows on average to 30 cm and is restricted to the Pilbara region, typically found between Newman and Pannawonica. This species is thought to be associated with moist gullies and gorges (Wilson and Swan, 2010). However, little is known about this species as it was recently described in 1998 and represented in the WA Museum by only eight specimens recorded from scattered localities at Pannawonica, Millstream and Newman (Bush and Maryan, 2011). The Rocky Escarpment within the project area potentially supports this species.

Two individual recordings of the Gane's Blind Snake have been made during monitoring surveys in 2014 (ecologia, 2015) and 2018 (Spectrum, 2019). Both recordings were within the *Acacia* Shrubland habitat, outside of the PPE area, within a 10km buffer. Therefore, this species may occur in the PPE, however it is unlikely that the proposed activities will have a significant impact on the conservation status or distribution of this species.

#### 2.5.3.7 Pilbara Olive Python (*Liasis olivaceus barroni*)

The Pilbara Olive Python is known to inhabit watercourses and areas of permanent water in rocky gorges and gullies (DCCEEW, 2022).

Ecologia (2012b) recorded 9 individuals of the Pilbara Olive Python within the *Triodia* Hummock Grassland and *Acacia* Shrubland habitats mapped across the survey area, however no recordings were located within the PPE. A monitoring survey carried-out in 2019 by Spectrum Ecology (Spectrum, 2019) noted one recorded sighting of the python within the PPE, nearby the eastern rocky ridge/breakaway/gorge mapped habitat and a permanent pool (Figure 10).

Native Vegetation Clearing Permit: West Star Drilling Programme – M45/1226

Page 29 of 48 ELP-2922

<sup>\*</sup> Classifications are based on standard nomenclature described by Threatened Species Scientific Committee (TSSC 2016a)

<sup>\*\*</sup> This report is currently in draft and has not yet been finalised.



The survey identified potential nesting, dispersal and foraging habitat for the Pilbara Olive Python among the Rocky Escarpment habitat mapped within the PPE.

There is one recorded permanent pool (Fig Pool; Figure 12) in the eastern side of the PPE area; however, this has been excised from the proposed PPE and will be avoided during ground disturbing activities.

The Pilbara Olive Python may move transiently through the application area especially during times of heavy rainfall when ephemeral drainage lines are flowing or contain pooled water. However, due to the small scale of clearing associated with this Permit, and the positioning of tracks and pads away from watercourses, it is unlikely this project will adversely impact the conservation status or distribution of this species.

#### 2.5.4 Migratory and Marine Bird Species

Migratory and Marine bird species migrate to Australia along the East Asian-Australian Flyway and some of these bird species are known to use inland wetlands as their dominant habitat (Hansen et al. 2016). These bird species could potentially use suitable wetland habitats such as the Fortescue Marsh to migrate across the inland regions of Australia as they move to non-breeding sites in southern Australia. Migration pathways are not distinct, moving across any part of the Pilbara region and utilising any available wetland habitats.

- Australian Painted Snipe (Rostratula australis)
- Australian Kestrel (Falco cenchroides)
- Whistling Kite (Haliastur sphenurus)
- Sacred Kingfisher (Todiramphus sanctus)
- Magpie Lark (Grallina cyanoleuca)
- Barn Swallow (*Hirundo rustica*)
- Black-eared Cuckoo (Chalcites osculans)
- Cattle Egret (Bubulcus ibis)
- Common Sandpiper (Actitis hypoleucos)
- Curlew Sandpiper (Calidris ferruginea)
- Fork-tailed Swift (Apus pacificus)
- Grey Wagtail (Motacilla cinerea)
- Oriental Plover (Charadrius veredus)
- Oriental Pratincole (Glareola maldivarum)
- Pectoral Sandpiper (Calidris melanotos)
- Rainbow Bee-eater (Merops ornatus)
- Sharp-tailed Sandpiper (Calidris acuminata)
- Yellow Wagtail (Motacilla flava)
- White-bellied Sea-Eagle (Haliaeetus leucogaster)

Native Vegetation Clearing Permit: West Star Drilling Programme – M45/1226

Page 30 of 48

ELP-2922

<sup>\*</sup> Classifications are based on standard nomenclature described by Threatened Species Scientific Committee (TSSC 2016a)

<sup>\*\*</sup> This report is currently in draft and has not yet been finalised.



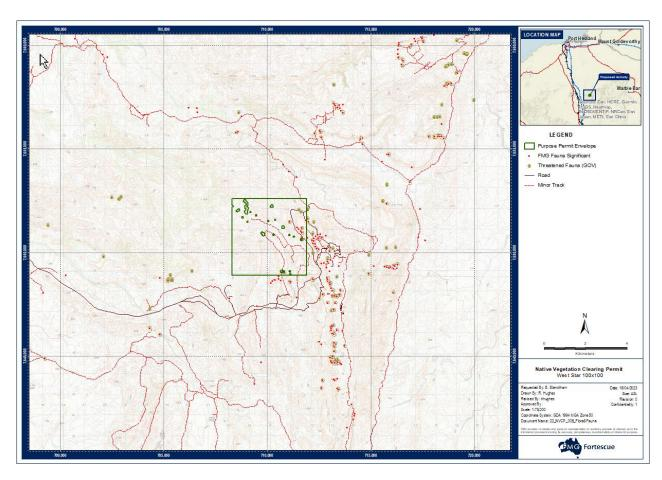


Figure 11 Conservation Significant Fauna Identified within 10 km of the PPE

#### 2.6 Hydrology and Hydrogeology

The PPE occurs within the Turner River Catchments and is not located within any designated Public Drinking Water Source Areas (PDWSA). The Turner River has a catchment of 4,802 km<sup>2</sup> and is a major river of the Port Hedland Coast Catchment (Worley Parsons, 2012a).

Drainage lines in the region are ephemeral and generally only flow for short durations following rainfall events (Worley Parsons, 2012a). Intermittent flows normally occur during the wet season with long periods of no flow during the dry season.

The Six Mile Creek, a major creek, runs north to south approximately 10km to the east of the PPE (DWER, 2018). The PPE is largely situated on the hill tops at the head of local drainage catchments. A few minor drainage lines may be intercepted by clearing.

The PPE is located within the Pilbara Groundwater Area, a proclaimed groundwater area under the *Rights in Water and Irrigation Act 1914* (RIWI Act). This area has been identified as the Port Hedland Coast and De Grey River Basins, the hydrogeology is characterised by Precambrian rocks

Native Vegetation Clearing Permit: West Star Drilling Programme – M45/1226

Page 31 of 48

<sup>\*</sup> Classifications are based on standard nomenclature described by Threatened Species Scientific Committee (TSSC 2016a)

<sup>\*\*</sup> This report is currently in draft and has not yet been finalised.



of which are principally volcanics, shales and iron formation. The Combined Fractured Rock Aquifer contains groundwater within the fractures of these Precambrian rocks.

There is one recorded permanent pool (Fig Pool; Figure 12) in the eastern side of the PPE area; however, this has been excised from the proposed PPE and will be avoided during ground disturbing activities.

Fig Pool is largely sustained by groundwater. Activities within the local surface water catchment upstream of Fig Pool are expected to be minimal (i.e. minor light vehicle access roads only) and vegetation associated with Fig Pool is not expected to be cleared. During ground disturbing activities, management measures will be put in place to minimise the risk of accidental clearing and manage water quality during the construction of LV access tracks and drill pads. Consequently, negligible impacts to Fig Pool are expected.




Figure 12. Image of Fig Pool, located in the eastern side of the PPE.

Native Vegetation Clearing Permit: West Star Drilling Programme – M45/1226

Page 32 of 48 ELP-2922

<sup>\*</sup> Classifications are based on standard nomenclature described by Threatened Species Scientific Committee (TSSC 2016a)

<sup>\*\*</sup> This report is currently in draft and has not yet been finalised.



#### 3. ENVIRONMENTAL IMPACTS AND MANAGEMENT

#### 3.1 Flora and Vegetation

#### 3.1.1 Potential Risk Pathways and Impacts

There has been considerable effort expended to ensure the proposed works associated with this application, will have as minimal an impact on flora and vegetation as practicable.

Fortescue has identified a number of potential risk pathways associated with the proposed works which may impact flora and vegetation, including:

- Unauthorised or over clearing;
- Unauthorised vehicle movement;
- Introduction of weed species via increased vehicle movement; and
- Increased dust emissions/deposition via vehicle movement.

These risk pathways have the potential to cause:

- Direct loss of vegetation;
- Direct loss of conservation significant flora; and
- Degradation of vegetation

#### 3.1.2 Direct Loss of Vegetation

The Georges Ranges 82 vegetation association unit is not representative of a threatened or priority ecological community (TEC or PEC) and makes up 3.5% of the Chichester IBRA sub-region. Fortescue proposes to clear an IDF of 21.24ha which equates to <0.01% of the Georges Ranges 82. This application is for the temporary clearing for a low-disturbance exploration programme and so the proposed clearing is unlikely to pose a significant threat to the vegetation communities within the PPE.

Vegetation mapping by ecologia (2012a) identified a small patch of escarpment springs vegetation (FpAtCo) within the PPE area. This vegetation community is described as ficus open woodland and is thought to be restricted to very small areas, accounting for 0.4% of the total area mapped. This vegetation is also described to be of particular habitat significance to local fauna (i.e. Pilbara Olive Python and the Northern Quoll) and is thought to support a number of flora such as *Ficus platypoda* which, whilst not of Priority status, have high habitat specificity and are therefore locally restricted (ecologia, 2012a).

Native Vegetation Clearing Permit: West Star Drilling Programme – M45/1226

Page 33 of 48 ELP-2922

<sup>\*</sup> Classifications are based on standard nomenclature described by Threatened Species Scientific Committee (TSSC 2016a)

<sup>\*\*</sup> This report is currently in draft and has not yet been finalised.



Although a small patch of this vegetation community has been mapped in proximity to the proposed disturbance footprint, a majority of this area has been excised from the PPE and will be avoided where possible. The proposed disturbance is not expected to significantly impact this vegetation community.

#### 3.1.3 Direct Loss of Flora of Conservation Significance

A total of 778 individual plants of the endangered species *Quoya zonalis*, have been recorded within the PPE area (Figure 9) in targeted flora and vegetation surveys (ecologia, 2016; Spectrum, 2020; Spectrum, 2021; ecologia, 2022\*\*). Although, the proposed disturbance footprint is less than 2% of the total PPE area and is planned to avoid all recorded individuals, there may be inadvertent impacts as a result of the proposed works. Therefore, Fortescue will submit an 'Application for Authorisation to Take Flora' under Section 40 of the *Biodiversity Conservation Act 2016* (BC Act), to account for any inadvertent impacts to nearby *Quoya*.

#### 3.1.4 Degradation of Vegetation

Degradation of vegetation can occur as a result of indirect impacts such as introduction of weeds and increase dust emissions.

#### Weeds

Clearing for development and increased movement of vehicles, including earth moving machinery may result in the spread of existing or the establishment of new, populations of weed species. Increased numbers of weeds can significantly impact vegetation community health as introduced species and native vegetation compete for water, nutrients and sunlight, resulting in degradation of vegetation.

#### Dust

Dust interferes with physiological processes such as transpiration in vegetation. Whilst background levels of dust are high in the Pilbara, elevated dust loads can be caused by vegetation clearing, ground disturbance and vehicle movement.

Research on the effects of dust deposition on vegetation health has been undertaken for Australian conditions. This research indicates that vegetation health is not impacted by the direct physical effects of mineral dust deposition until relatively high surface loads are experienced, at >7g/m²/month (Doley, 2006).

Clearing and maintenance of the access track associated with this application is likely to cause dust deposition on adjacent vegetation, however deposition levels will not approach the significant levels referred to in Doley (2006).

Native Vegetation Clearing Permit: West Star Drilling Programme – M45/1226

Page 34 of 48

<sup>\*</sup> Classifications are based on standard nomenclature described by Threatened Species Scientific Committee (TSSC 2016a)

<sup>\*\*</sup> This report is currently in draft and has not yet been finalised.



### 3.1.5 Management Measures

Based on the types of risk pathways identified, Fortescue has established relevant management action in order to minimise any impact on flora and vegetation (Table 9). Overall, Fortescue will continue to implement management strategies in accordance with our *Exploration Environmental Management Plan* (E-PL-EN-0002 Rev 7d) to minimise impacts on and protect conservation significant flora and vegetation.

Table 9 Risk Pathway, Impacts & Management Measures for Flora and Vegetation

| Risk Pathway and Impacts  | Management Actions  |  |  |
|---|---|--|--|
|   | Where significant flora and vegetation have been identified,<br>ensure they are recorded in the Corporate GIS and<br>Document Management System and appropriately flagged in<br>the field.  |  |  |
|   | Review the proposed ground disturbance and clearing against flora and vegetation data to avoid/minimise clearing of significant flora and vegetation.   |  |  |
| Unauthorised or over clearing   | Ensure staff and contractors are aware of the location of significant flora and vegetation on site and their responsibility to ensure they are protected.   |  |  |
| <ul> <li>resulting in unwanted direct loss of flora and vegetation</li> <li>Unauthorised or over clearing resulting in direct loss of conservation significant flora</li> </ul> | Conduct vegetation clearing in accordance with a permit issued under the Land Use Certificate Procedure 100-PR-TA-0001. Internal Land Use Certificates (LUC) will be required prior to commencement of activities, which may include: |  |  |
| conservation significant nora   | <ul> <li>pre-clearance checks for conservation significant flora<br/>and/or vegetation undertaken by suitably experienced<br/>personnel prior to ground disturbance,</li> </ul>   |  |  |
|   | o areas to be cleared clearly delineated both on maps and on the ground,  |  |  |
|   | <ul> <li>post-clearing audits undertaken to assess compliance with<br/>internal permits.</li> </ul>   |  |  |
|   | Any plants that may be impacted will be flagged prior to clearing works, as per the requirements of the S40 permit.   |  |  |
| Unauthorised vehicle<br>movement resulting in direct<br>loss of flora and vegetation  | <ul> <li>Vehicles will be confined to defined roads and access tracks.</li> <li>All Threatened and Priority Flora are to be identified on the</li> </ul>  |  |  |
| Unauthorised vehicle     movement resulting direct loss     of conservation significant flora   | ground by appropriate flagging prior to clearing.   |  |  |

Native Vegetation Clearing Permit: West Star Drilling Programme – M45/1226

Page 35 of 48

<sup>\*</sup> Classifications are based on standard nomenclature described by Threatened Species Scientific Committee (TSSC 2016a)

<sup>\*\*</sup> This report is currently in draft and has not yet been finalised.



| Risk Pathway and Impacts  | Management Actions  |  |
|---|---|--|
|   | <ul> <li>Ensure staff and contractors are aware of the location of<br/>significant flora and vegetation on site and their responsibility<br/>to ensure they are protected.</li> </ul> |  |
| Introduction of weed species     via increased vehicle     movement resulting in     degradation of vegetation                                      | <ul> <li>Vehicles will be confined to defined roads and access tracks.</li> <li>Weed Hygiene Management will be implemented as per Weed Management Plan 100-PL-EN-1017.</li> </ul>    |  |
| Vehicle movements, ground disturbance and clearing activities leading to increased dust emissions/deposition resulting in degradation of vegetation | <ul> <li>Vehicles will be confined to defined roads and access tracks.</li> <li>Vehicles will adhere to appropriate speed limits on all roads.</li> </ul>                             |  |

## 3.2 Terrestrial Fauna

### 3.2.1 Potential Risk Pathways and Impacts

There has been considerable effort expended to ensure the proposed works associated with this application, will have as minimal an impact on terrestrial fauna as practicable.

Fortescue has identified a number of potential risk pathways associated with the proposed works which may impact fauna, including:

- Unauthorised or over clearing;
- Unauthorised vehicle movement;
- Entrapment of fauna in holes or sumps;
- Introduction of weed species via increased vehicle movement; and
- Fauna and vehicle interaction.

These risk pathways have the potential to cause:

- Direct loss of fauna;
- Direct loss of fauna habitat; and
- Habitat degradation and fragmentation.

Native Vegetation Clearing Permit: West Star Drilling Programme – M45/1226

Page 36 of 48 ELP-2922

<sup>\*</sup> Classifications are based on standard nomenclature described by Threatened Species Scientific Committee (TSSC 2016a)

<sup>\*\*</sup> This report is currently in draft and has not yet been finalised.



#### 3.2.2 Direct Loss of Fauna

Increased movement of vehicles, including earth moving machinery may result in fauna injury or death. Vehicles may strike fauna species on roads, particularly slow-moving animals or species that are easily startled. Vehicles travelling at night are more likely to strike native fauna when visibility is reduced and animals are more active. Species such as birds of prey are also likely to feed off dead carcases on roads and may also become victim to vehicle strike.

Fortescue keeps a record of all vehicle-related fauna incidents. The species with the highest number of vehicle strikes at Fortescue's sites is the kangaroo, usually at dawn and dusk.

Due to their migratory habits, it is likely any migratory or protected marine birds would avoid clearing areas, disperse into the surrounding landscape which supports similar habitat and return once rehabilitation is complete. Therefore, it is unlikely the proposed activities would significantly impact on the conservation status of these species.

### 3.2.3 Direct Loss of Fauna Habitat

The Capricorn Land System is common and widespread across the Nullagine Hills Zone (30.85%). Fortescue proposes to clear an IDF of 21.24ha which equates to <0.01% of the Capricorn Land System. The proposed clearing is unlikely to pose significant threat to fauna habitat within the PPE.

Critical habitat for the Northern Quoll, Pilbara Olive Python and Pilbara Leaf-nosed Bat has been mapped in the area (ecologia, 2012b), associated with the rocky ridges/breakaway/rocky gorges habitat. This fauna habitat covered a total of 519.8ha in the survey area, and so the 23ha of rocky ridges/breakaway/rocky gorges habitat within the PPE equates to less than 5% of the habitat area mapped during the survey. This application is for the temporary clearing for an exploration drilling programme and so this disturbance is considered to be minimal and will not cause a significant impact on these species.

## 3.2.4 Habitat Degradation and Fragmentation

Vegetation clearing has the potential to result in fragmentation of fauna habitat reducing the connectivity of fauna populations. Fauna with large home ranges, such as ground mammals, are likely to be most at risk of habitat fragmentation.

Critical habitat for several conservation significant fauna has been identified within the PPE, however it only constitutes 4.4% of the area. The indicative footprint makes up only 21.24ha (1.59%) of the PPE, therefore, the proposed disturbance is unlikely to pose significant threat to fauna habitat within the PPE. Management measures will be implemented to minimise clearing and maintain connectivity between fauna habitats.

Native Vegetation Clearing Permit: West Star Drilling Programme – M45/1226

Page 37 of 48

<sup>\*</sup> Classifications are based on standard nomenclature described by Threatened Species Scientific Committee (TSSC 2016a)

<sup>\*\*</sup> This report is currently in draft and has not yet been finalised.



Habitat degradation and fragmentation may also occur as a result of indirect impacts such as introduction of weeds.

#### Weeds

The introduction of weeds can lead to an indirect impact on native fauna by causing habitat degradation and fragmentation. Areas of dense weed infestation can reduce the ability of fauna to move through their habitat and impact on their ability to forage. Weed species palatable to feral herbivores may attract these animals to the area causing an increase in predation of native species, potential land degradation and further spreading of weed species either by movement of soil or in the animal's dung.

Through the implementation of weed hygiene management measures, it is not expected that the proposed works will result in significant spread of or the introduction of new weed populations.

The proposed programme will use the *Land Use Certification Procedure* (100-PR-TA-0001) and *Weed Management Plan* (100-PL-EN-1017) to reduce the risk of introduction of weeds. Key management measures will include:

- Implement vehicle hygiene procedures to ensure vehicles are free of soil and vegetative matter on arrival to site.
- Undertake targeted weed surveys to determine the presence and distribution of weeds;
- Maintain data for the location of recorded weeds;
- LUC assessments will include desktop assessment of weed presence in proposed disturbance areas;
- Provide information and training to staff and contractors on potential weed impacts and weed management;

The Vehicle Hygiene Procedure (E-EN-PP-1134) will be implemented to control the risk of introduction and spread of weeds from vehicle movements. This document outlines the procedures to manage weeds and obtain a weed hygiene certificate. It also states the requirement to establish weed quarantine areas where vehicles can move freely within the area, but incoming vehicles must have weed certification.

The Weed Hygiene Certificate (E-EN-ET-0001) will be required for each item of plant and equipment, including vehicles entering site. This process will outline inspection and certification requirements to ensure that vehicles and plant are clean of soil or vegetative material that potentially carries weed seeds, prior to entering site.

Native Vegetation Clearing Permit: West Star Drilling Programme – M45/1226

Page 38 of 48

<sup>\*</sup> Classifications are based on standard nomenclature described by Threatened Species Scientific Committee (TSSC 2016a)

<sup>\*\*</sup> This report is currently in draft and has not yet been finalised.



## 3.2.5 Management Measures for Fauna

Based on the types of risk pathways identified, Fortescue has established relevant management action in order to minimise any impact on terrestrial fauna (Table 10). Overall, Fortescue will continue to implement management strategies in accordance with our *Exploration Environmental Management Plan* (E-PL-EN-0002 Rev 7d) and conditions imposed under Ministerial Statement (MS) 993 to minimise impacts on and protect conservation significant fauna species and fauna habitat.

Table 10 Risk Pathway, Impacts & Management Measures for Fauna

| Table 10 Risk Pathway, Impacts & Management Measures for Fauna   |  |  |  |  |
|--|--|--|--|--|
| Risk Pathway and Impacts   | Management Actions   |  |  |  |
| <ul> <li>Unauthorised or over clearing resulting in direct loss of fauna habitat</li> <li>Unauthorised or over clearing</li> </ul> | <ul> <li>Where conservation significant fauna and associated habitat has been identified, ensure they are recorded in the Corporate GIS and Document Management System.</li> <li>Review the proposed ground disturbance and clearing against fauna data to avoid/minimise clearing of conservation significant fauna habitat.</li> <li>Ensure staff and contractors are provided with appropriate training to ensure conservation significant fauna and associated habitat are protected.</li> <li>Conduct vegetation clearing in accordance with a permit issued under the Land Use Certificate Procedure 100-PR-TA-0001. Internal Land Use Certificates (LUC) will be required prior to commencement of activities, which may include:         <ul> <li>pre-clearance checks for conservation significant flora and/or vegetation undertaken by suitably experienced personnel prior to ground disturbance,</li> </ul> </li> </ul> |  |  |  |
| resulting in habitat fragmentation   | <ul> <li>areas to be cleared clearly delineated both on maps and on the ground,</li> <li>post-clearing audits undertaken to assess compliance with internal permits.</li> </ul>  |  |  |  |
|  | <ul> <li>MS993 – Condition 10: A Pilbara Leaf-nosed Bat Habitat Survey and Research Plan will be prepared and implemented in accordance with Condition 10-6 of MS 993.</li> <li>MS993 – Condition 11: Iron Bridge will implement the Northern Quoll Management Plan (662MI-5500-PL-EN-0001, Appendix 3642) as required under Condition 11 of MS 993 which outlines actions such as:         <ul> <li>equipment design will be specified to be within Australian standard noise limits;</li> </ul> </li> </ul>  |  |  |  |

Native Vegetation Clearing Permit: West Star Drilling Programme – M45/1226

Page 39 of 48

<sup>\*</sup> Classifications are based on standard nomenclature described by Threatened Species Scientific Committee (TSSC 2016a)

<sup>\*\*</sup> This report is currently in draft and has not yet been finalised.



| Risk Pathway and Impacts   | Management Actions   |  |
|--|--|--|
|  | <ul> <li>vehicle speed limits will be enforced for all Project roads and tracks;</li> <li>Noise emissions will comply with the Environmental Protection (Noise) Regulations 1997.</li> </ul>   |  |
| Unauthorised vehicle movement<br>resulting in resulting in direct<br>loss of fauna habitat   | Vehicles will be confined to defined roads and access tracks.  |  |
|  | Vehicles will be confined to defined roads, access tracks and drill lines.   |  |
|  | Vehicles will adhere to appropriate speed limits on all roads.   |  |
| Unauthorised vehicle movement     Vehicle movement will be restricted to define the desired to desired the desired the desired to desired the desired | Vehicle movement will be restricted to daylight hours only.  |  |
| resulting fauna strike   | Where injury or death has occurred to native fauna as a result of Fortescue exploration activities, investigate and report the incident. Causes of incidents will be determined and management procedures will be modified (as required), with measures taken to prevent re-occurrence of incidents. |  |

<sup>\*</sup> Classifications are based on standard nomenclature described by Threatened Species Scientific Committee (TSSC 2016a)

<sup>\*\*</sup> This report is currently in draft and has not yet been finalised.



## 3.3 Hydrology and Hydrogeology

### 3.3.1 Potential Risk Pathways and Impacts

The PPE is situated on the hill tops at the head of local drainage catchments, a few minor drainage lines (unnamed) may be intercepted by clearing.

Fortescue has identified a number of potential risk pathways associated with the proposed works which may impact surface water and groundwater, including:

- Hydrocarbon spills;
- Increased risk of flooding cause by unauthorised or over clearing; and
- Increased risk of erosion cause by unauthorised or over clearing.

These risk pathways have the potential to cause:

- Degradation to the quality of surface water and groundwater; and
- Changes to surface water flows.

## 3.3.2 Degradation to the Quality of Surface Water and Groundwater

There is potential for hydrocarbon spills from vehicle fuel leaks or other accidents. This could in turn result in contamination of surface or ground waters. The risk of hydrocarbon spills is low, and with the implementation of management measures impacts are considered minor.

## 3.3.3 Changes to Surface Water Flows

Flooding events have the potential to significantly alter surface water flows. The PPE crosses a small number of minor drainage lines. Given the disturbance proposed is only temporary and typically occurs on the top of hills in the area, the clearing unlikely to significantly alter surface water flows or raise the potential for flooding.

The Pilbara is an actively eroding landscape and as such, sediment loads are expected to be naturally high during surface water flow events. Clearing for this proposal will expose a small area of bare surface but this is unlikely to significantly increase erosion or sediment loads during surface water flow events, particularly given its location at the top of the catchment.

### 3.3.4 Management Measures for Surface Water and Groundwater

Based on the types of risk pathways identified, Fortescue has established relevant management actions in order to minimise any impact on surface water and groundwater (Table 11). Overall, Fortescue will continue to implement management strategies in accordance with our *Exploration*Native Vegetation Clearing Permit: West Star Drilling Programme – M45/1226

Page 41 of 48

<sup>\*</sup> Classifications are based on standard nomenclature described by Threatened Species Scientific Committee (TSSC 2016a)

<sup>\*\*</sup> This report is currently in draft and has not yet been finalised.



Environmental Management Plan (E-PL-EN-0002 Rev 7d) to minimise impacts on and protect surface water and groundwater.

Table 11 Risk Pathway, Impacts & Management Measures for Fauna

| Risk Pathway and Impacts   | Management Actions  |  |
|--|---|--|
| Hydrocarbon spills resulting in<br>the degradation of surface water<br>and groundwater quality   | <ul> <li>Hydrocarbons and chemicals will be transported, stored and handled in accordance with the applicable legislation and Australian Standards.</li> <li>Spill response equipment to be available in each vehicle.</li> </ul> |  |
| <ul> <li>Increased risk of flooding and<br/>erosion cause by unauthorised<br/>or over clearing, resulting in<br/>changes to surface water flows</li> </ul> | <ul> <li>Floodways will be constructed at drainage line crossings</li> <li>Clearing of individual trees within the creek will be restricted to those absolutely necessary.</li> </ul>   |  |

<sup>\*</sup> Classifications are based on standard nomenclature described by Threatened Species Scientific Committee (TSSC 2016a)

<sup>\*\*</sup> This report is currently in draft and has not yet been finalised.



## 4. ASSESSMENT AGAINST THE 10 CLEARING PRINCIPLES

The EP Act includes 10 principles that provide decision makers with a guide on whether native vegetation should be cleared. The principles, outlined in 'Schedule 5 – Principles for Clearing Native Vegetation', are used as a comparative tool by DWER and DMIRS in determining whether clearing activities are environmentally acceptable and capable of being appropriately managed. Table 12 assesses the proposed clearing against these Principles.

Table 12 Assessment against the 10 Clearing Principles

|  | inciple Assessment against the 10 Clear  | Assessment   |  |
|--|--|--|--|
| <ul> <li>a. Native vegetation should not be cleared<br/>if it comprises a high level of biological<br/>diversity.</li> </ul> |  | Not likely to be at Variance  Most vegetation communities mapped within the PPE have also been identified outside of the PPE and are not considered to be comprised of a high biological diversity compared to the surrounding area. The escarpment springs vegetation community will be avoided during clearing activities where possible.  |  |
| b.   | Native vegetation should not be cleared if it comprises the whole or a part of, or is necessary for the maintenance of, a significant habitat for fauna indigenous | Not likely to be at Variance  The rocky escarpment habitat comprises of only 4.4% of the PPE.  The clearing and exploration activities associated with this application are temporary and unlikely to have a significant impact of the conservation of the species.  |  |
| C.   | Native vegetation should not be cleared if it includes or is necessary for the continued existence of rare flora.  | Not likely to be at Variance  A targeted flora surveys by ecologia (2016) and Spectrum (2020 & 2021) identified the presence of <i>Quoya zonalis</i> (EPBC endangered) within the survey area. The PPE intersects the buffer zone of approximately 778 individual plants, however, no direct loss is expected from the proposed clearing. Fortescue will attain an 'Application for Authorisation to Take Flora' under Section 40 of the Biodiversity Conservation Act 2016 (BC Act) for any inadvertent impacts to the species. |  |
| d.   | Native vegetation should not be cleared if it comprises the whole or a part of or is necessary for the maintenance of a threatened ecological community.           | Not at Variance  The vegetation within the PPE is not representative of a Threatened Ecological Community.   |  |
| e.   | Native vegetation should not be cleared if it is significant as a remnant of native vegetation in an area that has been extensively cleared.                       | Not at Variance The Chichester IBRA sub-bioregion remains at 99.9% of its pre-European extent. The PPE does not occur in an area that has been extensively cleared.  |  |
| f.   | Native vegetation should not be cleared if it is growing in, or in association with,   | Not likely to be at Variance   |  |

Native Vegetation Clearing Permit: West Star Drilling Programme – M45/1226

Page 43 of 48

<sup>\*</sup> Classifications are based on standard nomenclature described by Threatened Species Scientific Committee (TSSC 2016a)

<sup>\*\*</sup> This report is currently in draft and has not yet been finalised.



| Pri | nciple   | Assessment   |  |
|-----|--|--|--|
|     | an environment associated with a watercourse or wetland.   | The PPE occurs on top of hills and on slopes. Only very minor drainage lines will be intercepted by the clearing. Surface drainage will be maintained.   |  |
| g.  | Native vegetation should not be cleared if the clearing of the vegetation is likely to cause appreciable land degradation.   | Not likely to be at Variance  The management measures detailed in previous sections will assist in reducing the likelihood of land degradation occurring as a result of clearing for this permit. These management measures include surface water and weed management measures and progressive rehabilitation to reduce the amount of cleared land potentially at risk of erosion. |  |
| h.  | Native vegetation should not be cleared if the clearing of the vegetation is likely to have an impact on the environmental values of any adjacent or nearby conservation area. | Not at Variance  There are no nearby conservation areas. The nearest conservation area to the PPE is Mungaroona Range Nature Reserve approximately 75km south-west of the PPE.   |  |
| i.  | Native vegetation should not be cleared if the clearing of vegetation is likely to cause deterioration in the quality of surface or underground water.                         | Not at Variance  Majority of clearing is on top of a hill, and therefore not likely to impact surface or groundwater.  No groundwater dependent vegetation communities will be cleared during proposed activities.  Appropriate stormwater, vegetation clearing and materials handling management measures will be put in place to minimise the potential impact on water quality. |  |
| j.  | Native vegetation should not be cleared if the clearing of the vegetation is likely to cause, or exacerbate, the incidence or intensity of flooding.                           | Not at Variance Given the pads and tracks position in the landscape, changes to surface water flows will be negligible.  |  |

## 5. CONCLUSION

In conclusion, the proposal is considered to be not at variance with Principles d, e, h, i and j and not likely to be at variance to principles a, b, c, f and g.

- The area to be cleared is located in common vegetation types, which are not representative of threatened ecological communities.
- This permit is for the temporary clearing of an exploration programme, with a maximum DRF of 21.24ha removed during this clearing.
- The clearing occurs on the top of hills and slopes and will not impact on surface water flow.
- No conservation estate occurs within close proximity to the clearing.
- The area is not an area of remnant vegetation.
- Management measures will reduce the impacts to as low as reasonably practicable.

Native Vegetation Clearing Permit: West Star Drilling Programme – M45/1226

Page 44 of 48

<sup>\*</sup> Classifications are based on standard nomenclature described by Threatened Species Scientific Committee (TSSC 2016a)

<sup>\*\*</sup> This report is currently in draft and has not yet been finalised.



#### 6. REFERENCES

- Astron, 2016. *Pilbara Groundwater Dependent Vegetation Literature Review,* s.l.: Unpublished report prepared for Fortescue Metals Group Ltd .
- Beard, J. S., 1975. Vegetation Survey of Western Australia: Pilbara 1:1 000,000 Vegetation Series, s.l.: University of Western Australia Press, Nedlands, WA.
- CSIRO, 2014. Australian Soil Resource Information System (ASRIS). [Online] Available at: <a href="https://www.asris.csiro.au/">https://www.asris.csiro.au/</a> [Accessed 2023].
- DAFWA, 2012. Soil-Landscape Mapping, s.l.: Department of Agriculture and Food WA.
- DBCA, 2021. *Threatened Ecological Communities (DPAW-020)*. WA: Department of Biodiversity Conservation and Attractions.
- DBCA, 2023. Threatened and Priority Flora (DBCA-036). Perth: s.n.
- DCCEEW, 2005. Northern Quoll (Dasyurus hallucatus). [Online]

Available at:

https://www.dcceew.gov.au/environment/biodiversity/threatened/assessments/dasyurus-hallucatus-2005 [Accessed 2022].

DCCEEW, 2023. Protected Matters Search Tool (PMST). [Online]

Available at: <a href="https://pmst.awe.gov.au/#/map?lng=131.52832031250003&lat=-28.671310915880834&zoom=5&baseLayers=Imagery,ImageryLabels">https://pmst.awe.gov.au/#/map?lng=131.52832031250003&lat=-28.671310915880834&zoom=5&baseLayers=Imagery,ImageryLabels</a> [Accessed 2023].

DCCEEW, 2022. Species Profile and Threats Database: Liasis olivaceus barroni — Olive Python (Pilbara subspecies). [Online]

Available at: http://www.environment.gov.au/cgi-

bin/sprat/public/publicspecies.pl?taxon\_id=66699 [Accessed 2022].

DCCEEW, 2022. Species Profile and Threats Database: Macroderma gigas — Ghost Bat. [Online]

Available at: http://www.environment.gov.au/cgi-

bin/sprat/public/publicspecies.pl?taxon\_id=174 [Accessed 2022].

DCCEEW, 2022. Species Profile and Threats Database: Rhinonicteris aurantia (Pilbara form) — Pilbara Leaf-nosed Bat. [Online]

Available at: https://www.environment.gov.au/cgi-

bin/sprat/public/publicspecies.pl?taxon\_id=82790 [Accessed 2022].

- Doley, D., 2006. Airborne particulates and vegetation: Review of physical interactions. *Clean Air ande Environment Quality*, Volume 2, p. 40.
- DPIRD, 2012. Soil-Landscape Mapping, s.l.: Formerly the Department of Agriculture and Food WA.
- DWER, 2023. Hydrographic Catchments Catchments (DWER-028). Perth: s.n.
- DWER, 2023. Hydrography, Linear (Hierarchy) (DWER-031). Perth: s.n.
- DWER, 2023. Clearing Regulations Environmentally Sensitive Areas (DWER-046). WA: Department of Water and Environmental Regulation (DWER).
- ecologia Environment. 2012a. North Star Vegetation and Flora Assessment. Unpublished report for Fortescue Metals Group.
- ecologia Environment. 2012b. North Star Project Level 2 Terrestrial Vertebrate Fauna Assessment. Unpublished report prepared for Fortescue Metals Group Ltd.

Native Vegetation Clearing Permit: West Star Drilling Programme - M45/1226

Page 45 of 48

<sup>\*</sup> Classifications are based on standard nomenclature described by Threatened Species Scientific Committee (TSSC 2016a)

<sup>\*\*</sup> This report is currently in draft and has not yet been finalised.



- ecologia Environment. 2015 North Star Hematite project, EPBC Listed Threatened Fauna Monitoring Report 2014. Unpublished report for Fortescue Metals Group.
- ecologia Environment. 2016. *Pityrodia* sp. Marble Bar Regional Flora Survey. Unpublished report for Fortescue Metals Group.
- GHD. 2021. Targeted Bat Surveys for Spectrum Ecology IBO Glacier Valley Survey Report
- iNaturalist Australia, 2022. Western Pebble Mouse (Pseudomys chapmani). [Online] Available at: <a href="https://inaturalist.ala.org.au/taxa/45207-Pseudomys-chapmani">https://inaturalist.ala.org.au/taxa/45207-Pseudomys-chapmani</a> [Accessed October 2022].
- Kendrick, P and McKenzie, N. 2001, 'Pilbara 1 (PIL1 Chichester subregion)', in: *A biodiversity audit of Western Australia's 53 biogeographical subregions in 2002*, eds. JE May & NL McKenzie, Department of Conservation and Land Management, Western Australia, pp. 547-558.
- McAlpin, S., 2001. A Recovery Plan for the Great Desert Skink (Egernia kintorei) 2001-2011. [Online]

Available at:

- https://www.dcceew.gov.au/environment/biodiversity/threatened/publications/recovery/recovery-plan-great-desert-skink [Accessed 2022].
- McKenzie, N. L. & Bullen, R. D., 2009. The echolocation calls, habitat relationships, foraging niches and communities of Pilbara microbats.. Records of the Western Australian Museum Supplement 78,. pp. pp. 123-155..
- McKenzie, N. L., May, J. E. & McKenna, S., 2002. *Bioregional Summary of the 2002 Biodiversity Audit for WA*, Perth: Department of Conservation and Land Management (CALM).
- Richardson, E. et al., 2011. Australian groundwater dependent ecosystems toolbox part 1: assessment framework, Canberra: National Water Commission.
- Schoknecht, N. & Pathan, S., 2013. Soil Groups of Western Australia A Simple Guide to the Main Soils of Western Australia, South Perth: Department of Agriculture and Food.
- Spectrum Ecology. 2019. Operational Areas, Nullagine and North Star: Conservation Significant Fauna Monitoring 2018. Unpublished report for Fortescue Metals Group.
- Spectrum Ecology. 2020. Quoya Zonalis Targeted Flora Survey, Iron Bridge. Unpublished report for Fortescue Metals Group.
- Spectrum Ecology. 2021. Targeted Flora and Vegetation Survey, Iron Bridge, Unpublished report for Fortescue Metals Group.
- Start, A. N., 2008. Western Pebble-mouse, Pseudomys chapmani. in S van Dyk and R Strahan (eds), The Mammals of Australia, pp. 621-2.
- Subterranean Ecology. 2012. North Star Project: Subterranean Fauna Survey. Unpublished report for Fortescue Metals Group.
- The Bureau, 2022. *Climate Statistics for Australian Locations Paraburdoo Aero (7185)*. [Online] Available at: <a href="http://www.bom.gov.au/climate/averages/tables/cw\_007185.shtml">http://www.bom.gov.au/climate/averages/tables/cw\_007185.shtml</a> [Accessed 12 October 2022].
- Tille, P., 2006. Soil-landscapes of Western Australia's Rangelands and Arid Interior, s.l.: DPIRD (Formerly Department of Agriculture and Food).
- van Vreeswyk, A. M., Payne, A. M., Leighton, K. A. & Hennig, P., 2004. *An Inventory and Condition Survey of the Pilbara Region, Western Australia*, Perth: Department of Agriculture and Food Western Australia.

Native Vegetation Clearing Permit: West Star Drilling Programme - M45/1226

Page 46 of 48

<sup>\*</sup> Classifications are based on standard nomenclature described by Threatened Species Scientific Committee (TSSC 2016a)

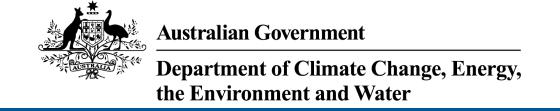


- Western Australian Museum , 2021. Long-tailed Dunnart (Sminthopsis longicaudata). [Online] Available at: <a href="https://museum.wa.gov.au/online-collections/names/sminthopsis-longicaudata">https://museum.wa.gov.au/online-collections/names/sminthopsis-longicaudata</a> [Accessed 2022].
- Wilson, S. and Swan, G. 2010. A complete guide to reptiles of Australia, 3rd edition. New Holland.
- Worley Parsons. (2012a). Surface Water Studies, North Star Hematite Project. Unpublished.

<sup>\*</sup> Classifications are based on standard nomenclature described by Threatened Species Scientific Committee (TSSC 2016a)

<sup>\*\*</sup> This report is currently in draft and has not yet been finalised.

## **Appendix 1: Protected Matters Search Tool Results**



# **EPBC Act Protected Matters Report**

This report provides general guidance on matters of national environmental significance and other matters protected by the EPBC Act in the area you have selected. Please see the caveat for interpretation of information provided here.

Report created: 10-May-2023

**Summary** 

**Details** 

Matters of NES
Other Matters Protected by the EPBC Act
Extra Information

Caveat

**Acknowledgements** 

# **Summary**

## Matters of National Environment Significance

This part of the report summarises the matters of national environmental significance that may occur in, or may relate to, the area you nominated. Further information is available in the detail part of the report, which can be accessed by scrolling or following the links below. If you are proposing to undertake an activity that may have a significant impact on one or more matters of national environmental significance then you should consider the <u>Administrative Guidelines on Significance</u>.

| World Heritage Properties:                   | None |
|--|------|
| National Heritage Places:                    | None |
| Wetlands of International Importance (Ramsar | None |
| Great Barrier Reef Marine Park:              | None |
| Commonwealth Marine Area:                    | None |
| Listed Threatened Ecological Communities:    | None |
| Listed Threatened Species:                   | 12   |
| Listed Migratory Species:                    | 10   |

## Other Matters Protected by the EPBC Act

This part of the report summarises other matters protected under the Act that may relate to the area you nominated. Approval may be required for a proposed activity that significantly affects the environment on Commonwealth land, when the action is outside the Commonwealth land, or the environment anywhere when the action is taken on Commonwealth land. Approval may also be required for the Commonwealth or Commonwealth agencies proposing to take an action that is likely to have a significant impact on the environment anywhere.

The EPBC Act protects the environment on Commonwealth land, the environment from the actions taken on Commonwealth land, and the environment from actions taken by Commonwealth agencies. As heritage values of a place are part of the 'environment', these aspects of the EPBC Act protect the Commonwealth Heritage values of a Commonwealth Heritage place. Information on the new heritage laws can be found at <a href="https://www.dcceew.gov.au/parks-heritage/heritage">https://www.dcceew.gov.au/parks-heritage/heritage</a>

A <u>permit</u> may be required for activities in or on a Commonwealth area that may affect a member of a listed threatened species or ecological community, a member of a listed migratory species, whales and other cetaceans, or a member of a listed marine species.

| Commonwealth Lands:                                 | None |
|---|------|
| Commonwealth Heritage Places:                       | None |
| Listed Marine Species:                              | 15   |
| Whales and Other Cetaceans:                         | None |
| Critical Habitats:                                  | None |
| Commonwealth Reserves Terrestrial:                  | None |
| Australian Marine Parks:                            | None |
| Habitat Critical to the Survival of Marine Turtles: | None |

## **Extra Information**

This part of the report provides information that may also be relevant to the area you have

| State and Territory Reserves:           | None |
|---|------|
| Regional Forest Agreements:             | None |
| Nationally Important Wetlands:          | None |
| EPBC Act Referrals:                     | 5    |
| Key Ecological Features (Marine):       | None |
| Biologically Important Areas:           | None |
| Bioregional Assessments:                | None |
| Geological and Bioregional Assessments: | None |

# **Details**

# Matters of National Environmental Significance

| Listed Threatened Species [Resource Information  |                           |  |                 |
|--|---------------------------|--|-----------------|
| Status of Conservation Dependent and E Number is the current name ID.                        | extinct are not MNES unde | er the EPBC Act.                                       |                 |
| Scientific Name  | Threatened Category       | Presence Text  | Buffer Status   |
| BIRD   |                           |  |                 |
| Calidris ferruginea  |                           |  |                 |
| Curlew Sandpiper [856]   | Critically Endangered     | Species or species habitat may occur within area       | In feature area |
| Erythrotriorchis radiatus  |                           |  |                 |
| Red Goshawk [942]  | Endangered                | Species or species habitat may occur within area       | In feature area |
| Falco hypoleucos   |                           |  |                 |
| Grey Falcon [929]  | Vulnerable                | Species or species habitat likely to occur within area | In feature area |
| Pezoporus occidentalis   |                           |  |                 |
| Night Parrot [59350]   | Endangered                | Species or species habitat may occur within area       | In feature area |
| Rostratula australis   |                           |  |                 |
| Australian Painted Snipe [77037]   | Endangered                | Species or species habitat may occur within area       | In feature area |
| MAMMAL   |                           |  |                 |
| Dasyurus hallucatus  |                           |  |                 |
| Northern Quoll, Digul [Gogo-Yimidir],<br>Wijingadda [Dambimangari], Wiminji<br>[Martu] [331] | Endangered                | Species or species habitat known to occur within area  | In feature area |
| Macroderma gigas   |                           |  |                 |
| Ghost Bat [174]  | Vulnerable                | Species or species habitat known to occur within area  | In feature area |
| Macrotis lagotis   |                           |  |                 |
| Greater Bilby [282]  | Vulnerable                | Species or species habitat known to occur within area  | In feature area |

| Scientific Name  | Threatened Category                                  | Presence Text  | Buffer Status        |
|--|--|--|----------------------|
| Rhinonicteris aurantia (Pilbara form) Pilbara Leaf-nosed Bat [82790]                     | Vulnerable   | Species or species habitat known to occur within area        | In feature area      |
| PLANT  |  |  |                      |
| Quoya zonalis listed as Pityrodia sp. Mar  | <u>ble Bar (G.Woodman &amp; D</u>                    | .Coultas GWDC Opp 4  | )                    |
| Pilbara Foxglove [91588]   | Endangered (listed as<br>Pityrodia sp. Marble<br>Bar | Species or species habitat known to occur within area        | In feature area      |
| REPTILE  |  |  |                      |
| Liasis olivaceus barroni Olive Python (Pilbara subspecies) [66699]                       | Vulnerable   | Species or species habitat likely to occur within area       | In feature area      |
| <u>Liopholis kintorei</u><br>Great Desert Skink, Tjakura, Warrarna,<br>Mulyamiji [83160] | Vulnerable   | Species or species habitat may occur within area             | In feature area      |
| Listed Migratory Species   |  | [ Re   | source Information 1 |
| Scientific Name  | Threatened Category                                  | Presence Text  | Buffer Status        |
| Migratory Marine Birds   | i i i i i i i i i i i i i i i i i i i                |  |                      |
| Apus pacificus Fork-tailed Swift [678]   |  | Species or species<br>habitat likely to occur<br>within area | In feature area      |
| Migratory Terrestrial Species  |  |  |                      |
| Hirundo rustica Barn Swallow [662]   |  | Species or species habitat may occur within area             | In feature area      |
| Motacilla cinerea  |  |  |                      |
| Grey Wagtail [642]   |  | Species or species habitat may occur within area             | In feature area      |
| Motacilla flava<br>Yellow Wagtail [644]  |  | Species or species habitat may occur within area             | In feature area      |
| Migratory Wetlands Species   |  |  |                      |
| Actitis hypoleucos Common Sandpiper [59309]  |  | Species or species habitat may occur within area             | In feature area      |
| Calidris acuminata Sharp-tailed Sandpiper [874]  |  | Species or species habitat may occur within area             | In feature area      |

| Scientific Name                          | Threatened Category   | Presence Text                                    | Buffer Status   |
|--|-----------------------|--|-----------------|
| Calidris ferruginea                      |                       |  |                 |
| Curlew Sandpiper [856]                   | Critically Endangered | Species or species habitat may occur within area | In feature area |
| <u>Calidris melanotos</u>                |                       |  |                 |
| Pectoral Sandpiper [858]                 |                       | Species or species habitat may occur within area | In feature area |
| Charadrius veredus                       |                       |  |                 |
| Oriental Plover, Oriental Dotterel [882] |                       | Species or species habitat may occur within area | In feature area |
| Glareola maldivarum                      |                       |  |                 |
| Oriental Pratincole [840]                |                       | Species or species habitat may occur within area | In feature area |

# Other Matters Protected by the EPBC Act

| Listed Marine Species                       |                       | [Re:   | source Information |
|---|-----------------------|--|--------------------|
| Scientific Name                             | Threatened Category   | Presence Text  | Buffer Status      |
| Bird  |                       |  |                    |
| Actitis hypoleucos Common Sandpiper [59309] |                       | Species or species habitat may occur within area                           | In feature area    |
| Apus pacificus                              |                       |  |                    |
| Fork-tailed Swift [678]                     |                       | Species or species habitat likely to occur within area overfly marine area | In feature area    |
| Bubulcus ibis as Ardea ibis                 |                       |  |                    |
| Cattle Egret [66521]                        |                       | Species or species habitat may occur within area overfly marine area       | In feature area    |
| Calidris acuminata                          |                       |  |                    |
| Sharp-tailed Sandpiper [874]                |                       | Species or species habitat may occur within area                           | In feature area    |
| Calidris ferruginea                         |                       |  |                    |
| Curlew Sandpiper [856]                      | Critically Endangered | Species or species habitat may occur within area overfly marine area       | In feature area    |

| Scientific Name  | Threatened Category | Presence Text   | Buffer Status   |
|--|---------------------|---|-----------------|
| Calidris melanotos Pectoral Sandpiper [858]                          |                     | Species or species habitat may occur within area overfly marine area      | In feature area |
| Chalcites osculans as Chrysococcyx osc<br>Black-eared Cuckoo [83425] | <u>culans</u>       | Species or species habitat known to occur within area overfly marine area | In feature area |
| Charadrius veredus Oriental Plover, Oriental Dotterel [882]          |                     | Species or species habitat may occur within area overfly marine area      | In feature area |
| Glareola maldivarum Oriental Pratincole [840]                        |                     | Species or species habitat may occur within area overfly marine area      | In feature area |
| Haliaeetus leucogaster White-bellied Sea-Eagle [943]                 |                     | Species or species habitat may occur within area                          | In feature area |
| Hirundo rustica Barn Swallow [662]                                   |                     | Species or species habitat may occur within area overfly marine area      | In feature area |
| Merops ornatus Rainbow Bee-eater [670]                               |                     | Species or species habitat may occur within area overfly marine area      | In feature area |
| Motacilla cinerea Grey Wagtail [642]                                 |                     | Species or species habitat may occur within area overfly marine area      | In feature area |
| Motacilla flava<br>Yellow Wagtail [644]                              |                     | Species or species habitat may occur within area overfly marine area      | In feature area |

| Scientific Name                           | Threatened Category | Presence Text  | Buffer Status   |
|---|---------------------|--|-----------------|
| Rostratula australis as Rostratula bengha |                     |  |                 |
| Australian Painted Snipe [77037]          | Endangered          | Species or species habitat may occur within area overfly marine area | In feature area |

## Extra Information

| EPBC Act Referrals   |           |                          | [ Resour          | <u>rce Information ]</u> |
|--|-----------|--------------------------|-------------------|--------------------------|
| Title of referral  | Reference | Referral Outcome         | Assessment Status | Buffer Status            |
| Controlled action  |           |                          |                   |                          |
| Abydos Direct Shipping Ore (DSO) Project, Stage 2  | 2013/6985 | Controlled Action        | Post-Approval     | In buffer area only      |
| Abydos Direct Shipping Ore Project   | 2012/6345 | Controlled Action        | Post-Approval     | In buffer area only      |
| North Star Hematite Project  | 2012/6530 | Controlled Action        | Post-Approval     | In feature area          |
| North Star Magnetite Project   | 2012/6689 | Controlled Action        | Post-Approval     | In feature area          |
| Not controlled action  |           |                          |                   |                          |
| Improving rabbit biocontrol: releasing another strain of RHDV, sthrn two thirds of Australia | 2015/7522 | Not Controlled<br>Action | Completed         | In feature area          |

## Caveat

## 1 PURPOSE

This report is designed to assist in identifying the location of matters of national environmental significance (MNES) and other matters protected by the Environment Protection and Biodiversity Conservation Act 1999 (Cth) (EPBC Act) which may be relevant in determining obligations and requirements under the EPBC Act.

The report contains the mapped locations of:

- World and National Heritage properties;
- Wetlands of International and National Importance;
- Commonwealth and State/Territory reserves;
- distribution of listed threatened, migratory and marine species;
- listed threatened ecological communities; and
- other information that may be useful as an indicator of potential habitat value.

## 2 DISCLAIMER

This report is not intended to be exhaustive and should only be relied upon as a general guide as mapped data is not available for all species or ecological communities listed under the EPBC Act (see below). Persons seeking to use the information contained in this report to inform the referral of a proposed action under the EPBC Act should consider the limitations noted below and whether additional information is required to determine the existence and location of MNES and other protected matters.

Where data are available to inform the mapping of protected species, the presence type (e.g. known, likely or may occur) that can be determined from the data is indicated in general terms. It is the responsibility of any person using or relying on the information in this report to ensure that it is suitable for the circumstances of any proposed use. The Commonwealth cannot accept responsibility for the consequences of any use of the report or any part thereof. To the maximum extent allowed under governing law, the Commonwealth will not be liable for any loss or damage that may be occasioned directly or indirectly through the use of, or reliance

## 3 DATA SOURCES

Threatened ecological communities

For threatened ecological communities where the distribution is well known, maps are generated based on information contained in recovery plans, State vegetation maps and remote sensing imagery and other sources. Where threatened ecological community distributions are less well known, existing vegetation maps and point location data are used to produce indicative distribution maps.

Threatened, migratory and marine species

Threatened, migratory and marine species distributions have been discerned through a variety of methods. Where distributions are well known and if time permits, distributions are inferred from either thematic spatial data (i.e. vegetation, soils, geology, elevation, aspect, terrain, etc.) together with point locations and described habitat; or modelled (MAXENT or BIOCLIM habitat modelling) using

Where little information is available for a species or large number of maps are required in a short time-frame, maps are derived either from 0.04 or 0.02 decimal degree cells; by an automated process using polygon capture techniques (static two kilometre grid cells, alpha-hull and convex hull); or captured manually or by using topographic features (national park boundaries, islands, etc.).

In the early stages of the distribution mapping process (1999-early 2000s) distributions were defined by degree blocks, 100K or 250K map sheets to rapidly create distribution maps. More detailed distribution mapping methods are used to update these distributions

## 4 LIMITATIONS

The following species and ecological communities have not been mapped and do not appear in this report:

- threatened species listed as extinct or considered vagrants;
- some recently listed species and ecological communities;
- some listed migratory and listed marine species, which are not listed as threatened species; and
- migratory species that are very widespread, vagrant, or only occur in Australia in small numbers.

The following groups have been mapped, but may not cover the complete distribution of the species:

- listed migratory and/or listed marine seabirds, which are not listed as threatened, have only been mapped for recorded
- seals which have only been mapped for breeding sites near the Australian continent

The breeding sites may be important for the protection of the Commonwealth Marine environment.

Refer to the metadata for the feature group (using the Resource Information link) for the currency of the information.

# Acknowledgements

This database has been compiled from a range of data sources. The department acknowledges the following custodians who have contributed valuable data and advice:

- -Office of Environment and Heritage, New South Wales
- -Department of Environment and Primary Industries, Victoria
- -Department of Primary Industries, Parks, Water and Environment, Tasmania
- -Department of Environment, Water and Natural Resources, South Australia
- -Department of Land and Resource Management, Northern Territory
- -Department of Environmental and Heritage Protection, Queensland
- -Department of Parks and Wildlife, Western Australia
- -Environment and Planning Directorate, ACT
- -Birdlife Australia
- -Australian Bird and Bat Banding Scheme
- -Australian National Wildlife Collection
- -Natural history museums of Australia
- -Museum Victoria
- -Australian Museum
- -South Australian Museum
- -Queensland Museum
- -Online Zoological Collections of Australian Museums
- -Queensland Herbarium
- -National Herbarium of NSW
- -Royal Botanic Gardens and National Herbarium of Victoria
- -Tasmanian Herbarium
- -State Herbarium of South Australia
- -Northern Territory Herbarium
- -Western Australian Herbarium
- -Australian National Herbarium, Canberra
- -University of New England
- -Ocean Biogeographic Information System
- -Australian Government, Department of Defence
- Forestry Corporation, NSW
- -Geoscience Australia
- -CSIRO
- -Australian Tropical Herbarium, Cairns
- -eBird Australia
- -Australian Government Australian Antarctic Data Centre
- -Museum and Art Gallery of the Northern Territory
- -Australian Government National Environmental Science Program
- -Australian Institute of Marine Science
- -Reef Life Survey Australia
- -American Museum of Natural History
- -Queen Victoria Museum and Art Gallery, Inveresk, Tasmania
- -Tasmanian Museum and Art Gallery, Hobart, Tasmania
- -Other groups and individuals

The Department is extremely grateful to the many organisations and individuals who provided expert advice and information on numerous draft distributions.

# Please feel free to provide feedback via the **Contact us** page.

## © Commonwealth of Australia

Department of Climate Change, Energy, the Environment and Water

GPO Box 3090

Canberra ACT 2601 Australia

+61 2 6274 1111