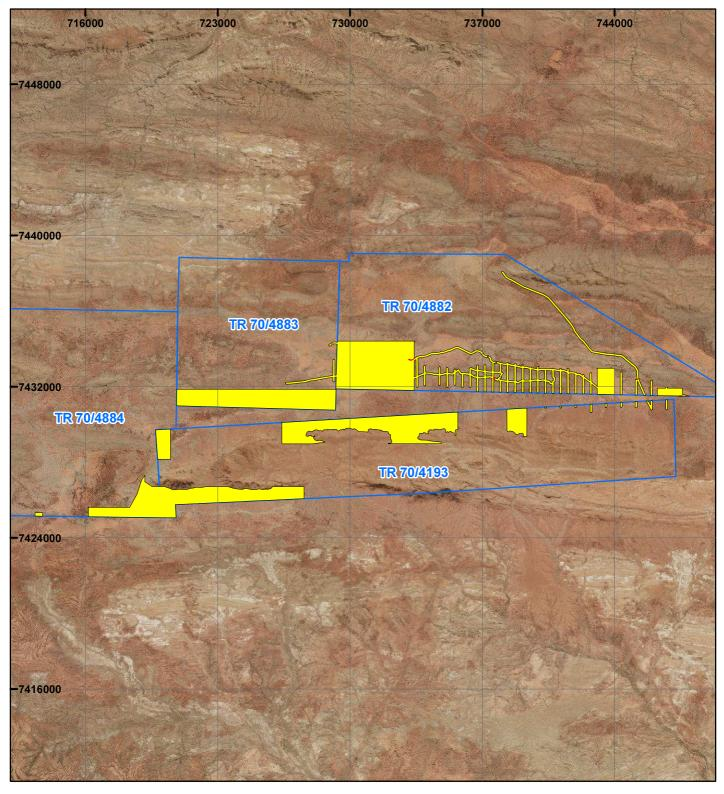
PLAN 2283/5A

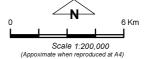


LEGEND

Mining Tenements

- Clearing Instruments
 Areas Approved to Clear
- Areas Subject to Conditions

Orthophotography sourced from Landgate



Geocentric Datum Australia 1994 Note: the data in this map have not been projected. This may result in geometric distortion or measurement inaccuracies.

photing

DANIELLE RISBEY Date 21/12/2017 Officer with delegated authority under Section 20 of the Environmental Protection Act 1986



PLAN 2283/5B

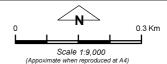
	732700	733000	733300	733	753900
-7434100					
-7433800					
				TR70 /4	882
-7433500					
-7433200					
-7432900					
-7432600					

LEGEND

Mining Tenements

- Clearing Instruments
 Areas Approved to Clear
- Areas Subject to Conditions

Orthophotography sourced from Landgate



Geocentric Datum Australia 1994 Note: the data in this map have not been projected. This may result in geometric distortion or measuremeht inaccuracies.

DANIELLE RISBEY Date

DANIELLE RISBEY Date 21/12/2017 Officer with delegated authority under Section 20 of the Environmental Protection Act 1986



PLAN 2283/5C



LEGEND

Mining Tenements

- Clearing Instruments
 Areas Approved to Clear
- Areas Subject to Conditions

Orthophotography sourced from Landgate

0 0.3 Km Scale 1:9,000 (Appoximate when reproduced at A4)

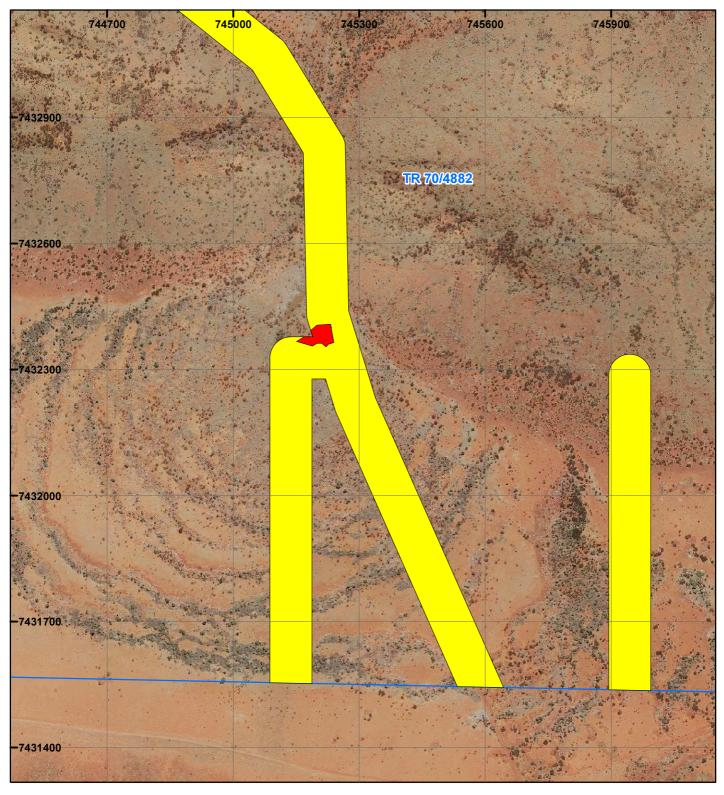
Geocentric Datum Australia 1994 Note: the data in this map have not been projected. This may result in geometric distortion or measurement inaccuracies.

Opidin

DANIELLE RISBEY Date 21/12/2017 Officer with delegated authority under Section 20 of the Environmental Protection Act 1986



PLAN 2283/5D




LEGEND

Mining Tenements

- Clearing Instruments
 Areas Approved to Clear
- Areas Subject to Conditions

Orthophotography sourced from Landgate



DANIELLE RISBEY Date 21/12/2017

Officer with delegated authority under Section 20 of the Environmental Protection Act 1986

