
PLAN 4355/1 A



LEGEND

Mining Tenements Clearing Instruments Areas Approved to Clear Agnes 1.3m Orthomosaic -Landgate 2005

 \leq_{N} 150 m Scale 1:5000

Geocentric Datum Australia 1994 Note: the data in this map have not been projected. This may result in geometric distortion or measurement inaccuracies.

(Approximate when repro

PHIL GOREY


Officer with delegated authority under Section 20 of the Environmental Protection Act 1986

Information derived from this map should be confirmed with the data custodian acknowleged by the agency acronym in the legend.



* Project Data. This data has not been quality assured. Please contact map author for details.

PLAN 4355/1 B



Scale 1:5000 (Approximate when reproduced at A4)

Geocentric Datum Australia 1994 Note: the data in this map have not been projected. This may result in geometric distortion or measurement inaccuracies.

... Dat PHIL GOREY

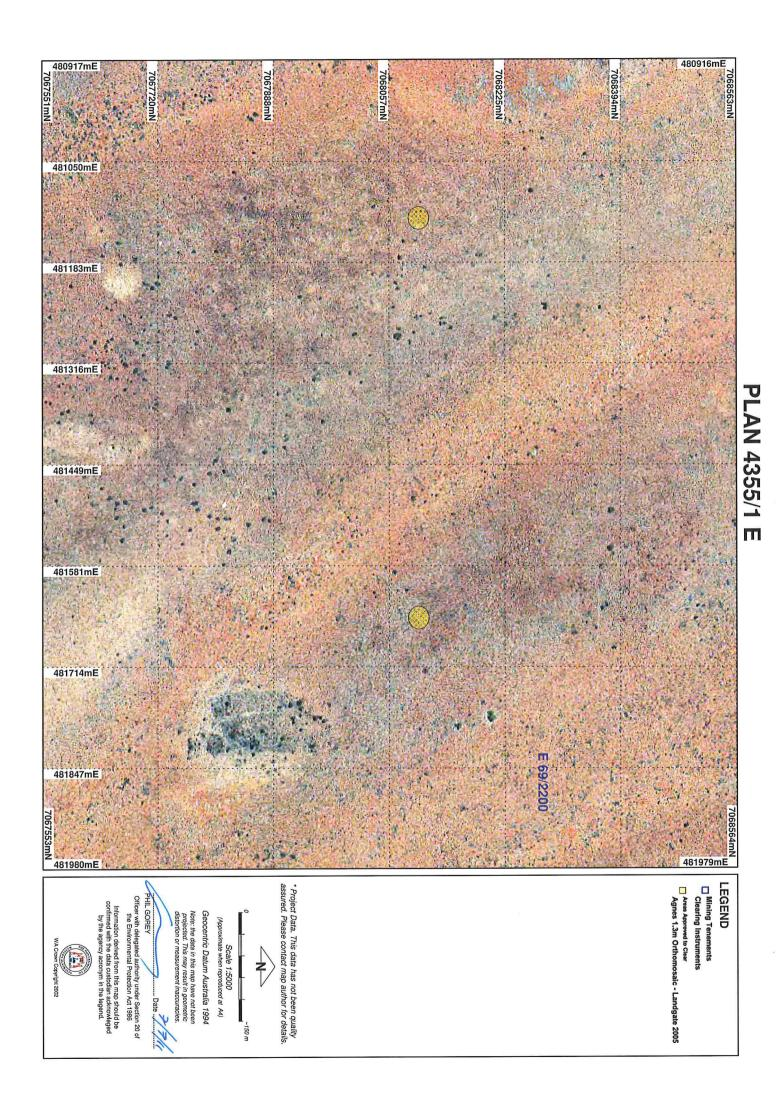
Officer with delegated authority under Section 20 of the Environmental Protection Act 1986


Information derived from this map should be confirmed with the data custodian acknowleged by the agency acronym in the legend.



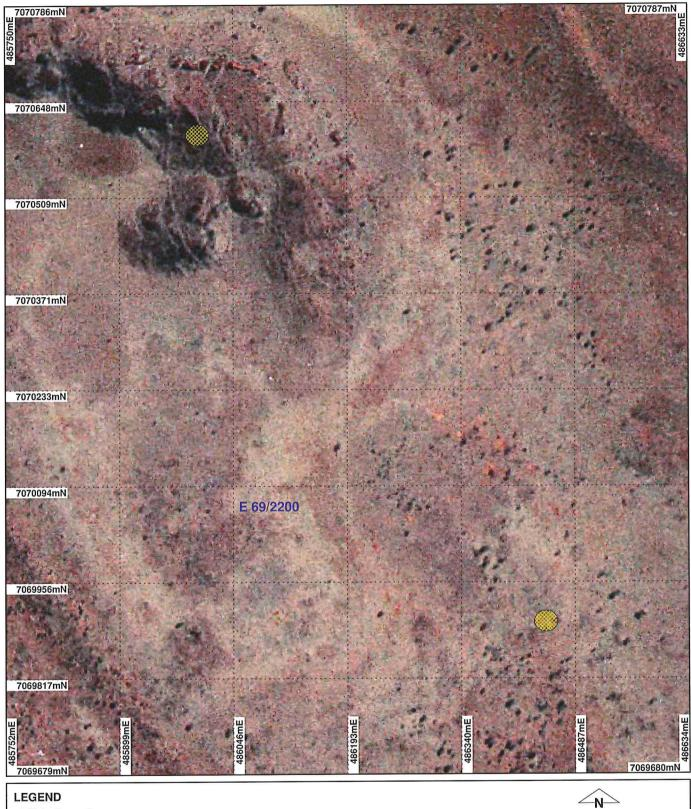
* Project Data. This data has not been quality assured. Please contact map author for details.

Areas Approved to Clear Agnes 1.3m Orthomosaic -Landgate 2005





PLAN 4355/1 C



Mining Tenements Clearing Instruments Areas Approved to Clear

BellRock 1.25m Orthomosaic -Landgate 2002

 $\leq N$ 150 m

Scale 1:5000 (Approxit Geocentric Datum Australia 1994 Note; the data in this map have not been projected. This may result in geometric distortion or measurement inaccuracies.

PHIL GOREY

Officer with delegated authority under Section 20 of the Environmental Protection Act 1986

Information derived from this map should be confirmed with the data custodian acknowleged by the agency acronym in the legend.



* Project Data. This data has not been quality assured. Please contact map author for details.