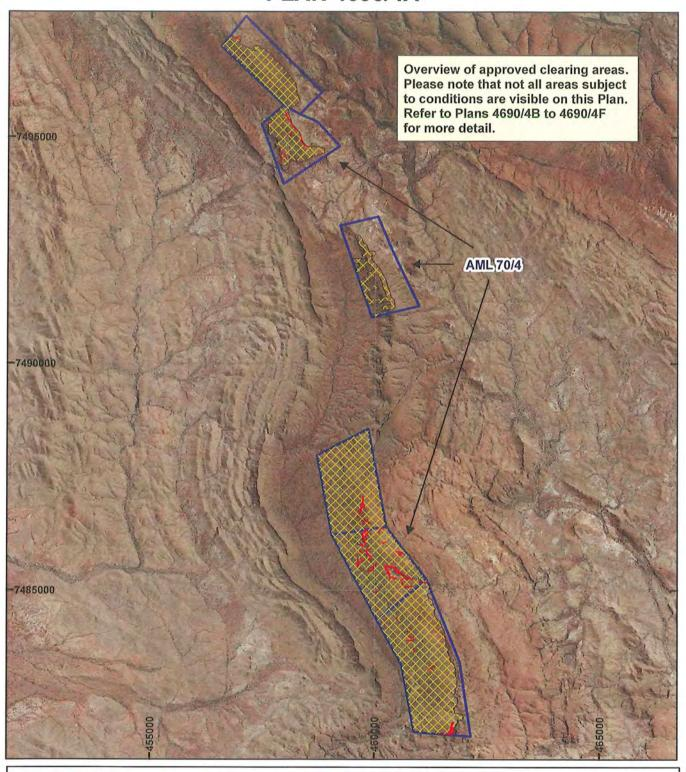

### **PLAN 4690/4A**



#### LEGEND

- Mining TenementsClearing Instruments
- ☐ Areas Approved to Clear
- Areas Subject to Conditions Seamless Mosaic



Geocentric Datum Australia 1994

Note: the data in this map have not been projected. This may result in geometric distortion or measurement inaccuracies.

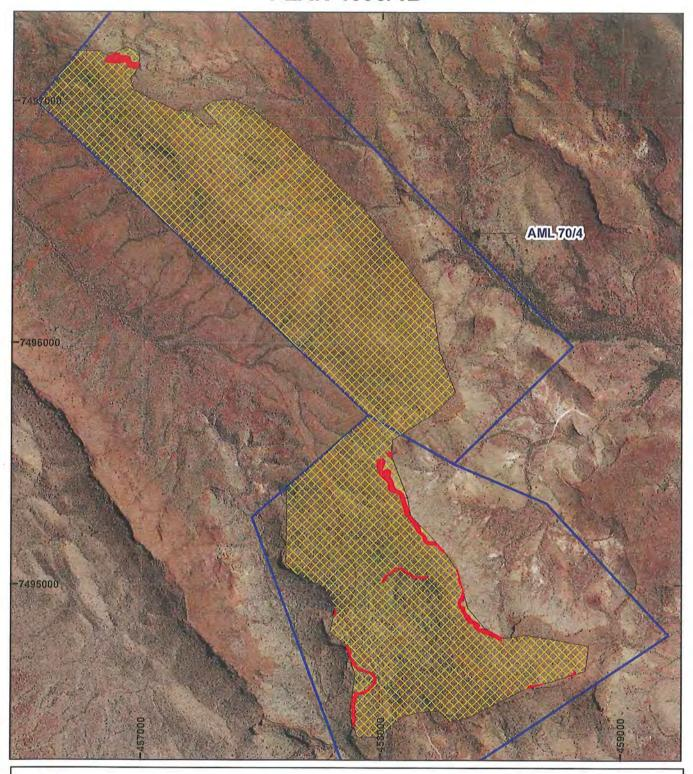


Officer with delegated authority under Section 20 of the Environmental Protection Act 1986

Date 16 6




# PLAN 4690/4B



### LEGEND

- Mining Tenements **Clearing Instruments**
- ☐ Areas Approved to Clear
- Areas Subject to Conditions

Seamless Mosaic



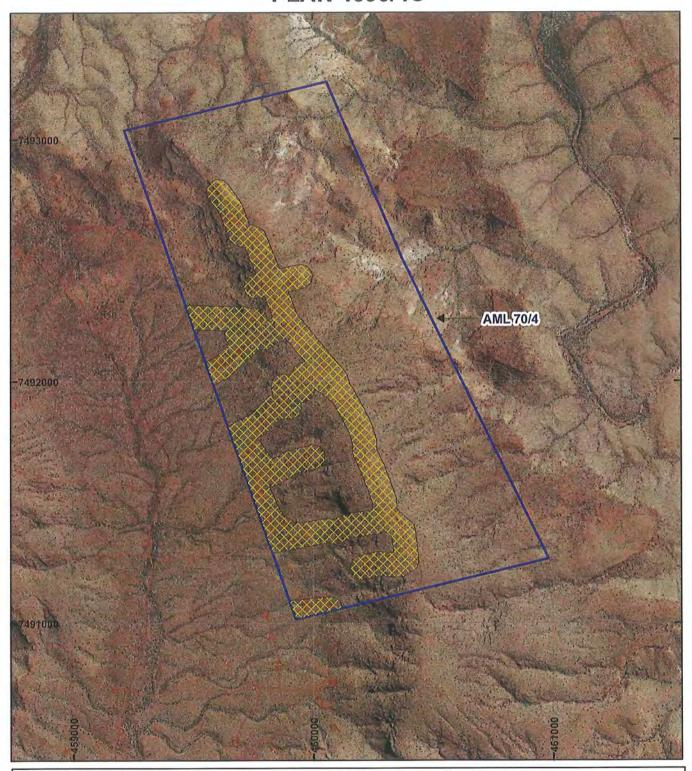
Note: the data in this map have not been projected. This may result in geometric distortion or measurement inaccuracies.



Officer with delegated authority under Section 20 of the Environmental Protection Act 1986

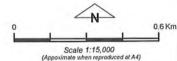


### **PLAN 4690/4C**



### LEGEND

- Mining Tenements **Clearing Instruments**
- ☐ Areas Approved to Clear Seamless Mosaic



Geocentric Datum Australia 1994

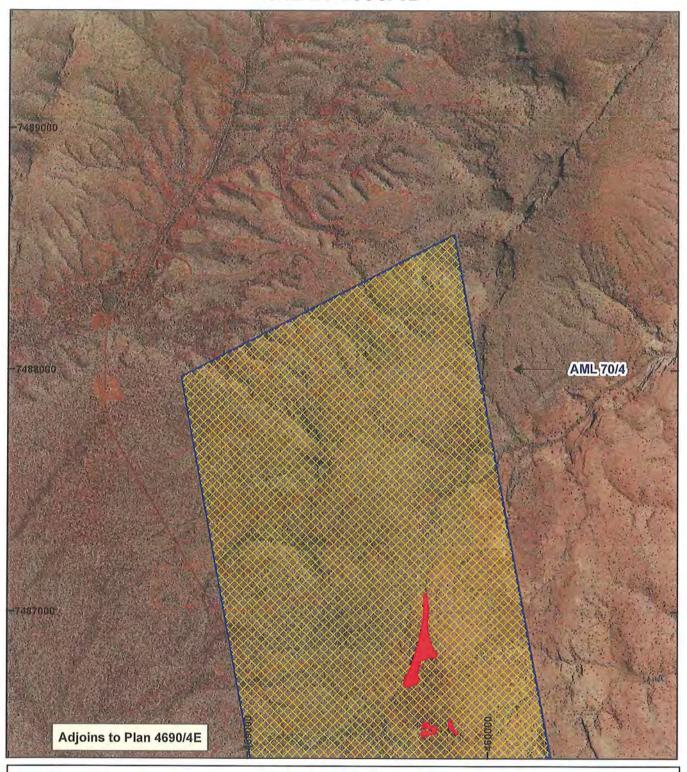
Note: the data in this map have not been projected. This may result in geometric distortion or measurement inaccuracies.

MARNIE LEYBOURNE

Officer with delegated authority under Section 20 of the Environmental Protection Act 1986




# **PLAN 4690/4D**



#### LEGEND

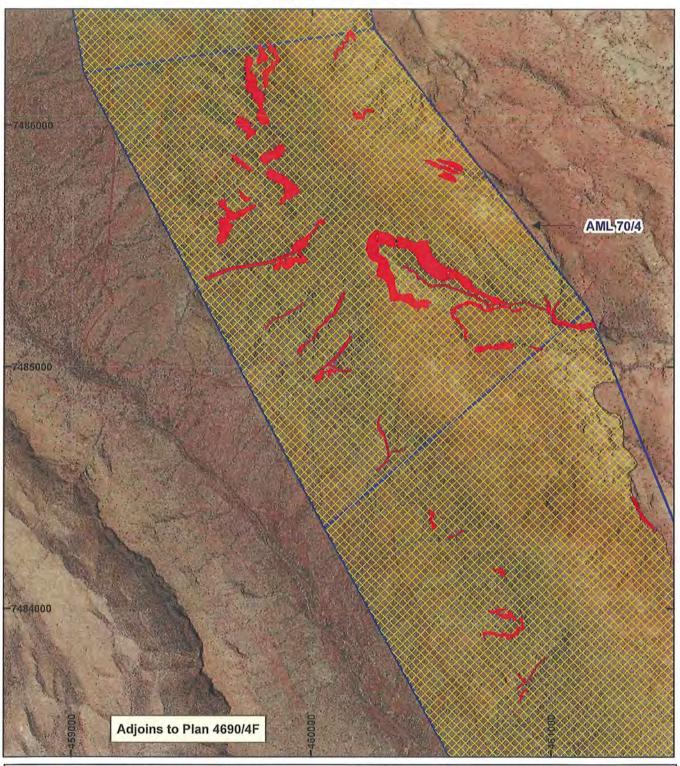
- Mining Tenements **Clearing Instruments**
- ☐ Areas Approved to Clear
- Areas Subject to Conditions

Seamless Mosaic



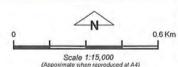


# **PLAN 4690/4E**



### LEGEND

- Mining TenementsClearing Instruments
- ☐ Areas Approved to Clear
- ■Areas Approved to Clear Seamless Mosaic



Geocentric Datum Australia 1994

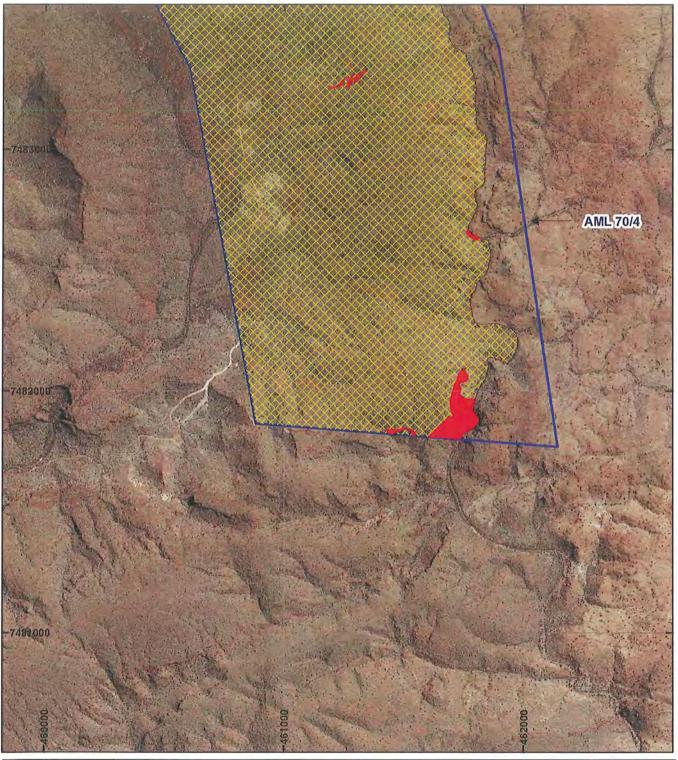
Note: the data in this map have not been projected. This may result in geometric distortion or measurement inaccuracies.

MARNIE LEYBOURNE

Officer with delegated authority under Section 20 of the Environmental Protection Act 1986

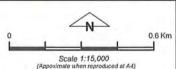


# PLAN 4690/4F



### LEGEND

- Mining TenementsClearing Instruments
- ☐ Areas Approved to Clear
- Areas Subject to Conditions Seamless Mosaic



(Appoximate when reproduced at A4)

Geocentric Datum Australia 1994

Note: the data in this map have not been projected. This may result in geometric distortion or measurement inaccuracles.



Officer with delegated authority under Section 20 of the Environmental Protection Act 1986

