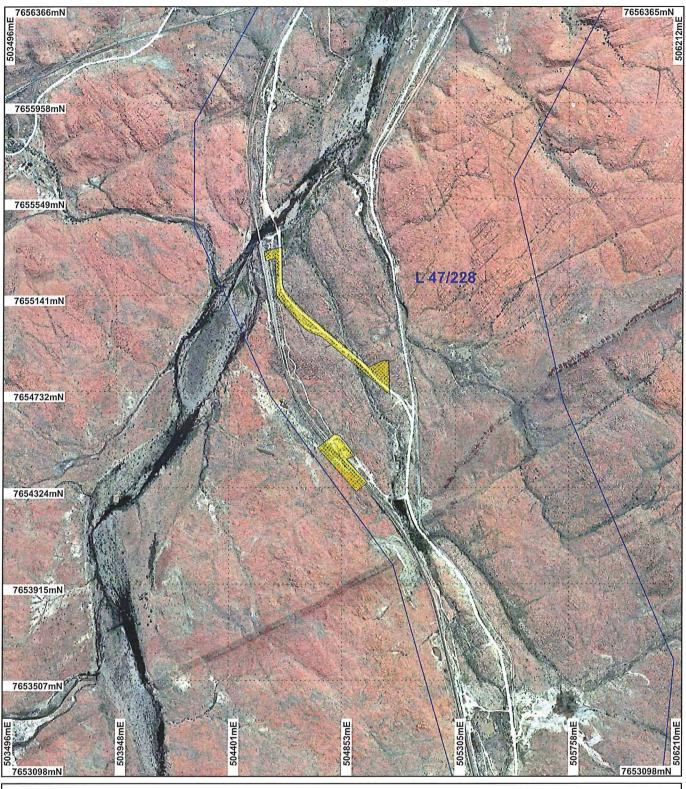


PLAN 5117/3A



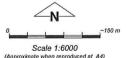


PLAN 5117/3B





LEGEND



Geocentric Datum Australia 1994

Note: the data in this map have not been projected. This may result in geometric distortion or measurement inaccuracies.



STEVE TANTALA

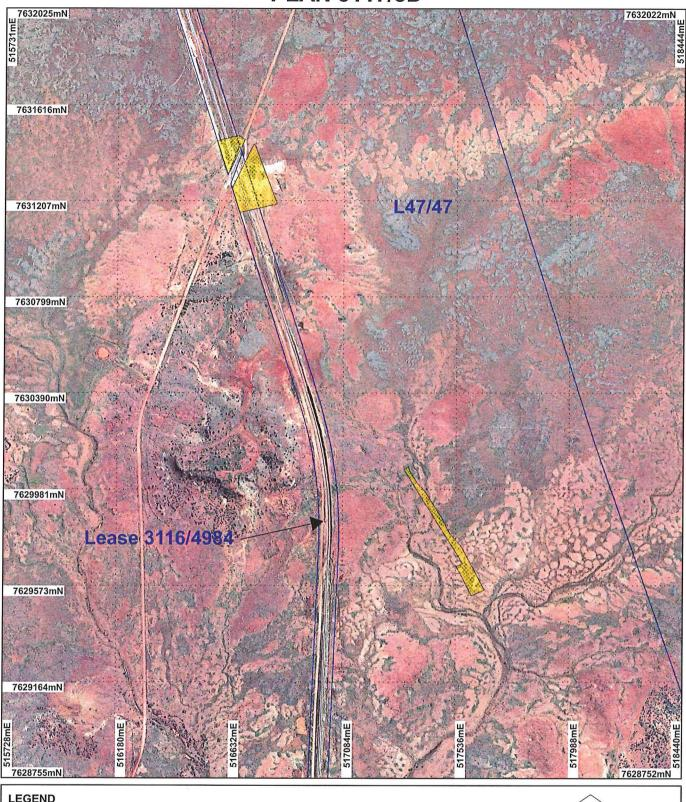
Officer with delegated authority under Section 20 of the Environmental Protection Act 1986


Information derived from this map should be confirmed with the data custodian acknowleged by the agency acronym in the legend.



* Project Data is denoted by asterisk. This data has not been quality assured. Please contact map author for details.

PLAN 5117/3D





PLAN 5117/3E

