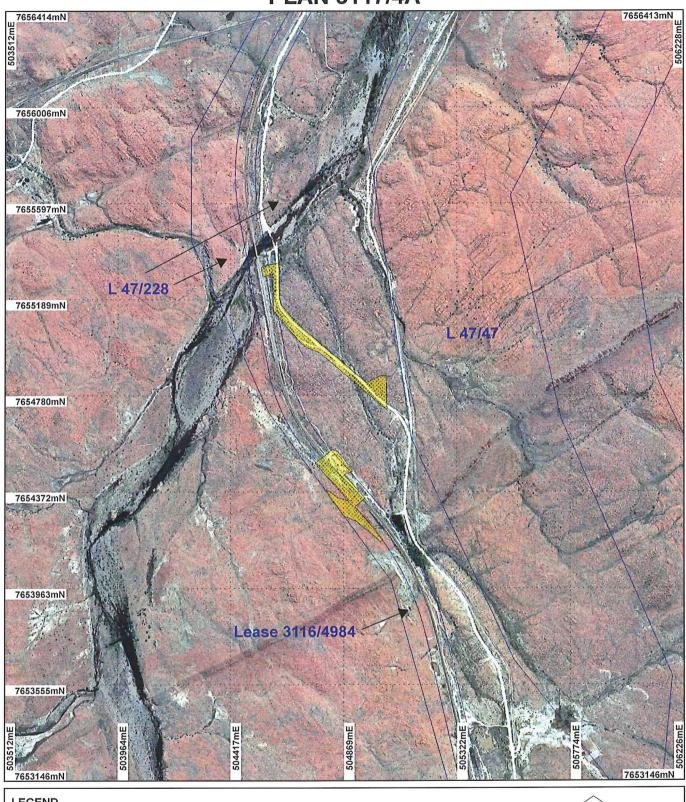

PLAN 5117/4A




LEGEND Cadastre for labelling Mining Tenements Clearing Instruments Areas Approved to Clear Areas Approved to Clear Cooya Pooya 1.4m Orthomosaic - Landgate 1998 Scale 1:15000 (Approximate when reproduced at A4) Geocentric Datum Australia 1994 Note: the data in this map have not been projected. This may result in geometric distortion or measurement inaccuracies. Date STEVE TANTALA Officer with delegated authority under Section 20 of the Environmental Protection Act 1986 Information derived from this map should be confirmed with the data custodian acknowleged by the agency corrym in the legend.

PLAN 5117/4B



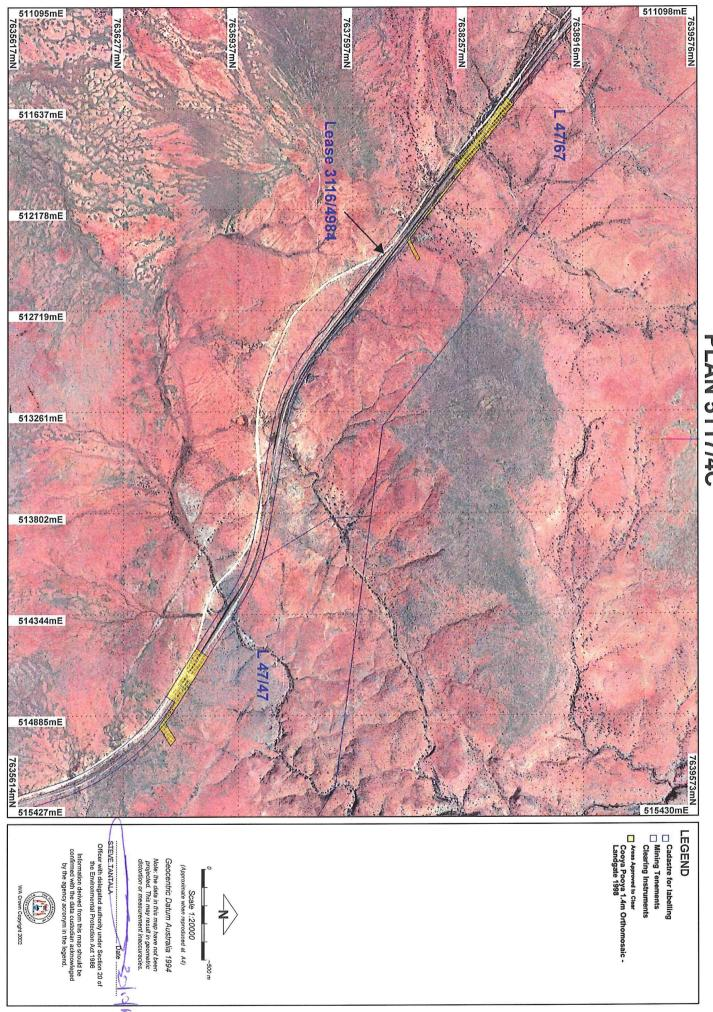


Cooya Pooya 1.4m Orthomosaic - Landgate 1998

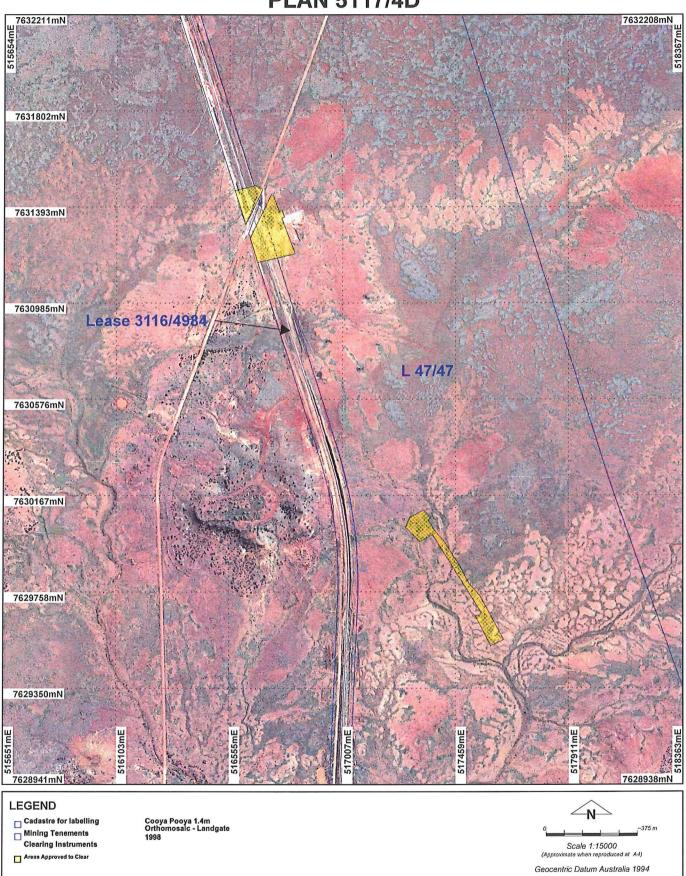


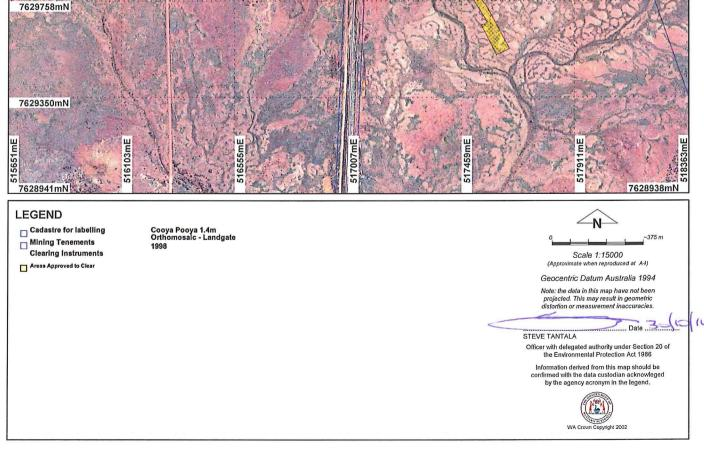
Information derived from this map should be confirmed with the data custodian acknowleged by the agency acronym in the legend.





PLAN 5117/4D





PLAN 5117/4E



