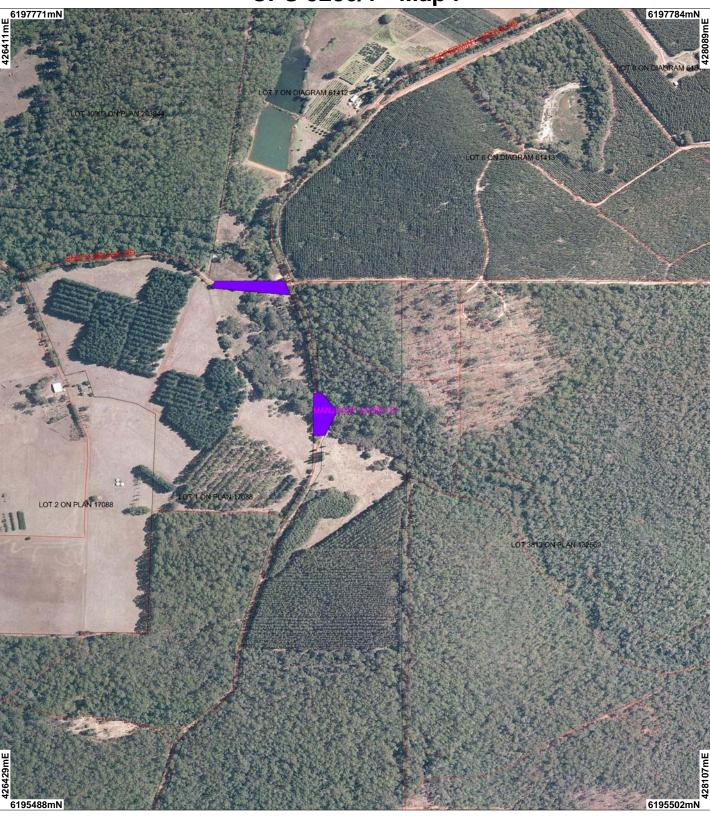

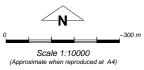
CPS 5280/1 - Map i







Geocentric Datum Australia 1994

Note: the data in this map have not been projected. This may result in geometric distortion or measurement inaccuracies.

Officer with delegated authority under Section 20 of the Environmental Protection Act 1986 Information derived from this map should be confirmed with the data custodian acknowleged by the agency acronym in the legend.

