
PLAN 5839/1A






Mining Tenements Clearing Instruments

Areas Approved to Clear Mount Lionel 50cm Orthomosaic - Landgate 2004

Rocklea 50cm Orthomosaic - Landgate 2004



Geocentric Datum Australia 1994

Note: the data in this map have not been projected. This may result in geometric distortion or measurement inaccuracies.




STEVE TANTALA

Officer with delegated authority under Section 20 of the Environmental Protection Act 1986

Information derived from this map should be confirmed with the data custodian acknowleged by the agency acronym in the legend.



PLAN 5839/1B





Mining Tenements Clearing Instruments

Areas Approved to Clear Mount Lionel 50cm Orthomosaic - Landgate 2004 Rocklea 50cm Orthomosaic -Landgate 2004



Scale 1:26000 imate when reproduced at A4)

Geocentric Datum Australia 1994

Note: the data in this map have not been projected. This may result in geometric distortion or measurement inaccuracies.



STEVE TANTALA

Officer with delegated authority under Section 20 of the Environmental Protection Act 1986

Information derived from this map should be confirmed with the data custodian acknowleged by the agency acronym in the legend.

