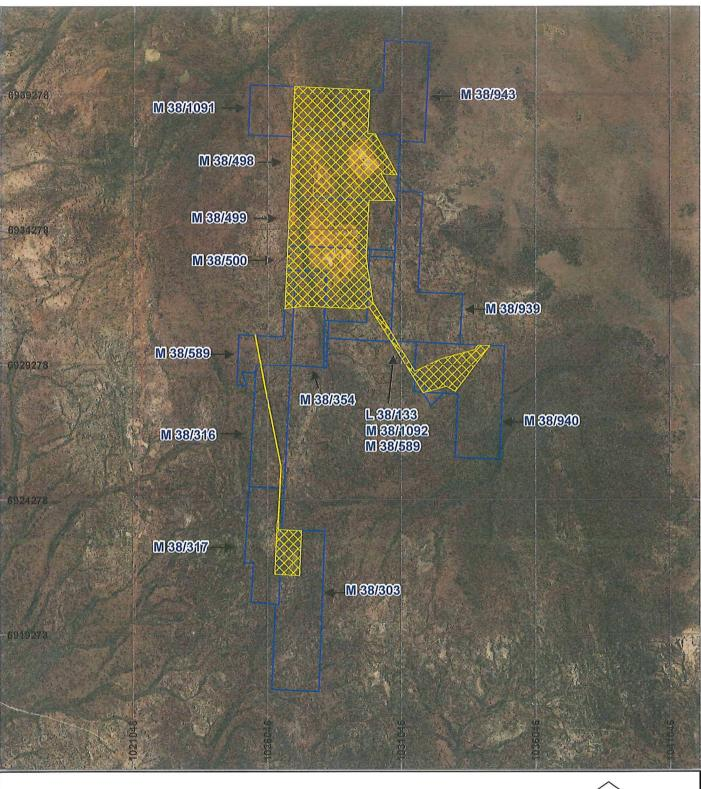
## **PLAN 6657/2A**





## PLAN 6657/2B



#### **LEGEND**

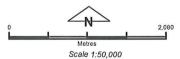
Mining Tenements

Clearing Instruments

☐ Areas Approved to Clear

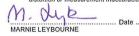
Duketon 3342 Apr 2011 Mosaic

Cosmo Newbery 3442 Apr 2011 Mosaic



Geocentric Datum Australia 1994

Note: the data in this map have not been projected. This may result in geometric distortion or measurement inaccuracies.

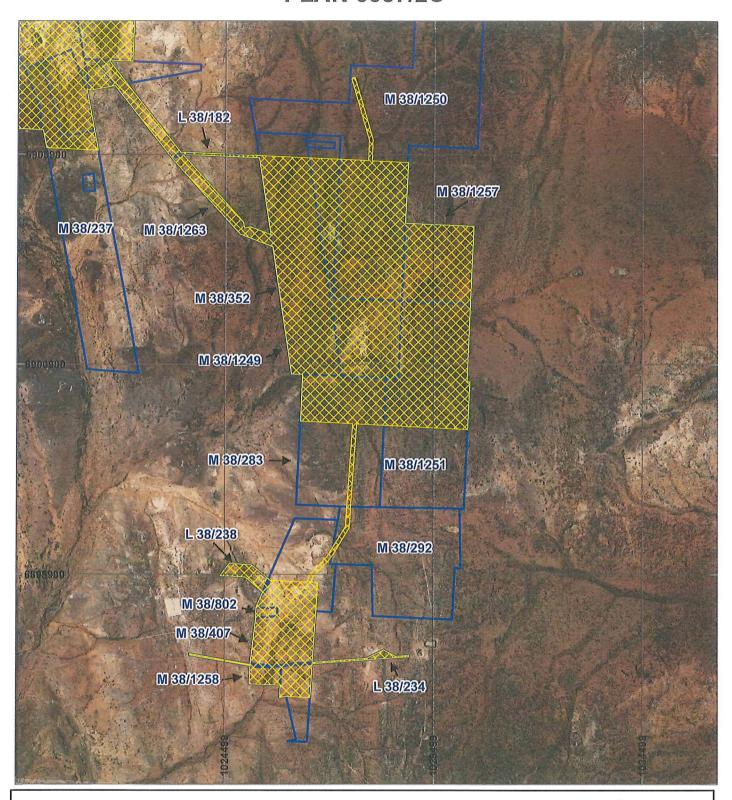



Officer with delegated authority under Section 20 of the Environmental Protection Act 1986

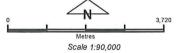
Information derived from this map should be confirmed with the data custodian acknowleged by the agency acronym in the legend.



## PLAN 6657/2C







Geocentric Datum Australia 1994

Note: the data in this map have not been projected. This may result in geometric distortion or measurement inaccuracies.



Officer with delegated authority under Section 20 of the Environmental Protection Act 1986

Information derived from this map should be confirmed with the data custodian acknowleged by the agency acronym in the legend.



# **PLAN 6657/2D**



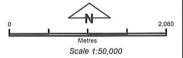
#### LEGEND

Mining Tenements

Clearing Instruments

☐ Areas Approved to Clear

Duketon 3342 Apr 2011 Mosaic Cosmo Newbery 3442 Apr 2011 Mosaic



Geocentric Datum Australia 1994

Note: the data in this map have not been projected. This may result in geometric distortion or measurement inaccuracies.

M. Vegh

MARNIE LEYBOURNE

Officer with delegated authority under Section 20 of the Environmental Protection Act 1986

Information derived from this map should be confirmed with the data custodian acknowleged by the agency acronym in the legend.

