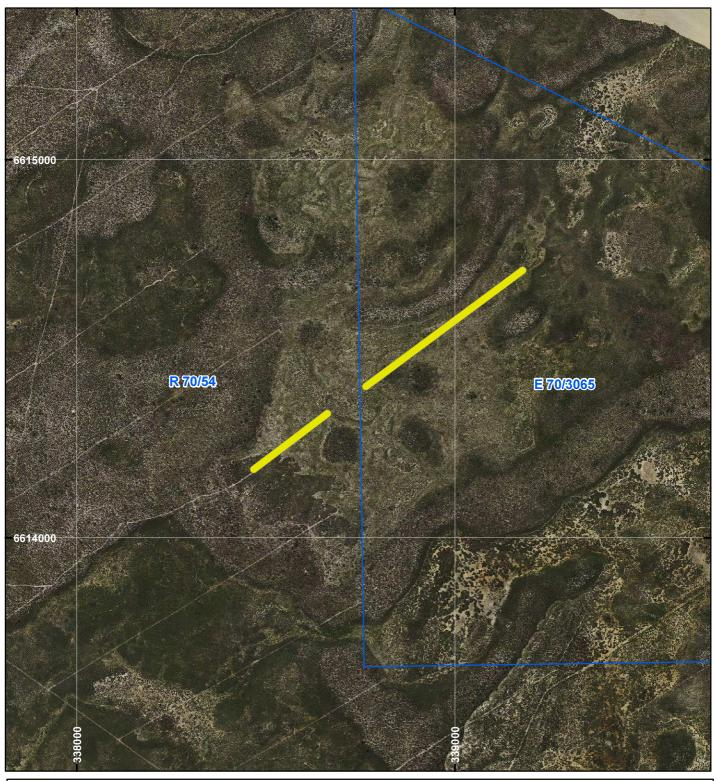
PLAN 6902/2A



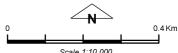
LEGEND

■ Mining Tenements

Clearing Instruments

☐ Areas Approved to Clear

Orthophotography sourced from Landgate



Scale 1:10,000 (Appoximate when reproduced at A4)

Geocentric Datum Australia 1994

Note: the data in this map have not been projected. This may result in geometric distortion or measurement inaccuracies.



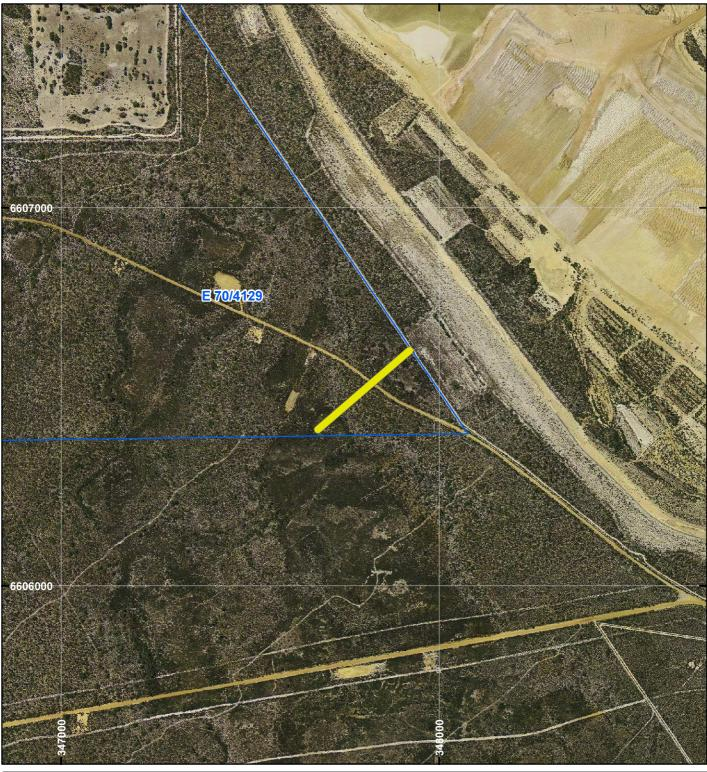
MARNIE LEYBOURNE Date 5/1/2017

Officer with delegated authority under Section 20 of the Environmental Protection Act 1986

Information derived from this map should be confirmed with the data custodian acknowleged by the agency acronym in the legend.



PLAN 6902/2B






■ Mining Tenements

Clearing Instruments

☐ Areas Approved to Clear

Orthophotography sourced from Landgate



Note: the data in this map have not been projected. This may result in geometric distortion or measurement inaccuracies.



MARNIE LEYBOURNE Date 5/1/2017

Officer with delegated authority under Section 20 of the Environmental Protection Act 1986

Information derived from this map should be confirmed with the data custodian acknowleged by the agency acronym in the legend.



PLAN 6902/2C



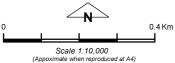
LEGEND

■ Mining Tenements

Clearing Instruments

☐ Areas Approved to Clear

Orthophotography sourced from Landgate



Geocentric Datum Australia 1994

Note: the data in this map have not been projected. This may result in geometric distortion or measurement inaccuracies.

Maine desso

MARNIE LEYBOURNE Date 5/1/2017

Officer with delegated authority under Section 20 of the Environmental Protection Act 1986

Information derived from this map should be confirmed with the data custodian acknowleged by the agency acronym in the legend.

