PLAN 7513/1A



LEGEND

Pipeline Licence

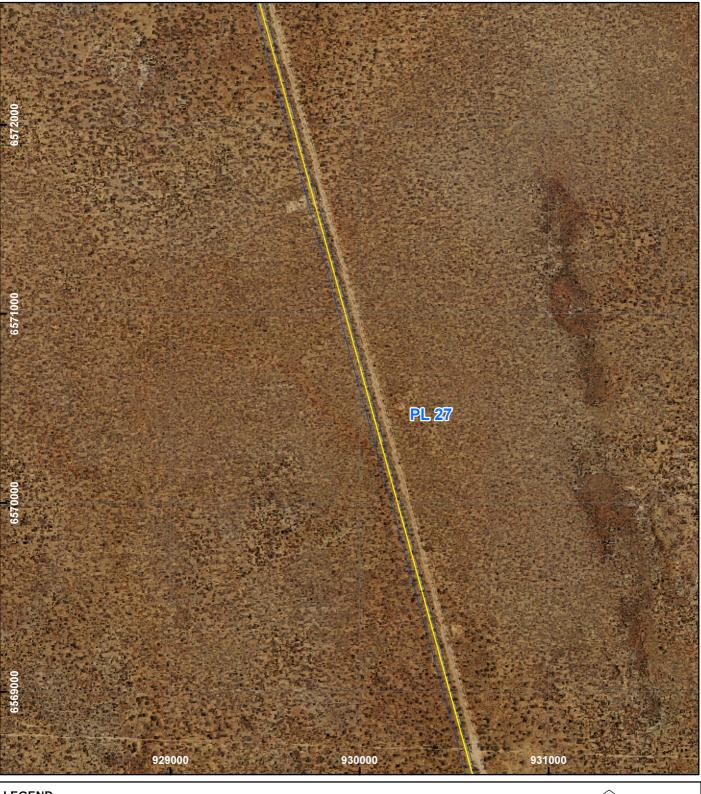
Clearing Instruments
Areas Approved to Clear

Orthophotography sourced from Landgate

 \sim N 0.8 Km Scale 1:20,000 ate when reproduced at A4) (Appo) Geocentric Datum Australia 1994 Note: the data in this map have not been projected. This may result in geometric distortion or measurement inaccuracies. al DAN MACHIN Date 27 / 04 / 2017 Officer with delegated authority under Section 20 of the Environmental Protection Act 1986 DAN MACHIN Information derived from this map should be confirmed with the data custodian acknowleged by the agency acronym in the legend.



PLAN 7513/1B




LEGEND

Pipeline Licence
Clearing Instruments
Areas Approved to Clear
Orthophotography sourced from Landgate

 Δ 0.8 Km n Scale 1:20,000 nate when reproduced at A4) (Appox Geocentric Datum Australia 1994 Note: the data in this map have not been projected. This may result in geometric distortion or measurement inaccupacies. 1 a a DAN MACHIN Date 27 / 04 / 2017 Officer with delegated authority under Section 20 of the Environmental Protection Act 1986 Information derived from this map should be confirmed with the data custodian acknowleged by the agency acronym in the legend. ERNM

PLAN 7513/1C

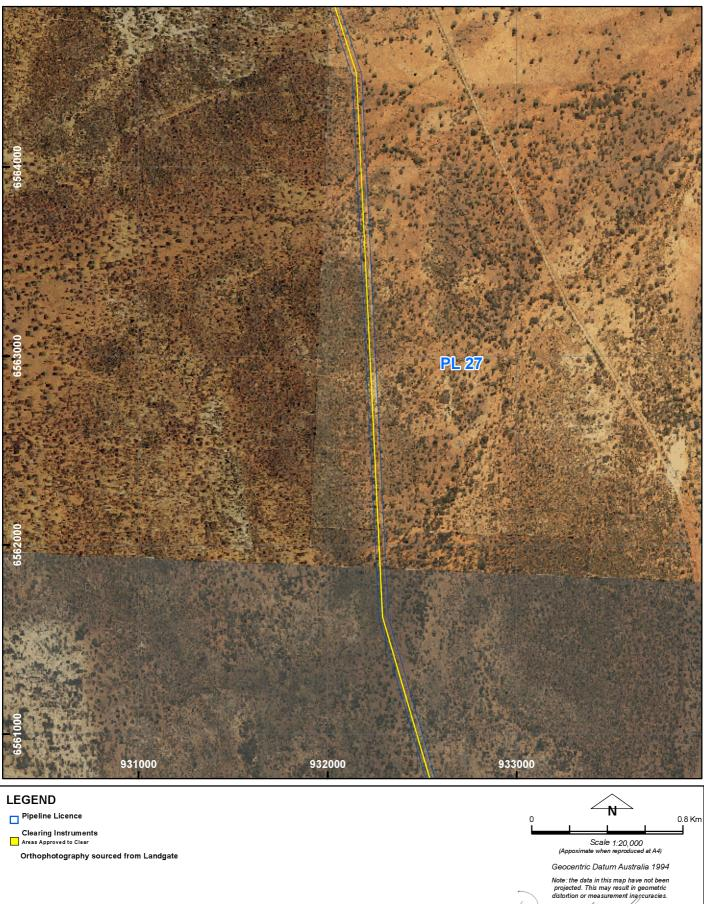


LEGEND

Pipeline Licence
Clearing Instruments
Areas Approved to Clear
Orthophotography sourced from Landgate

 \leq_{N} 0.8 Km Scale 1:20,000 ate when reproduced at A4) (Appo) Geocentric Datum Australia 1994 Note: the data in this map have not been projected. This may result in geometric distortion or measurement inaccuracies. Nall DAN MACHIN Date 27 / 04 / 2017 Officer with delegated authority under Section 20 of the Environmental Protection Act 1986 Information derived from this map should be confirmed with the data custodian acknowleged by the agency acronym in the legend. OVERNALS

PLAN 7513/1D



Mall DAN MACHIN Date 27 / 04 / 2017 Officer with delegated authority under Section 20 of the Environmental Protection Act 1986

Information derived from this map should be confirmed with the data custodian acknowleged by the agency acronym in the legend.



PLAN 7513/1E



LEGEND

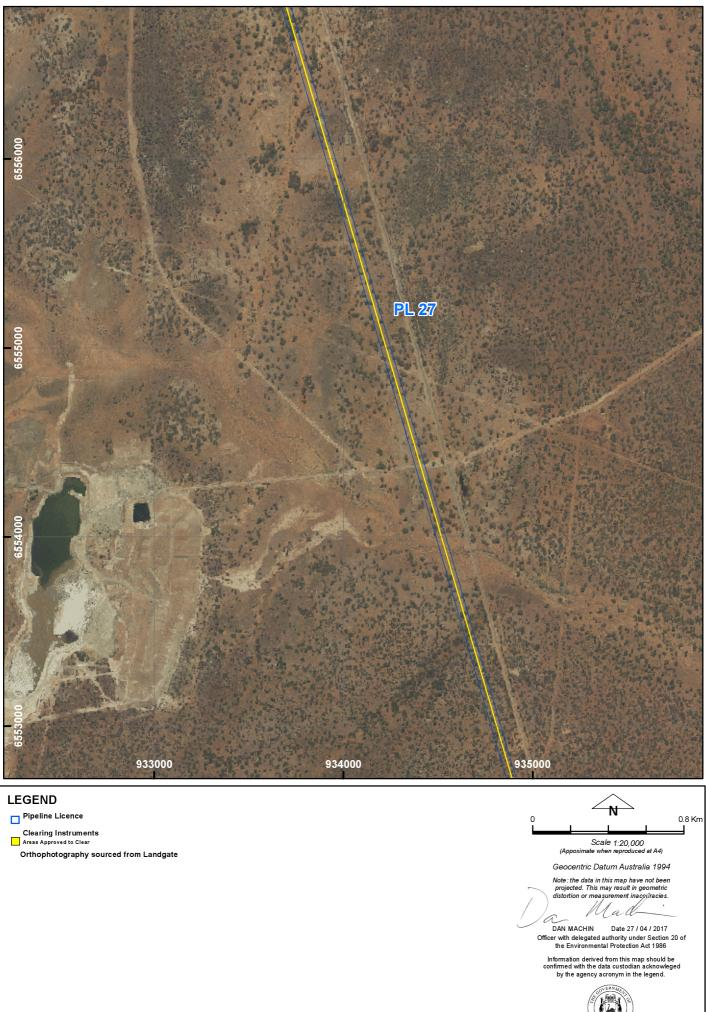
Pipeline Licence

Clearing Instruments Areas Approved to Clear

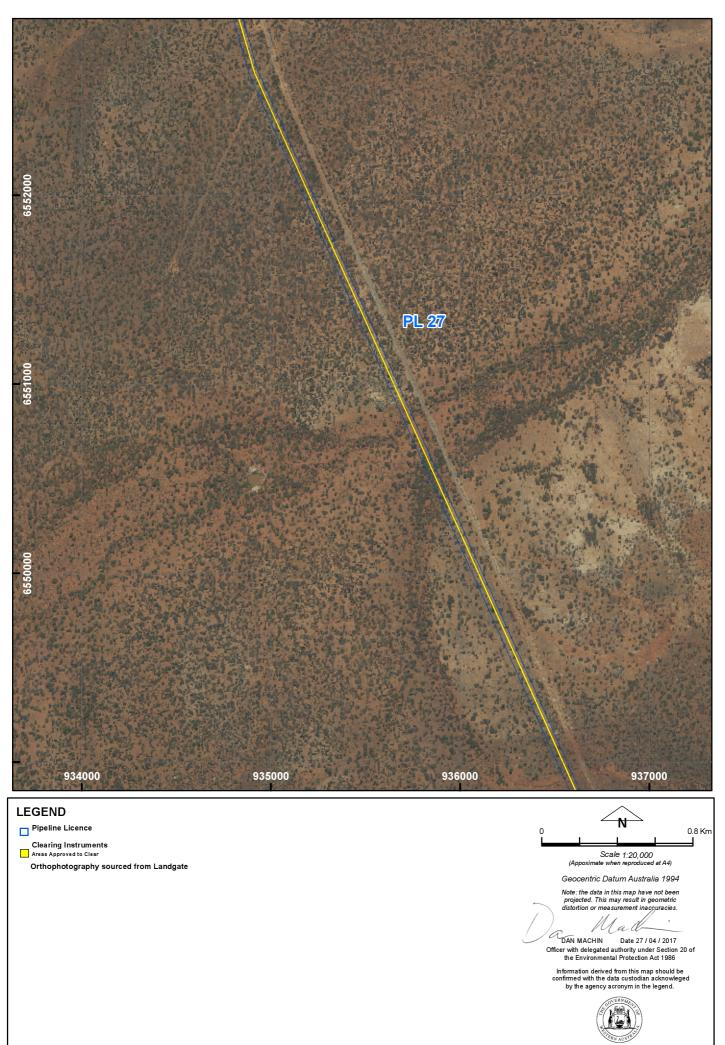
Orthophotography sourced from Landgate

0.8 Km Scale 1:20,000 ate when reproduced at A4) (Appo) Geocentric Datum Australia 1994 Note: the data in this map have not been projected. This may result in geometric distortion or measurement inaccuracies. DAN MACHIN Date 27 / 04 / 2017 Officer with delegated authority under Section 20 of the Environmental Protection Act 1986 Information derived from this map should be confirmed with the data custodian acknowleged by the agency acronym in the legend.

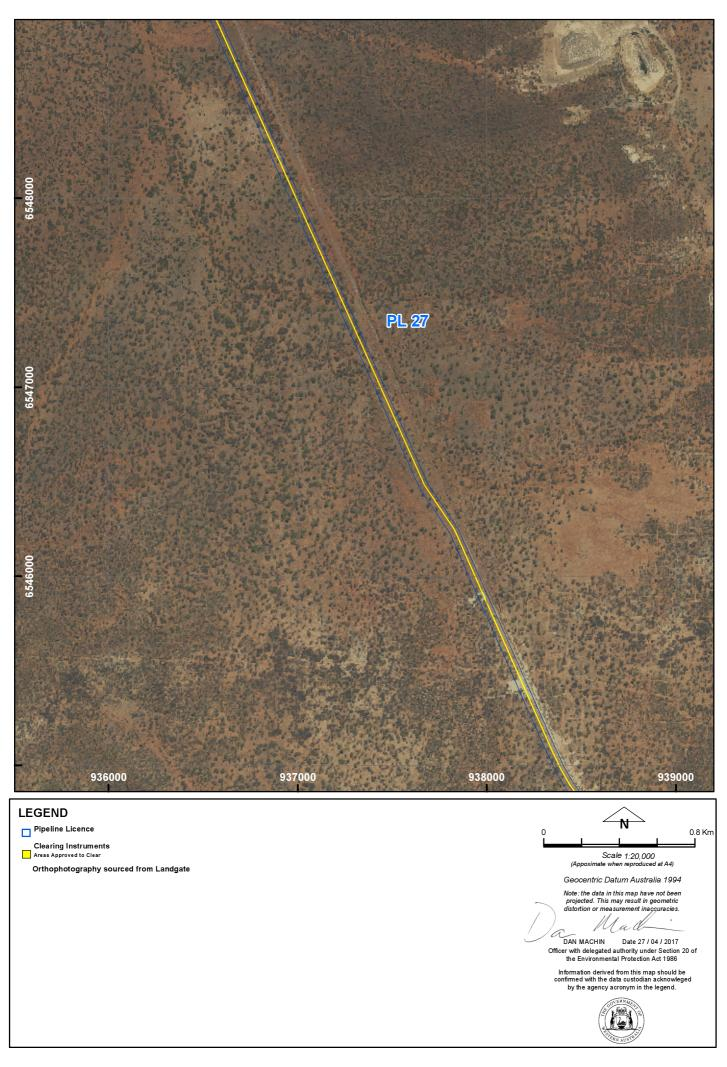
PLAN 7513/1F



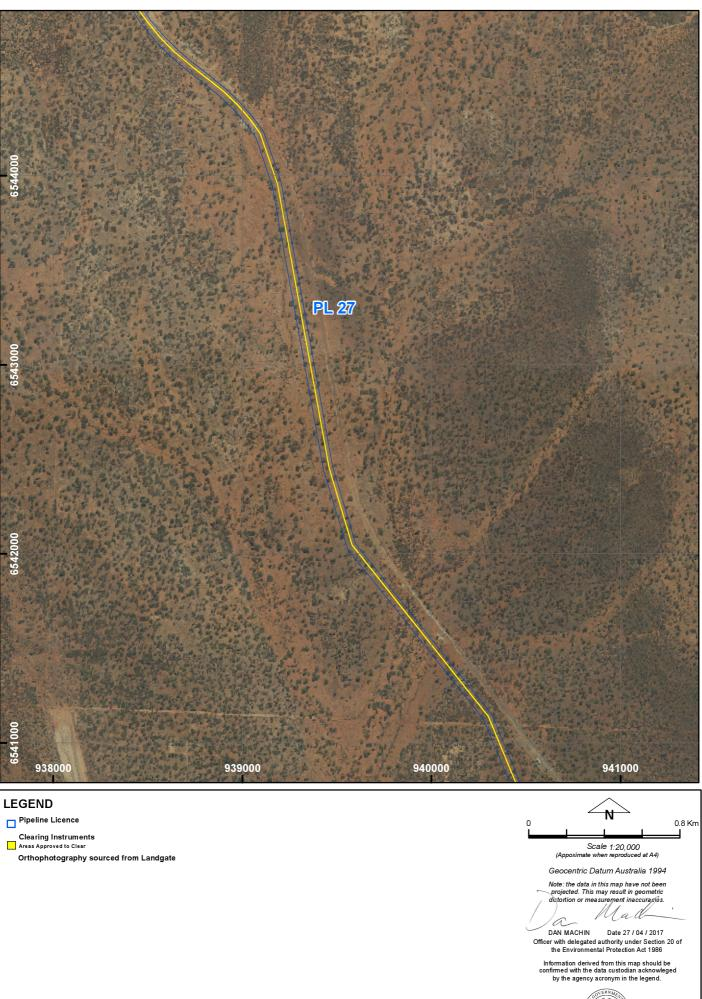
PLAN 7513/1G



PLAN 7513/1H



PLAN 7513/11



SOVERNMEN E	
A AUSTRAL	

PLAN 7513/1J



Information derived from this map should be confirmed with the data custodian acknowleged by the agency acronym in the legend.

