

Reconnaissance Flora & Fauna Survey Orelia Project Prepared For Echo Resources Limited





June 2018 Version 1

Prepared by:
Botanica Consulting
PO Box 2027
Boulder WA 6432
90930024

Disclaimer

This document and its contents are to be treated as confidential and are published in accordance with and subject to an agreement between Botanica Consulting (BC) and the client for whom it has been prepared and is restricted to those issues that have been raised by the client in its engagement of BC. Neither this document nor its contents may be referred to or quoted in any manner (report or other document) nor reproduced in part or whole by electronic, mechanical or chemical means, including photocopying, recording or any information storage system, without the express written approval of the client and/or BC.

This document and its contents have been prepared utilising the standard of care and skill ordinarily exercised by Environmental Scientists in the preparation of such documents. All material presented in this document is published in good faith and is believed to be accurate at the time of writing. Any person or organisation who relies on or uses the document and its contents for purposes or reasons other than those agreed by BC and the client without primarily obtaining the prior written consent of BC, does so entirely at their own risk. BC denies all liability in tort, contract or otherwise for any loss, damage or injury of any kind whatsoever (whether in negligence or otherwise) that may be endured as a consequence of relying on this document and its contents for any purpose other than that agreed with the client.

Quality Assurance

An internal quality review process has been implemented to each project task undertaken by BC. Each document and its contents are carefully reviewed by core members of the Consultancy team and signed off at Director Level prior to issue to the client. Draft documents are submitted to the client for comment and acceptance prior to final production.

Document Job Number: 2018/44

Prepared by: Lauren Pick

Senior Environmental Consultant

Botanica Consulting

Greg Harewood

Zoologist

Botanica Consulting

Reviewed by: Andrea Williams

Director

Botanica Consulting

Approved by: Jim Williams

Director

Conte	ents	Page No.
1	Introduction	1
1.1	Project Description	1
1.2	Objectives	
2	Regional Biophysical Environment	3
2.1	Regional Environment	3
2.2	Soils and Landscape Systems	
2.3	Remnant Vegetation	7
2.4	Climate	9
2.5	Hydrology	10
2.6	Land Use	12
3	Survey Methodology	12
3.1	Desktop Assessment	12
3.2	Field Assessment	19
3.2.1	Flora Assessment	19
3.2.2	Fauna Assessment	19
3.2.3	Personnel involved	20
3.2.4	Scientific licences	20
3.3	Survey limitations and constraints	20
4	Results	21
4.1	Desktop Assessment	21
4.1.1	Literature Review	21
4.1.2	Flora of Conservation Significance	24
4.1.3	Fauna of Conservation Significance	25
4.2	Field Assessment	28
4.2.1	Vegetation Types	28
4.2.2	Vegetation Condition	35
4.2.3	Fauna Habitat	35
4.2.4	Introduced Species	
4.2.5	Flora of Conservation Significance	
4.2.6	Fauna of Conservation Significance	
4.2.7	Vegetation of Conservation Significance	
4.2.8	Matters of National Environmental Significance	
4.2.9	Matters of State Environmental Significance	
4.3	Native Vegetation Clearing Principles	39
5	Summary	41
5.1	Recommendations	41
6	Bibliography	42
Appe	endices	
Apper	ndix 1: Regional map of the survey area including DBCA Flora of Conservation Significance and a	reas of
Conse	ervation Significance	46
	ndix 2: List of species identified within each vegetation type	
	ndix 3: Vegetation Condition Rating	
Apper	ndix 4: Potential Fauna Species List	31
Table	es estate and the second of th	
Tahle	2-1: Soil Landscape Systems within the survey area	5
	2-2: Pre-European Vegetation Associations within the survey area	
	3-1: Definitions of Conservation Significant Flora	
Table	3-2: Definitions of Conservation Significant Fauna	15
	3-3: Definition of conservation significant communities	
	3-4: Scientific Licences of Botanica Staff coordinating the flora survey	
	3-5: Limitations and constraints associated with the survey	
. 4510		

Table 4-2: Likelihood of occurrence for Flora of Conservation Significance within the survey area	. 26 . 28 . 30 of
Acacia ayersiana and low hummock/tussock grassland of Triodia desertorum/Eragrostis eriopoda on sand-loam plain (SLP-MWS1)	. 32 of e . 33
obovatus/Maireana georgei on rocky hillslope (RH-AOW1)	
Table 4-10: Main Terrestrial Fauna Habitats within the survey area	
Table 4-12: Assessment of development within the survey area against native vegetation clearing principles	
Figures	
Figure 1-1: Regional map of the survey area	4 6 8
2018)	
Figure 2-6: Hydrology of the survey area (data obtained from Geoscience Australia, 2001)	
Plates	
Plate 4-1: Low woodland of <i>Acacia incurvaneura/ A. caesaneura</i> over low scrub of <i>Eremophila forrestii</i> subsp. forrestii/E. margarethae and low hummock/tussock grassland of <i>Triodia desertorum/ Eriachne mucronata/ Eragroeriopoda</i> on clay-loam plain (CLP-AFW1)	. 30 . 31 w . 32 w . 33
on rocky hillslope (RH-AOW1)	

Glossary

Glossary			
Acronym	Description		
ANCA	Australian Nature Conservation Agency.		
ВА	Birdlife Australia (Formerly RAOU, Birds Australia).		
BAM Act	Biosecurity and Agriculture Management Act 2007, WA Government.		
BC	Botanica Consulting.		
BoM	Bureau of Meteorology.		
CAMBA	China Australia Migratory Bird Agreement 1998.		
DAFWA	Department of Agriculture and Food (now DPIRD), WA Government.		
DBCA	Department of Biodiversity, Conservation and Attractions (formerly DPaW), WA Government.		
DEC	Department of Environment and Conservation (now DBCA), WA Government.		
DER	Department of Environment Regulation (now DWER), WA Government.		
DMIRS	Department of Mines, Industry Regulation and Safety (formerly DMP), WA Government		
DMP	Department of Mines and Petroleum (now DMIRS), WA Government.		
DotEE	Department of the Environment and Energy (formerly DSEWPaC), Australian Government.		
DoW	Department of Water (now DWER), WA Government.		
DPaW	Department of Parks and Wildlife (now DBCA), WA Government.		
DPIRD	Department of Primary Industries and Regional Development, WA Government		
DSEWPaC	Department of Sustainability, Environment, Water, Population and Communities (now DotEE,), Australian Government.		
DWER	Department of Water and Environmental Regulation (formerly EPA, DER and DoW), WA Government		
Echo	Echo Resources Limited		
EP Act	Environmental Protection Act 1986, WA Government.		
EP Regulations	Environmental Protection (Clearing of Native Vegetation) Regulations 2004, WA Government.		
EPA	Environmental Protection Authority, WA Government.		
EPBC Act	Environment Protection and Biodiversity Conservation Act 1999, Australian Government.		
ESA	Environmentally Sensitive Area.		
На	Hectare (10,000 square meters).		
IBRA	Interim Biogeographic Regionalisation for Australia.		
IUCN	International Union for the Conservation of Nature and Natural Resources – commonly known as the World Conservation Union.		
JAMBA	Japan Australia Migratory Bird Agreement 1981.		
Km	Kilometer (1,000 meters).		
MVG	Major Vegetation Groups.		
NVIS	National Vegetation Information System.		
OEPA	Office of the Environmental Protection Authority (now DWER), WA Government.		
PEC	Priority Ecological Community.		
RAOU	Royal Australia Ornithologist Union.		
ROKAMBA	Republic of Korea-Australia Migratory Bird Agreement 2007.		
SRE	Short Range Endemic.		
SSC	Species Survival Commission, International.		
Survey Area	Orelia Project.		
TEC	Threatened Ecological Community.		
WA	Western Australia.		
WAHERB	Western Australian Herbarium.		
	_1		

Acronym	Description
WAM	Western Australian Museum, WA Government.
WC Act	Wildlife Conservation Act 1950, WA Government.

Executive Summary

Botanica Consulting (BC) was commissioned by Echo Resources Limited (Echo) to undertake a reconnaissance flora survey and fauna survey of the Orelia Project (referred to as the 'survey area'). The survey area is located within the Yandal Station Pastoral Lease, approximately 5 km west of the existing Bronzewing Gold mine, and 55 km north-east of Leinster. The survey was conducted in autumn (20th May 2018), covering an area of 1,816 ha.

Five vegetation types were identified within the survey area. These vegetation types were located within three different landform types and comprised of three major vegetation groups, which were represented by a total of 17 Families, 36 Genera and 102 Taxa. The broad scale terrestrial fauna habitats within the survey area have been identified as comprising a mosaic of clay-loam plain, rocky hillslopes and sand-loam plains.

Results of the literature review identified 33 mammals (including eight bat species), 104 birds, 87 reptiles and nine frog species that have previously been recorded in the general area, some of which have the potential to occur, subject to the identified habitats being suitable.

No Threatened Flora, Threatened Fauna, Migratory Fauna or Threatened Ecological Communities (TEC) as listed under the Western Australian *Wildlife Conservation (WC) Act 1950*¹ or Commonwealth *Environment Protection and Biodiversity Conservation (EPBC) Act 1999* were identified within the survey area. No Priority Flora taxon as listed by the Department of Biodiversity, Conservation and Attractions (DBCA) were identified within the survey area. No Priority Fauna were recorded within the survey area.

A review of the EPBC Act threatened fauna list, DBCA's Threatened Fauna Database and Priority List, unpublished reports and scientific publications identified a number of specially protected, migratory or priority fauna species as having been previously recorded or as being potentially present in the general vicinity of the survey area. However, no fauna of conservation significance is likely to be significantly impacted on by the proposed development. This conclusion is primarily based on the lack of suitable habitats, the known local extinction of some species, the relatively small size of the impact footprint and the extensive habitat connectivity with adjoining areas. Impacts on fauna and fauna habitat are therefore anticipated to be localised, small/negligible and as a consequence manageable.

No Priority Ecological Communities (PEC) were identified within the survey area. The survey area does not contain any world or national heritage places and does not occur within a Bush Forever site. There are no wetlands of international importance (Ramsar Wetlands), national importance (Australian Nature Conservation Agency (ANCA) Wetlands) or conservation category wetlands within the survey area.

The survey area does not contain any Environmentally Sensitive Areas (ESA) or Schedule 1 Areas listed under the *Environmental Protection (EP) Act 1986*; The survey is not located within DBCA managed land. The closest conservation reserve is the Wanjarri Nature Reserve, which is located approximately 6.5 km west of the survey area.

Based on the vegetation condition rating scale adapted from Keighery, 1994 and Trudgen, 1988 (ranging from 'pristine' to 'completely degraded') all five vegetation types were rated as "good'. There were no introduced taxa identified within the survey area.

¹ Biodiversity Conservation Act 2016 received assent on 21 September 2016 with Parts of the Act coming into effect on 3 December 2016. Once fully enacted with enabling subsidiary regulations, it will replace the Wildlife Conservation Act 1950.



1 Introduction

1.1 Project Description

Botanica Consulting (BC) was commissioned by Echo Resources Limited (Echo) to undertake a reconnaissance flora and fauna survey of the Orelia Project (referred to as the 'survey area'). The survey area is located within the Yandal Station Pastoral Lease, approximately 5 km west of the existing Bronzewing Gold Mine and 55 km north-east of Leinster WA. The survey was conducted in autumn (20th May 2018), covering an area of 1,816 ha.

1.2 Objectives

The flora assessment was conducted in accordance with the requirements of a reconnaissance flora survey as defined in *Technical Guidance - Flora and Vegetation Surveys for Environmental Impact Assessment - December 2016* (EPA, 2016a). The objectives of the assessment were to:

- gather background information on flora and vegetation in the target area (literature review, database and map-based searches);
- identify significant flora, vegetation/ecological communities and assess the potential sensitivity to impact;
- conduct a field survey to verify / ground truth the desktop assessment findings;
- undertake floristic community mapping to a scale appropriate for the bioregion and described according to the National Vegetation Information System (NVIS) structure and floristics;
- undertake vegetation condition mapping;
- assess the project area's plant species diversity, density, composition, structure and weed cover, using NVIS classification system for vegetation description;
- assess Matters of National Environmental Significance (MNES) and indicate whether potential
 impacts on MNES as protected under the EPBC Act are likely to require referral of the project to
 the Commonwealth DotEE; and
- determine the State legislative context of environmental aspects required for the assessment.

The fauna assessment was conducted in accordance with the requirements of a reconnaissance terrestrial fauna survey as defined in *Technical Guidance - Terrestrial Fauna Surveys for Environmental Impact Assessment – December 2016* (EPA, 2016b). The objectives of the assessment were to:

- Gather background information on fauna in the survey area (literature review, database and map-based searches);
- Delineate and characterise the faunal assemblages and fauna habitats present in the survey area;
- Document and map locations of any Threatened or Priority listed fauna species located; and
- Assess the regional and local conservation status of fauna species and fauna habitats within the survey area.



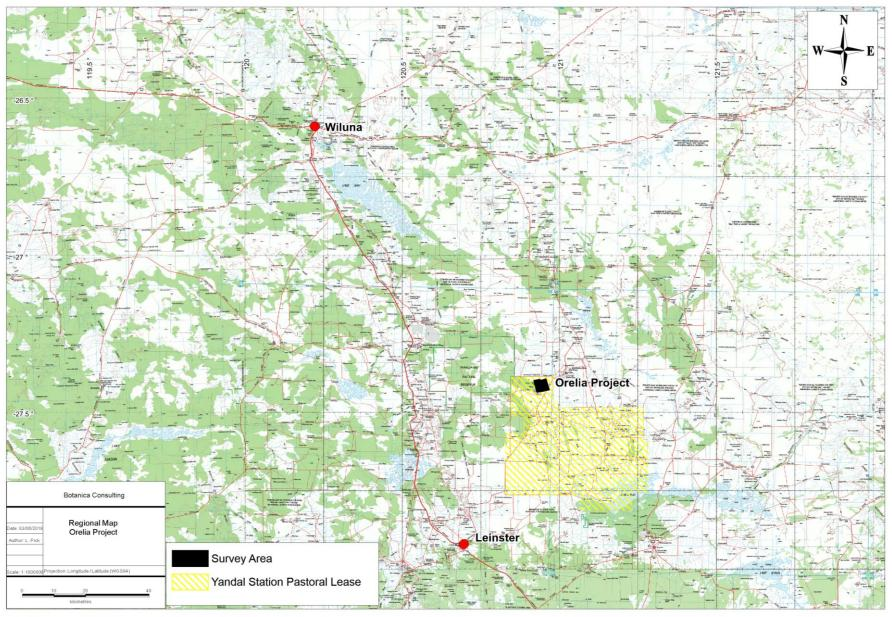


Figure 1-1: Regional map of the survey area



2 Regional Biophysical Environment

2.1 Regional Environment

The survey area lies within the Murchison Region of the Eremaean Province of WA in a region known as the Austin Botanical District. The Murchison Region is further divided into subregions, based on the Interim Biogeographic Regionalisation of Australia (IBRA), with the survey area located within the Eastern Murchison (MUR1) as shown in Figure 2-1.

The landscape of the Murchison bioregion comprises low hills, mesas of duricrust separated by flat colluvium and alluvial plains (Commonwealth Government, 2008). It is dominated by the Archaean (over 2500 million years ago) granite greenstone terrain of the Yilgarn Craton (Commonwealth Government, 2008). Alluvial soils and sands mantle the granitic and greenstone units of the Yilgarn Craton. These soils are shallow, sandy and infertile. Underlying the soils in low areas is a red-brown siliceous hard pan (Curry et al. 1994). The soils in the eastern half of the bioregion are typically red sands, calcareous red earth soil, duplex soil and clays. There are 41 vegetation associations (hummock grasslands, succulent steppe or low woodlands) that have at least 85 per cent of their total area in the bioregion. The bioregion is rich and diverse in both its flora and fauna but most species are wide ranging and usually occur in adjoining regions (McKenzie, May and McKenna, 2002).

The Eastern Murchison comprises the northern parts of the craton's Southern Cross and Eastern Goldfields Terrains and is characterised by internal drainage and extensive areas of elevated red desert sandplains with minimal dune development. Salt Lake systems are associated with the occluded paleodrainage system. Broad plains of red-brown soils and breakaways complexes as well as red sandplains are widespread. Vegetation is dominated by Mulga woodlands and is often rich in ephemerals, hummock grasslands, saltbush shrublands and Samphire shrublands (McKenzie et. al., 2002). The Eastern Murchison subregion comprises diverse mulga woodlands, which occur on low greenstone belts. The sand plains have red loamy earths and red deep sands are found on the sandy banks.



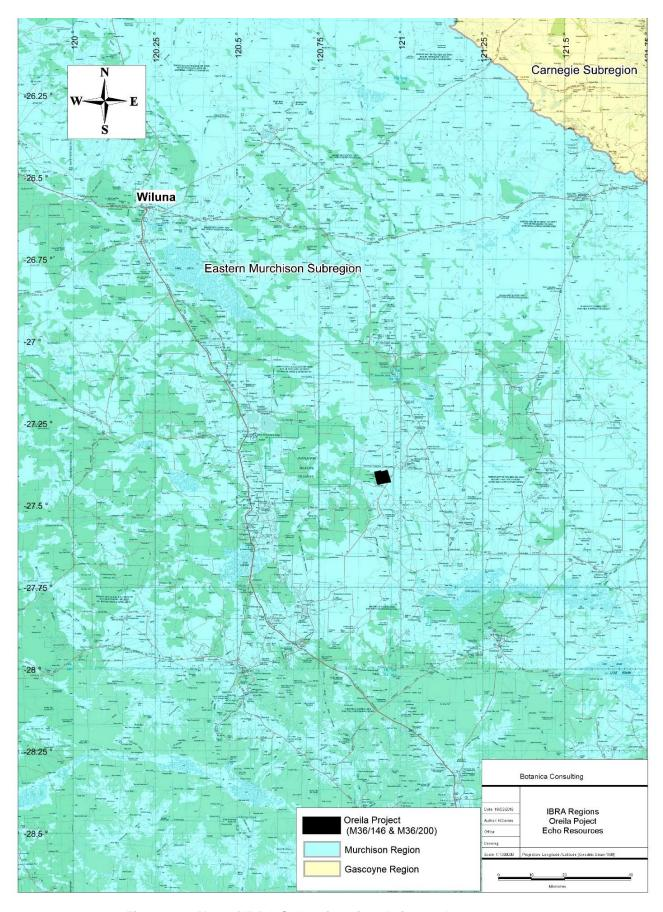


Figure 2-1: Map of IBRA Subregions in relation to the survey area



2.2 Soils and Landscape Systems

The survey area lies within the Murchison Province, which consists of Hardpan wash plains and sandplains (with some stony plains, hills, mesas and salt lakes) on the granitic rocks and greenstone of the Yilgarn Craton. The Murchison Province is located in the inland Mid-west and northern Goldfields between three Springs, the Gascoyne River, Wiluna, Cosmo Newberry and Menzies Soil types are dominated by red loamy earths, red sandy earths, red shallow loams, red deep sands and red-brown hardpan shallow loams with some red shallow sands and red shallow sandy duplexes present. Vegetation communities are dominated by Mulga shrublands with spinifex grasslands and some bowgada shrublands, Eucalypt woodlands and halophytic shrublands (Tille, 2006).

The Murchison Province is further divided into seven soil-landscape zones, with the survey area located within the Salinaland Plains Zone (279). The Salinaland Plains Zone comprises of sandplains (with hardpan wash plains and some mesas, stony plains and salt lakes) on granitic rocks (and some greenstone) of the Yilgarn Craton. Soils include red sandy earths, red deep sands, red shallow loams and red loamy earths with some red-brown hardpan shallow loams, salt lake soils and red shallow sandy duplexes. Vegetation is dominated by mulga shrublands with spinifex grasslands (and some halophytic shrublands and eucalypt woodlands). This zone is located in the northern Goldfields from Lakes Barlee and Ballard to Wiluna and Laverton (Tille, 2006). The Salinaland Pains Zone is further divided into soil landscape systems, with the survey area located within four soil landscape systems Table 2-1 and Figure 2-2 below.

Table 2-1: Soil Landscape Systems within the survey area

Soil Landscape System	Mapping Unit Code	Description
Ararak System	279Ar	Broad plains with mantles of ironstone gravel supporting mulga shrublands with wanderrie grasses.
Bullimore System	279Bu	Gently undulating sandplain with occasional linear dunes and stripped surfaces supporting spinifex grasslands with mallees and acacia shrubs.
Desdemona System	279De	Plains with deep sandy or loamy soils supporting mulga tall shrublands and wanderrie grasses.
Monk System	279Mk	Hardpan plains with occasional sandy banks supporting mulga tall shrublands and wanderrie grasses.



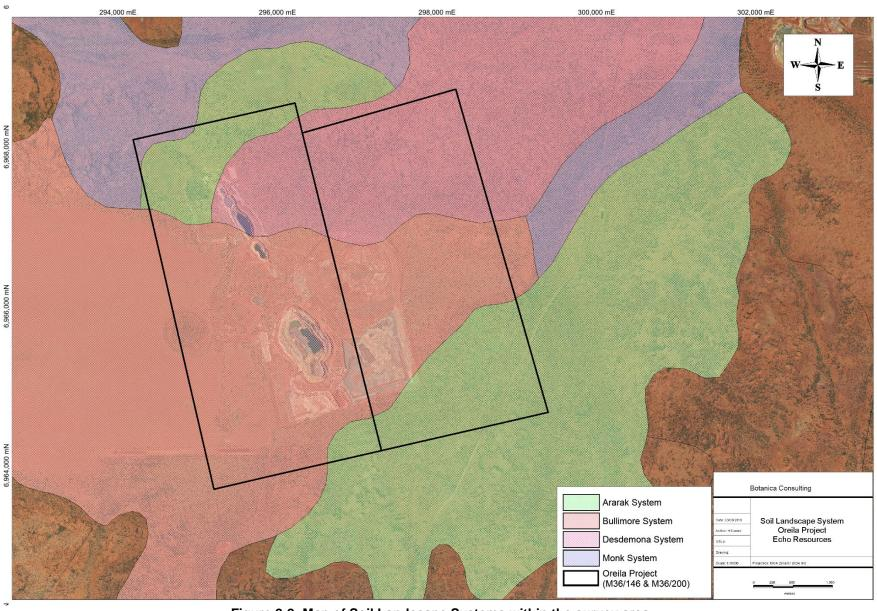


Figure 2-2: Map of Soil Landscape Systems within the survey area



2.3 Remnant Vegetation

The Orelia Project is situated in the Austin Botanical District within the Eremaean Botanical Province. This botanical district is predominantly Mulga low woodlands on plains, often rich in ephemerals, which reduce to scrub on hills. It is also characterised by hummock grasslands, Saltbush shrublands and Samphire shrublands, according to the DAFWA. The Eremaean Province is the largest of the three botanical provinces within Western Australia. The vegetation of the Austin Botanical District of the Murchison Region is predominantly low mulga (*Acacia aneura*) woodlands on plains and reduced to scrub on hills. This district is often associated with a tree steppe of *Eucalyptus* spp. and *Triodia basedowii* on sand plains.

The Department of Agriculture and Food Western Australia (DAFWA) GIS file (2011) indicates that the survey area is located within Pre-European Beard vegetation associations Wiluna 18 and Wiluna 107. The extent of these vegetation associations, as specified in the 2015 Statewide Vegetation Statistics (DPaW, 2015) is provided in Table 2-2 and Figure 2-3.

Areas retaining less than 30% of their pre-European vegetation extent generally experience exponentially accelerated species loss, while areas with less than 10% are considered "endangered" (EPA, 2000). Development within the survey area will not significantly reduce the extent of pre-European vegetation.

Table 2-2: Pre-European Vegetation Associations within the survey area

Vegetation Association	Pre- European Extent (ha)	Current Extent (ha)	Pre-European extent remaining (%)	% of Current extent within DPaW managed lands	Vegetation Description (Beard, 1990)
Wiluna 18	4273509.96	4256038.43	99.59	9.59	Low woodland; mulga (<i>Acacia</i> aneura)
Wiluna 107	2732464.56	2731073.14	99.95	1.70	Hummock grasslands, shrub steppe; mulga and <i>Eucalyptus</i> kingsmillii over hard spinifex



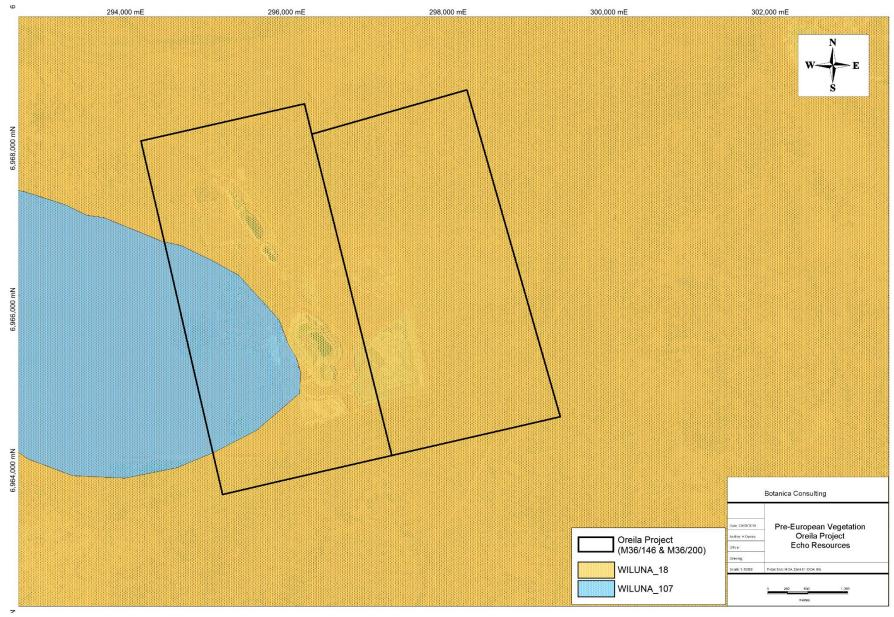


Figure 2-3: Pre-European Vegetation Associations within the survey area



2.4 Climate

The climate of the Eastern Murchison subregion is characterised as an arid climate with mainly winter rainfall and annual rainfall of approximately 200 mm (Beard, 1990; Cowan, 2001). Climate data for the Wiluna weather station (#13012) located approximately 73 km north-west of the survey area is shown in Figure 2-4 (BoM, 2018). Monthly mean maximum temperature at Wiluna ranges from 38°C during January to 19.4°C in July. Mean monthly rainfall ranges from 38 mm in February to 5 mm in September, whilst the mean annual rainfall is 263 mm.

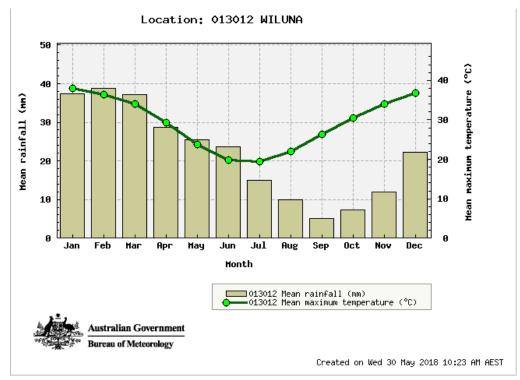


Figure 2-4: Mean monthly rainfall and maximum temperature (January 1898 to April 2018) for the Wiluna Aero weather station #13012 (BoM, 2018)

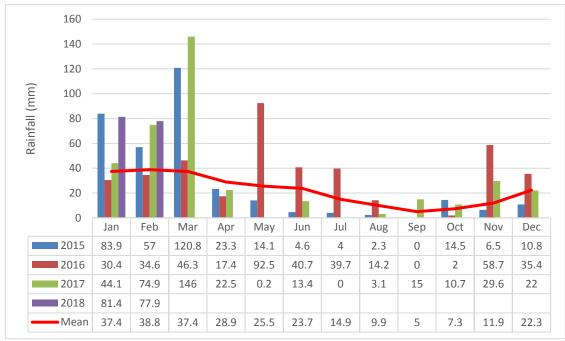


Figure 2-5: Wiluna rainfall (2015-2018), against the mean rainfall (1898 -2018), BOM station number #13012 (BOM 2018)



2.5 Hydrology

The survey area is situated on an alluvial plain on the north-west flank of the Bates Range. The area is of low relief with a slight east to west slope. The surface drainage system at Bronzewing – Mt McClure is fed from catchment areas to the west and drains eastwards into the northwest-southeast trending Lake Way/Lake Maitland/Lake Darlot systems.

There are no permanent surface water sources within the survey area. Surface drainage lines are dry for most of the year and only flow following periods of heavy rainfall. Usually runoff occurs only after heavy or prolonged rainfall which tends to be associated with tropical cyclones or thunderstorms of the summer months.

The Bates Creek is located 8 km to the north of the survey area (Figure 2-6). The closest inland water to the survey area is Lake Maitland located 34 km to the north-east. Lake Darlot, Lake Miranda and Lake Way are located approximately 45 km south-east, 45 km south-west and 74 km north-west of the survey area, respectively.



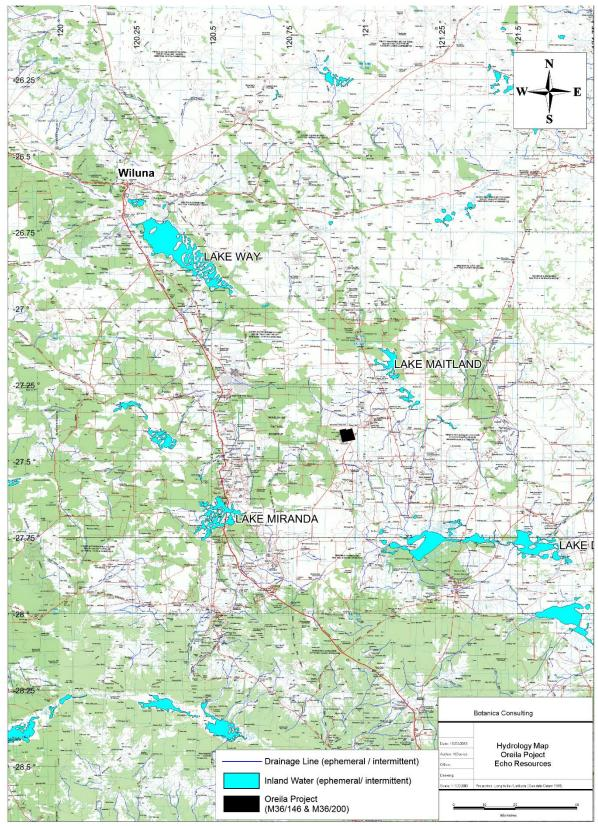


Figure 2-6: Hydrology of the survey area (data obtained from Geoscience Australia, 2001)



2.6 Land Use

The dominant land uses of the Eastern Murchison subregion include grazing native pastures (85.47%), unallocated crown reserves (11.34%), conservation (1.4%) and mining (1.79%) (Cowan, 2001).

3 Survey Methodology

3.1 Desktop Assessment

Prior to the field assessment a literature review was undertaken of previous flora and fauna assessments conducted within the local region. Documents reviewed included:

- Animal Plant Mineral (2015), Vegetation Clearing Permit Application, Matilda Gold Project, Support Information for Matilda Mine Site Native Vegetation Clearing (Purpose) Permit Application, October 2015.
- Biota Environmental Sciences (2004). Waterloo and Amorac Extension Fauna Site Inspection. Unpublished report for LionOre.
- Botanica Consulting (2014), Level 1 Flora and Vegetation Survey of the Thunderbox to Bannockburn Project.
- Botanica Consulting (2016), Level 1 Flora and Fauna Survey Julius Project, Prepared for Echo Resources Limited
- Engenium (2015). Lake Maitland Level 2 Vertebrate Fauna and Targeted Reptile Survey Report. Unpublished report for Toro Energy Limited
- Hall, N.J., Newbey, K.R., McKenzie, N.L., Keighery, G.J., Rolfe, J.K & Youngson, W. K., (1993), The Biological survey of the Eastern Goldfields of Western Australia Part 7: Sandstone-Sir Samuel. Laverton-Leonora study area, West. Aust. Mus. Suppl. 47.
- Outback Ecology (2008a). Bronzewing Mt McClure, Application for a Purpose Permit to Clear Native Vegetation at the Bronzewing – Mt McClure Project – Corboys Prospect M53/15, prepared for View Resources
- Outback Ecology (2008b). Bronzewing Mt McClure, Report on the distribution of *Eremophila pungens* (P4) within the Bronzewing – Mt McClure Gold Project, prepared for View Resources
- Paul Armstrong and Associates, (2001) Rare Flora Search, and Flora and Vegetation Survey of the Exploration and Mine Lease of Thunderbox.
- Paul Armstrong and Associates, (2004) Rare Flora Search and Vegetation Survey at the Waterloo Prospects.
- Terrestrial Ecosystems (2011). Level 2 Fauna Risk Assessment for the Granny Deeps Project Area. Unpublished report. February 2011.
- Trudgen, M (1989). A Flora and Vegetation Survey of Part of the Cyprus Gold Mount McClure Gold Mining Leases. Report prepared for Cyprus Gold for inclusion in the Mt McClure Project Feasibility Study, Volume 2 Environmental Study

In addition to the literature review, searches of the following databases were undertaken to aid in the compilation of a list of flora and fauna taxa within the survey area:

- DBCA's NatureMap Database (DBCA, 2018a);
- DotEE Protected matters search tool (DotEE, 2018a); and
- DBCA's Threatened and Priority Flora search (DBCA, 2018b).

The searches were conducted for an area encompassing a 20 km radius of the centre coordinates – 120° 56′ 29" E, 27° 24′ 50" S. It should be noted that these lists are based on observations from a



broader area than the survey area (20km radius) and therefore may include taxon not present. The databases also often included very old records that may be incorrect or in some cases the taxa in question have become locally or regionally extinct. Information from these sources should therefore be taken as indicative only and local knowledge and information also needs to be taken into consideration when determining what actual species may be present within the specific area being investigated.

Prior to the field survey, a combined search of the DBCA's Flora of Conservation Significance databases (DBCA, 2018b) was undertaken within a 20km radius of the survey area. These significant flora species were examined on the Western Australian Herbarium's (WAHERB) web page prior to the survey, to familiarise staff with their appearance. Locations of Threatened Flora and Priority Flora were overlaid on aerial photography of the area. Vegetation descriptions and available images of the Priority Flora were also obtained from Florabase.

The conservation significance of flora and fauna taxa was assessed using data from the following sources:

- EPBC Act. Administered by the Australian Government (DotEE);
- WC Act. Administered by the WA Government (DBCA);
- Red List produced by the Species Survival Commission (SSC) of the World Conservation Union (also known as the IUCN Red List – the acronym derived from its former name of the International Union for Conservation of Nature and Natural Resources). The Red List has no legislative power in Australia but is used as a framework for State and Commonwealth categories and criteria; and
- Priority Flora/ Fauna list. A non-legislative list maintained by DBCA for management purposes (DBCA).

The EPBC Act also requires the compilation of a list of migratory species that are recognised under international treaties including the:

- Japan Australia Migratory Bird Agreement 1981 (JAMBA)²;
- China Australia Migratory Bird Agreement 1998 (CAMBA);
- Republic of Korea-Australia Migratory Bird Agreement 2007 (ROKAMBA); and
- Bonn Convention 1979 (The Convention on the Conservation of Migratory Species of Wild Animals).

All migratory bird species listed in the annexes to these bilateral agreements are protected in Australia as Matters of National Environmental Significance (MNES) under the EPBC Act.

Table 3-1 and Table 3-2 below provide the definitions of conservation significant flora and fauna.

Botanica Consulting 13

_

² Species listed under JAMBA are also specially protected under Schedule 5 of the WC Act.



Table 3-1: Definitions of Conservation Significant Flora

Code	Cotogory		
	Category		
State categori	es of threatened and priority species		
Т	Threatened Flora "flora that has been declared to be 'likely to become extinct or is rare, or otherwise in need of special protection', pursuant to section 23F (2) of the Wildlife Conservation Act."		
Schedule 1	Critically Endangered – Flora that are considered likely to become extinct or rare, as critically endangered flora		
Schedule 2	Endangered – Flora that are considered likely to become extinct or rare, as endangered flora		
Schedule 3	Vulnerable – Flora that are considered likely to become extinct or rare, as vulnerable flora		
Schedule 4	Extinct-Flora presumed to be extinct		
	Priority One – Poorly Known Taxa		
P1	"Taxa which are known from one or a few (generally <5) populations which are under threat, either due to small population size, or being on lands under immediate threat. Such taxa are under consideration for declaration as 'rare flora' but are in urgent need of further survey."		
	Priority Two – Poorly Known Taxa		
P2	"Taxa which are known from one or a few (generally <5) populations, at least some of which are not believed to be under immediate threat (i.e. not currently endangered). Such taxa are under consideration for declaration as 'rare flora', but urgently need further survey."		
	Priority Three – Poorly Known Taxa		
P3	"Taxa which are known from several populations and the taxa are not believed to be under immediate threat (i.e. not currently endangered), either due to the number of known populations (generally >5), or known populations being large, and either widespread or protected. Such taxa are under consideration for declaration as 'rare flora' but needs further survey."		
	Priority Four – Rare Taxa		
P4	"Taxa which are considered to have been adequately surveyed and which, whilst being rare (in Australia), are not currently threatened by any identifiable factors. These taxa require monitoring every 5 – 10 years."		
Commonweal	th categories of threatened species		
Extinct	Taxa where there is no reasonable doubt that the last member of the species has died.		
Extinct in the wild	Taxa where it is known only to survive in cultivation, in captivity or as a naturalised population well outside its past range; or it has not been recorded in its known and/or expected habitat, at appropriate seasons, anywhere in its past range, despite exhaustive surveys over a time frame appropriate to its life cycle and form.		
Critically endangered	Taxa that are facing an extremely high risk of extinction in the wild in the immediate future, as determined in accordance with the prescribed criteria.		
Endangered	Taxa which are not critically endangered and is facing a very high risk of extinction in the wild in the near future, as determined in accordance with the prescribed criteria.		
Vulnerable	Taxa which are not critically endangered or endangered and is facing a high risk of extinction in the wild in the medium-term future, as determined in accordance with the prescribed criteria.		
Conservation dependent	Taxa which are the focus of a specific conservation program the cessation of which would result in the species becoming vulnerable, endangered or critically endangered; or (b) the following subparagraphs are satisfied: (i) the species is a species of fish;		



Code	Category
	 (ii) the species is the focus of a plan of management that provides for actions necessary to stop the decline of, and support the recovery of, the species so that its chances of long term survival in nature are maximised; (iii) the plan of management is in force under a law of the Commonwealth or of
	a State or Territory;
	(iv) cessation of the plan of management would adversely affect the conservation status of the species.

Table 3-2: Definitions of Conservation Significant Fauna

Code	Category		
State categories of threatened and priority species			
	Threatened Fauna		
Т	"is that subset of 'Specially Protected Fauna' declared to be 'likely to become extinct' pursuant to section 14(4) of the Wildlife Conservation Act".		
Schedule 1	Critically Endangered – Threatened species considered to be facing an extremely high risk of extinction in the wild.		
Schedule 2	Endangered – Threatened species considered to be facing a very high risk of extinction in the wild.		
Schedule 3	Vulnerable – Threatened species considered to be facing a high risk of extinction in the wild.		
Schedule 4	Species which have been adequately searched for and there is no reasonable doubt that the last individual has died.		
Schedule 5	Birds that are subject to an agreement between the government of Australia and the governments of Japan (JAMBA), China (CAMBA) and The Republic of Korea (ROKAMBA), and the Bonn Convention, relating to the protection of migratory birds.		
Schedule 6	Fauna of special conservation need being species dependent on ongoing conservation intervention to prevent it becoming eligible for listing as threatened.		
Schedule 7	Fauna otherwise in need of special protection to ensure their conservation.		
P1	Priority One – Poorly Known Taxa Species that are known from one or a few locations (generally five or less) which are potentially at risk. All occurrences are either: very small; or on lands not managed for conservation, e.g. agricultural or pastoral lands, urban areas, road and rail reserves, gravel reserves and active mineral leases; or otherwise under threat of habitat destruction or degradation. Species may be included if they are comparatively well known from one or more locations but do not meet adequacy of survey requirements and appear to be under immediate threat from known threatening processes. Such species are in urgent need of further survey.		
P2	Priority Two – Poorly Known Taxa Species that are known from one or a few locations (generally five or less), some of which are on lands managed primarily for nature conservation, e.g. national parks, conservation parks, nature reserves and other lands with secure tenure being managed for conservation. Species may be included if they are comparatively well known from one or more locations but do not meet adequacy of survey requirements and appear to be under threat from known threatening processes. Such species are in urgent need of further survey.		
P3	Priority Three – Poorly Known Taxa Species that are known from several locations and the species does not appear to be under imminent threat, or from few but widespread locations with either large population size or significant remaining areas of apparently suitable habitat, much of it not under imminent threat. Species may be included if they are comparatively well known from several locations but do not meet adequacy of survey requirements and known threatening processes exist that could affect them. Such species are in need of further survey.		



Code	Category
P4	Priority Four – Rare, Near Threatened and other species in need of monitoring (a) Rare: Species that are considered to have been adequately surveyed, or for which sufficient knowledge is available, and that are considered not currently threatened or in need of special protection but could be if present circumstances change. These species are usually represented on conservation lands. (b) Near Threatened: Species that are considered to have been adequately surveyed and that do not qualify for Conservation Dependent, but that are close to qualifying for Vulnerable. (c) Species that have been removed from the list of threatened species during the past five years for reasons other than taxonomy.
Commonweal	th categories of threatened species
Extinct	Taxa where there is no reasonable doubt that the last member of the species has died.
Extinct in the wild	Taxa where it is known only to survive in cultivation, in captivity or as a naturalised population well outside its past range; or it has not been recorded in its known and/or expected habitat, at appropriate seasons, anywhere in its past range, despite exhaustive surveys over a time frame appropriate to its life cycle and form.
Critically Endangered	Taxa that are facing an extremely high risk of extinction in the wild in the immediate future, as determined in accordance with the prescribed criteria.
Endangered	Taxa which are not critically endangered and is facing a very high risk of extinction in the wild in the near future, as determined in accordance with the prescribed criteria.
Vulnerable	Taxa which are not critically endangered or endangered and is facing a high risk of extinction in the wild in the medium-term future, as determined in accordance with the prescribed criteria.
Near Threatened	Taxa which has been evaluated but does not qualify for CR, EN or VU now but is close to qualifying or likely to qualify in the near future.
Least Concern	Taxa which has been evaluated but does not qualify for CR, EN, VU, or NT but is likely to qualify for NT in the near future.
Data Deficient	Taxa for which there is inadequate information to make a direct or indirect assessment of its risk of extinction based on its distribution and/or population status.

A search of the DBCA PEC and TEC database was also conducted within a 20 km radius of the survey area (DBCA, 2018c). Table 3-3 represents the definitions of Threatened and Priority Ecological Communities.

Table 3-3: Definition of conservation significant communities

Category Code	Category		
State categories	State categories of Threatened Ecological Communities (TEC)		
	Presumed Totally Destroyed		
PTD	An ecological community will be listed as Presumed Totally Destroyed if there are no recent records of the community being extant and either of the following applies:		
	records within the last 50 years have not been confirmed despite thorough searches or known likely habitats or; all occurrences recorded within the last 50 years have since been destroyed.		
CE	Critically Endangered		



Category Code	Category
	An ecological community will be listed as Critically Endangered when it has been adequately surveyed and is found to be facing an extremely high risk of total destruction in the immediate future, meeting any one of the following criteria:
	The estimated geographic range and distribution has been reduced by at least 90% and is either continuing to decline with total destruction imminent, or is unlikely to be substantially rehabilitated in the immediate future due to modification;
	The current distribution is limited i.e. highly restricted, having very few small or isolated occurrences, or covering a small area;
	The ecological community is highly modified with potential of being rehabilitated in the immediate future.
	Endangered
	An ecological community will be listed as Endangered when it has been adequately surveyed and is not Critically Endangered but is facing a very high risk of total destruction in the near future. The ecological community must meet any one of the following criteria:
Е	The estimated geographic range and distribution has been reduced by at least 70% and is either continuing to decline with total destruction imminent in the short-term future, or is unlikely to be substantially rehabilitated in the short-term future due to modification; The current distribution is limited i.e. highly restricted, having very few small or isolated occurrences, or covering a small area;
	The ecological community is highly modified with potential of being rehabilitated in the short-term future.
	Vulnerable
	An ecological community will be listed as Vulnerable when it has been adequately surveyed and is not Critically Endangered or Endangered but is facing high risk of total destruction in the medium to long term future. The ecological community must meet any one of the following criteria:
V	The ecological community exists largely as modified occurrences that are likely to be able to be substantially restored or rehabilitated;
	The ecological community may already be modified and would be vulnerable to threatening process, and restricted in range or distribution;
	The ecological community may be widespread but has potential to move to a higher threat category due to existing or impending threatening processes.
Commonwealth (categories of Threatened Ecological Communities (TEC)
CE	Critically Endangered If, at that time, an ecological community is facing an extremely high risk of extinction in the wild in the immediate future (indicative timeframe being the next 10 years).
Е	Endangered If, at that time, an ecological community is not critically endangered but is facing a very high risk of extinction in the wild in the near future (indicative timeframe being the next 20 years).
V	Vulnerable If, at that time, an ecological community is not critically endangered or endangered, but is facing a high risk of extinction in the wild in the medium–term future (indicative timeframe being the next 50 years).



Category Code	Category							
Priority Ecologic	Priority Ecological Communities (PEC)							
	Poorly-known ecological communities							
P1	Ecological communities with apparently few, small occurrences, all or most not actively managed for conservation (e.g. within agricultural or pastoral lands, urban areas, active mineral leases) and for which current threats exist.							
	Poorly-known ecological communities							
P2	Communities that are known from few small occurrences, all or most of which are actively managed for conservation (e.g. within national parks, conservation parks, nature reserves, State forest, un-allocated Crown land, water reserves, etc.) and not under imminent threat of destruction or degradation.							
	Poorly known ecological communities							
P3	Communities that are known from several to many occurrences, a significant number or area of which are not under threat of habitat destruction or degradation or: Communities known from a few widespread occurrences, which are either large or within significant remaining areas of habitat in which other occurrences may occur, much of it not under imminent threat, or; Communities made up of large, and/or widespread occurrences, that may or not be							
	represented in the reserve system but are under threat of modification across much of their range from processes such as grazing and inappropriate fire regimes.							
P4	Ecological communities that are adequately known, rare but not threatened or meet criteria for near threatened, or that have been recently removed from the threatened list. These communities require regular monitoring.							
	Conservation Dependent ecological communities							
P5	Ecological communities that are not threatened but are subject to a specific conservation program, the cessation of which would result in the community becoming threatened within five years.							



3.2 Field Assessment

Botanica conducted a reconnaissance flora and fauna survey covering an area of 1,816 ha. The survey was conducted in Autumn 2018 (20th May 2018), with the area traversed on foot and 4WD by two staff members.

3.2.1 Flora Assessment

Prior to the commencement of field work, aerial photography was inspected and obvious differences in the vegetation assemblages were identified. The different vegetation communities identified were then inspected during the field survey to assess their validity. A handheld GPS unit was used to record the coordinates of the boundaries between existing vegetation communities. At each sample point, the following information was recorded:

- GPS location;
- Photograph of vegetation;
- Dominant taxa for each stratum;
- All vascular taxa (including annual taxa);
- Landform classification;
- Vegetation condition rating;
- Collection and documentation of unknown plant specimens; and
- GPS location, photograph and collection of flora of conservation significance if encountered.

Unknown specimens collected during the survey were identified with the aid of samples housed at the BC Herbarium and WAHERB. Vegetation was classified in accordance with NVIS classifications.

3.2.2 Fauna Assessment

Vegetation and landform units identified during the flora assessment have been used to define broad fauna habitat types across the site. This information has been supplemented with observations made during the fauna assessment.

The main aim of the fauna habitat assessment was to determine if it was likely that any species of conservation significance would be utilising the areas that maybe impacted on as a consequence of development at the site. The habitat information obtained was also used to aid in finalising the overall potential fauna list.

As part of the desktop literature review, available information on the habitat requirements of the species of conservation significance listed as possibly occurring in the area was researched. During the field survey, the habitats within the study area were assessed and specific elements identified, if present, to determine the likelihood of listed threatened species utilising the area and its significance to them.

Opportunistic observations of fauna species were made during all field survey work which involved a series of transects across the study area during the day while searching microhabitats such as logs, rocks, leaf litter and observations of bird species with binoculars. Secondary evidence of a species presence such as tracks, scats, skeletal remains, foraging evidence or calls were also noted if observed/heard.



3.2.3 Personnel involved

Jim Williams - Environmental Consultant/ Director (Diploma of Horticulture)

Lauren Pick - Environmental Consultant (Bachelor of Science-Zoology/Conservation Biology)

Greg Harewood - Zoologist (Bachelor of Science-Zoology)

3.2.4 Scientific licences

Table 3-4: Scientific Licences of Botanica Staff coordinating the flora survey

Licensed staff	Permit Number	Valid Until
Jim Williams	SL012116	27-05-19
Lauren Pick	SL012117	27-05-19

3.3 Survey limitations and constraints

It is important to note that flora surveys will entail limitations notwithstanding careful planning and design. Potential limitations are listed in Table 3-5.

The conclusions presented in this report are based upon field data and environmental assessments and/or testing carried out over a limited period of time and are therefore merely indicative of the environmental condition of the site at the time of the field assessments. Also, it should be recognised that site conditions can change with time. Information not available at the time of this assessment which may subsequently become available may alter the conclusions presented.

Some species are reported as potentially occurring based on there being suitable habitat (quality and extent) within the survey area or immediately adjacent. The habitat requirements and ecology of many of the species known to occur in the wider area are however often not well understood or documented. It can therefore be difficult to exclude species from the potential list based on a lack of a specific habitats or microhabitats within the survey area. As a consequence of this limitation, the potential species list produced is most likely an overestimation of those species that actually utilise the survey area for some purpose.

In recognition of survey limitations, a precautionary approach has been adopted for this assessment. Any flora and fauna species that would possibly occur within the survey area (or immediately adjacent), as identified through ecological databases, publications, discussions with local experts/residents and the habitat knowledge of the author, has been listed as having the potential to occur.

Table 3-5: Limitations and constraints associated with the survey

Variable	Potential Impact on Survey	Details
Access problems	Not a constraint	The survey was conducted via 4WD and on foot. Numerous tracks were located within the survey area, providing ease of access.
Competency/ Experience	Not a constraint	The BC personnel that conducted the survey were regarded as suitably qualified and experienced. Coordinating Botanist/ Zoologist: Jim Williams, Lauren Pick & Greg Harewood Data Interpretation: Jim Williams, Lauren Pick & Greg Harewood.



Variable	Potential Impact on Survey	Details
Timing of survey, weather & season	Not a constraint	Fieldwork was completed within the EPA's recommended primary survey time periods (i.e., 6-8 weeks post wet season (March – June) for the Eremaean Province. As a result of high rainfall preceding the survey (February 2018), there were several annual species present.
Area disturbance	Minor constraint	The western edge of the survey area has been subject to disturbance from fire within the last 15 years. The area has also been disturbed from historical mining and exploration. Cattle grazing was also evident.
Survey Effort/ Extent	Not a constraint	Survey intensity was appropriate for the size/significance of the area with a reconnaissance survey completed to identify vegetation types/fauna habitats and conservation significant species/communities.
Availability of contextual information at a regional and local scale	Not a constraint	Threatened flora database searches provided by the DBCA were used to identify any potential locations of Threatened/Priority taxa. BoM, DWER, DPIRD, DBCA and DotEE databases were reviewed to obtain appropriate regional desktop information on the biophysical environment of the local region. Environmental assessments within the local region have been limited however BC was able to obtain information about the area from previous flora/fauna assessments conducted within the region which provided context on the local environment.
Completeness	Minor constraint	In the opinion of BC, the survey area was covered sufficiently in order to identify vegetation assemblages. Few of the plants during the survey were in flower, however annual species present. It is estimated that approximately 90% of the flora within the survey area were able to be fully identified. The vegetation types for this study were based on visual descriptions of locations in the field. The distribution of these vegetation communities/ fauna habitats outside the study area is not known, however vegetation types identified were categorised via comparison to vegetation distributions throughout WA specified in the NVIS Major Vegetation Groups (DotEE, 2017b).

4 Results

4.1 Desktop Assessment

4.1.1 Literature Review

Flora and fauna surveys, assessments and reviews have been undertaken in nearby areas in the past, though not all are publicly available and could not be referenced. The most significant of those available have been used as the primary reference material for the current assessment (Table 4-1).



Table 4-1: Previous surveys within the surrounding area

		Flora/Fauna of
Author and Year	Vegetation/Landforms/Fauna Habitats	Conservation Significance
Trudgen (1989)	A total of 33 vegetation units were identified comprising of 130 native plant species, across 27 families.	No Threatened Flora or Priority Flora.
	Vegetation surveys of the Laverton-Leonora study area were conducted from 1980-1982 and 1987-1992. Twelve landform units were recognized within the Laverton-Leonora Study Area.	
	The most extensive were identified as being Sandplains and Broad Valleys. Salt Lake Features, Calcareous Plains bordering salt lakes, and Undulating Plains. Small areas of Dunefields, Breakaways and Granite Exposures were scattered throughout the Study Areas	No Threatened Flora.
Hall, Newbey,	while Hills and Drainage Lines occur largely within Undulating Plains.	Four Priority Flora; Calytrix praecipua (P3), Eremophila
McKenzie, Keighery, Rolfe, & Youngson (1993)	The main vegetation communities identified by this early survey were low woodlands of <i>Acacia aneura</i> (Mulga). <i>Eucalyptus</i> taxa with an understorey of hummock grasses (<i>Triodia</i>) were dominant on deep sands. Tall and low shrublands occurred in limited areas,	annosocaulis (P3), Eremophila mirabilis (P2) and Philotheca tubiflora (P1).
	generally in association with salt lakes and dunes. Vascular flora identified comprised of 7 taxa of ferns and 777 taxa of flowering plants, including 303 taxa recorded from Wanjarri	One Migratory fauna species recorded; Common Sandpiper.
	Nature Reserve. Exhaustive floristic lists for 31 sample sites, representing most of the Study Areas surface lithologies. The survey recorded a combined total of 145 vertebrate species including the common sandpiper (Migratory).	
Armstrong (2001)	Paul Armstrong and Associates (Armstrong) were commissioned by LionOre Australia Pty Ltd to conduct a Threatened and Priority flora search, and a vegetation and flora survey of the proposed Thunderbox gold mine. The survey was conducted over two, three days inspections, between 1st to the 3rd of September 2000 and 5th to the 7th February 2001. Six vegetation communities were encountered during the survey. These vegetation groups were: 1. Vegetation of the flats; 2. Vegetation of the uplands; 3. Vegetation of the Spinifex sandplain; 5. Vegetation of the Spinifex sandplain; 5. Vegetation of the sand ridge; and 6. Vegetation of the pavements. These communities were represented by a total of 39 Families, 78 Genera and 149 taxa were recorded within the survey area.	Sauropus sp. Woolgorong (M. Officer s.n. 10/8/94) (P3)
Armstrong (2004)	Armstrong were commissioned by LionOre Australia Pty Ltd to conduct a Threatened and Priority flora search, and a vegetation and flora survey at proposed Waterloo prospect of the Wildara exploration project. The survey was conducted from the 10 th to the 12 th March 2004. Waterloo is located approximately 40km southeast of Leinster, and approximately 75km north-north-west of Leonora. Three vegetation communities were encountered during the survey. These vegetation groups were: 1. Acacia aneura dominated vegetation of the plains; 2. Acacia ramulosa dominated vegetation of the plains; and 3. Vegetation of the drainage lines.	Sauropus sp. Woolgorong (M. Officer s.n. 10/8/94) (P3)
Biota (2004)	Biota were commissioned by LionOre Australia Pty Ltd to provide a	No Threatened or



	Connaissance Flora & Fauna Survey	
Author and Year	Vegetation/Landforms/Fauna Habitats	Flora/Fauna of Conservation Significance
	Preliminary assessment of any potential fauna issues associated with a proposal to extend its existing Thunderbox Mine to access the Waterloo and Amorac ore deposits. The site inspection revealed that there were three primary habitats for terrestrial fauna located within potential box cut sites and the proposed corridors. The broad habitat types were: 1: Rocky Ridges 2: Spinifex Sandplains 3: Mulga flats.	Priority Fauna recorded.
	The survey recorded a combined total of 58 vertebrate fauna species from the area of the proposed extension. No stygofauna were detected.	
Outback Ecology (2008a)	A total of 46 plant taxa (including subspecies and varieties) from 14 families and 19 genera were identified within the survey area. Dominant families included Mimosaceae (12 species), Poaceae (five species) and Myoporaceae (seven species). The most widespread species across the survey area included <i>Acacia aneura</i> variants, <i>Triodia basedowii</i> and <i>Eragrostis eriopoda</i> .	No Threatened Flora or Priority Flora.
Outback Ecology (2008b)	An estimated population of 4,500 plants of <i>Eremophila pungens</i> were identified north of the Venus Project, for which 774 plants are required to be cleared for the formation of the Venus Pit.	One Priority Flora; Eremophila pungens (P4)
Terrestrial Ecosystems (2011).	Terrestrial Ecosystems carried out a Level 2 fauna survey in the vicinity of the Granny Deeps Mine near Laverton. The survey recorded a combined total of 101 vertebrate species.	One Priority fauna species recorded; long-tailed dunnart (Priority 4).
BC (2014)	BC was commissioned by Saracen to conduct a Level 1 flora and vegetation survey of the Thunderbox to Bannockburn Project area. The fieldwork was conducted from the 16 th to the 18 th June 2014 and encompassed an area of 5,543 hectares. Eighteen broad vegetation communities were identified within the project area. These communities were represented by a total 32 Families, 74 Genera and 136 Taxa (including sub-species and variants).	No Threatened Flora or Priority Flora. ³
Harewood (2015)	Greg Harewood was commissioned by Bullseye Mining Ltd to carry out a Level 1 fauna assessment of their Laverton Gold Project Area. The survey recorded a combined total of 86 vertebrate species.	No Threatened Fauna or Priority Fauna.
Engenium (2015)	Engenium was commissioned by Toro Energy Ltd to carry out a three-phase detailed fauna survey of their Lake Maitland Project Area. A total of 24 (18 native, six introduced) mammal, 94 bird, 53 reptile and three amphibian fauna species were recorded across the three phases of field survey.	One Specially Protected and one Priority fauna species recorded; peregrine falcon (Schedule 7) and the Brush-tailed Mulgara (Priority 4).
Botanica (2016)	Botanica Consulting were commissioned in 2016 to conduct a Level 1 flora and fauna survey of the Julius Project. A total of 17 families, 33 genera and 59 taxa were identified across two major vegetation groups.	No Threatened Flora or Priority Flora ³

 $^{^3}$ Calytrix uncinata was identified which at the time of reporting was listed as Priority 3 Flora; however, this taxon is no longer listed as Priority Flora.



Author and Year	Vegetation/Landforms/Fauna Habitats	Flora/Fauna of Conservation Significance
	A total of 24 mammals, 100 birds, 85 reptiles and eight frog species were recorded.	

4.1.2 Flora of Conservation Significance

The results of the literature review, combined search of the DBCA's Flora of Conservation Significance databases (DBCA, 2018b) and DotEE protected matters search recorded no Threatened Flora or Priority Flora within the survey area. No Threatened Flora and a total of seven Priority Flora taxa were listed on the databases as occurring within a 20km radius of the survey area (map of flora locations provided in Appendix 1). These taxa were assessed and ranked for their likelihood of occurrence within the survey area (Table 4-2).

- . The rankings and criteria used were:
 - Unlikely: Area is outside of the currently documented distribution for the species/no suitable habitat (type, quality and extent) was identified as being present during the field/desktop assessment.
 - Possible: Area is within the known distribution of the species in question and habitat of at least marginal quality was identified as being present during the field/desktop assessment, supported in some cases by recent records being documented from within or near the area.
 - Known to Occur: The species in question was positively identified as being present during current or previous field surveys.

Table 4-2: Likelihood of occurrence for Flora of Conservation Significance within the survey area

Taxon Conservation Code		Description (WAHERB, 2018)	Likelihood of Occurrence
Austroparmelina macrospora	P3	Lichen. Contains atranorin (minor), chloratranorin (major), <u>+</u> scabrosin 4,4'-diacetate (trace) (photo at W.A. herbarium)	Unlikely
Eremophila pungens	P4	Erect, viscid shrub, 0.5-1.5 m high. Fl purple- violet, Jun to Aug, Sandy loam, clayey sand over laterite, plains, ridges, breakaways	Possible
Euryomyrtus inflata	P3	Shrub, 0.3 – 0.7 m high, leaves dull green, fruits erect, FI white-pink, Jun-Jul. Deep red sand, Flat plain.	Unlikely
Grevillea inconspicua	P4	Intricately branched, spreading shrub, 0.6-2 m high. Fl. white/pink-white, Jun to Aug. Loam, gravel. Along drainage lines on rocky outcrops, creeklines.	Unlikely
Hemigenia exilis	P4	Erect, multi-stemmed shrub, 0.5–2 m high. Fl. blue, purple, white, Apr/Sep–Nov. Laterite. Breakaways, slopes.	Possible



Taxon	Taxon Conservation Description (WAHERB, 2018)		Likelihood of Occurrence	
Olearia mucronata P3		Densely branched, unpleasantly aromatic shrub, 0.6–1 m high. Fl. white, yellow, Aug–Jan. Schistose hills, along drainage channels	Unlikely	
Stenanthemum mediale P1		Erect shrub, ca 0.35 m high, leaves entire. Fl. Apr–Aug. Red clayey sand.	Unlikely	

4.1.3 Fauna of Conservation Significance

Fauna of conservation significance identified during the literature review as previously being recorded in the general area were assessed and ranked for their likelihood of occurrence within the survey area itself (Table 4-2). The rankings and criteria used were:

- Would Not Occur: There is no suitable habitat for the species in the survey area and/or there is
 no documented record of the species in the general area since records have been kept and/or
 the species is generally accepted as being locally/regionally extinct (supported by a lack of
 recent records).
 - Locally Extinct: Populations no longer occur within a small part of the species natural range, in this case within 10 or 20km of the survey area. Populations do however persist outside of this area.
 - Regionally Extinct: Populations no longer occur in a large part of the species natural range, in this case within the northern goldfields region. Populations do however persist outside of this area.
- Unlikely to Occur: The survey area is outside of the currently documented distribution for the species in question, or no suitable habitat (type, quality and extent) was identified as being present during the field assessment. Individuals of some species may occur occasionally as vagrants/transients especially if suitable habitat is located nearby but the site itself would not support a population or part population of the species
- Possibly Occurs: Survey area is within the known distribution of the species in question and habitat of at least marginal quality was identified as likely to be present during the field survey and literature review, supported in some cases by recent records being documented in literature from within or near the survey area. In some cases, while a species may be classified as possibly being present at times, habitat may be marginal (e.g. poor quality, fragmented, limited in extent) and therefore the frequency of occurrence and/or population levels may be low.
- Known to Occur: The species in question has been positively identified as being present (for sedentary species) or as using the survey area as habitat for some other purpose (for non-sedentary/mobile species) during field surveys within or near the survey area. This information may have been obtained by direct observation of individuals or by way of secondary evidence (e.g. tracks, foraging debris, scats). In some cases, while a species may be classified as known to occur, habitat may be marginal (e.g. poor quality, fragmented, limited in extent) and therefore the frequency of occurrence and/or population levels may be low.



Table 4-3: Likelihood of Occurrence – Fauna Species of Conservation Significance

	Conservation Status		Potential Habitats Within Survey Area					
Species	EPBC Act	WC Act	DBCA Priority	Foraging Habitat	Breeding Habitat	Total Extent (ha)	Likelihood of Occurrence/Degree of Impact	
Malleefowl Leipoa ocellata	VU	S3	-	Clay-Loam Plains/ Sandy Loam Plains/ Rocky Hillslopes	None Identified	1,200 ha (66% of total area).	Unlikely to Occur. Breeding habitat absent. No recent, nearby records. Very occasional transients only/No impact anticipated.	
Peregrine Falcon Falco peregrinus	9 - \$/ -		-	Air space above all habitats.	Mine Pit walls	1,816 ha (100% of total area).	Possibly Occurs but probably only rarely. Unlikely to breed in the area/Negligible impact anticipated.	
Migratory Shorebirds (Various species)	Mig	S5	-	Flooded mine void None Identified		<1 ha (0.02% of total area).	Unlikely to Occur. Very occasional vagrants only. Habitat very marginal and unsuitable for some species No impact anticipated.	
Grey Wagtail Motacilla cinerea	Mig	S5	-	None Identified		0 ha	Would Not Occur. Never recorded in goldfields region/No impact anticipated.	
Yellow Wagtail Motacilla flava	Mig	S 5	-	None Identified		0 ha	Would Not Occur. Never recorded in goldfields region/No impact anticipated.	
Oriental Plover Charadis veredus	Mig	S 5	-	Nor	ne	0 ha	Unlikely. Outside normal range. No previous records.	
Night Parrot Pezoporus occidentalis	EN	S1	-	Clay-Loam Plains/ Sandy Loam Plains None Identified (with <i>Triodia</i>)		1,164 ha (64% of total area).	Unlikely to Occur. No recent records nearby and possibly locally extinct. No impact anticipated.	
Princess Parrot Polytelis alexandrae	VU	-	P4	Clay-Loam Plains/ Sandy Loam Plains/ Rocky Hillslopes		1,200 ha (66% of total area).	Unlikely to Occur. Rarely recorded this far west and no recent records nearby/No impact anticipated.	
Brush-tailed Mulgara Dasycercus blythi	-	-	P4	Clay-Loam Plains/ Sandy Loam Plains		1,164 ha (64% of total area).	Possibly Occurs though habitat in some areas appears marginal and limited in extent. Favoured habitat (sand plains) absent. No significant impact anticipated.	



The current status of some species on site and/or in the general area is difficult to determine, however, based on the habitats present and, in some cases, direct observations or recent nearby records, the following species of conservation significance can be regarded as possibly utilising the survey area for some purpose at times, these being:

• Peregrine Falcon Falco peregrinus – S7 (WC Act)

The species potentially utilises some sections of the survey area as part of a much larger home range, though records in this area are rare and therefore it is likely to be present occasionally. No potential nest sites observed. No significant impact likely.

Brush-tailed Mulgara Dasycercus blythi – P4 (DBCA Priority Species)

This species preferred habitat (sand plains) is absent though it may occur on clay-loam and sand-loam plains. The actual status of this species in the survey area is difficult to determine though it has been recorded at Lake Maitland (Engenium (2015). The proposal will result in the loss of some potential habitat but it is unlikely to have a significant impact on the species status in the wider area.

It should be noted that while habitats onsite for one or more of the species listed above are considered possibly suitable, some or all may be marginal in extent/quality and therefore the fauna species considered as possibly occurring may in fact only visit the area for short periods as infrequent vagrants.

A number of other species of conservation significance, while possibly present in the general area and/or the Murchison region are not listed as potential species due to the survey area being outside of their currently recognised range, a lack of suitable habitat or known/very likely local or regional extinction (and no subsequent recruitment from adjoining areas).



4.2 Field Assessment

4.2.1 Vegetation Types

Five vegetation types were identified within the survey area. These vegetation types were identified within three landform types and comprised of three major vegetation groups according to the NVIS, Major Vegetation Group (MVG) definition (Table 4-4). These vegetation types were represented by a total of 17 Families, 36 Genera and 102 Taxa as listed in Appendix 2. A map showing the vegetation types present in the survey area is provided in Figure 4-1.

Table 4-4: Summary of vegetation types within the survey area

Landform	Major Vegetation Vegetation Vegetation Typ		Vegetation Type	Area (ha)	Area (%)
Clay-Loam Plain	Acacia Forests and Woodland (MVG 6)	CLP-AFW1	Low woodland of Acacia incurvaneura/ A. caesaneura over low scrub of Eremophila forrestii subsp. forrestii/E. margarethae and low hummock/tussock grassland of Triodia desertorum/ Eriachne mucronata/ Eragrostis eriopoda on clay-loam plain	556	30.6
Sandy-	Acacia Forests and Woodland (MVG 6)	SLP-AFW1	Low woodland of Acacia caesaneura/ A. incurvaneura over mid shrubland of Senna artemisioides subsp. filifolia and low hummock grassland of Triodia desertorum on sand-loam plain	464	25.6
Loam Plain	Mallee Woodlands and Shrublands (MVG14)	SLP-MWS1	Sparse mallee shrubland of Eucalyptus youngiana over low open shrubland of Acacia ayersiana and low hummock/tussock grassland of Triodia desertorum/Eragrostis eriopoda on sand-loam plain	143	7.9
Pooley	Acacia Open Woodlands (MVG13)	RH-AOW1	Low woodland of <i>Acacia incurvaneura</i> over mid open chenopod shrubland of <i>Maireana convexa</i> and low open tussock grassland of <i>Eriachne mucronata/ Eragrostis eriopoda</i> on rocky hillslope	10	0.6
Rocky Hillslope	Acacia Forests and Woodland (MVG 6)	RH-AFW1	Low woodland of Acacia incurvaneura/ A. pruniocarpa over mid sparse shrubland of Senna artemisioides subsp. helmsii/Scaevola spinescens and low sparse shrubland of Ptilotus obovatus/Maireana georgei on rocky hillslope	26	1.4
NA	NA NA CV Cleared Vegetation				
Total					



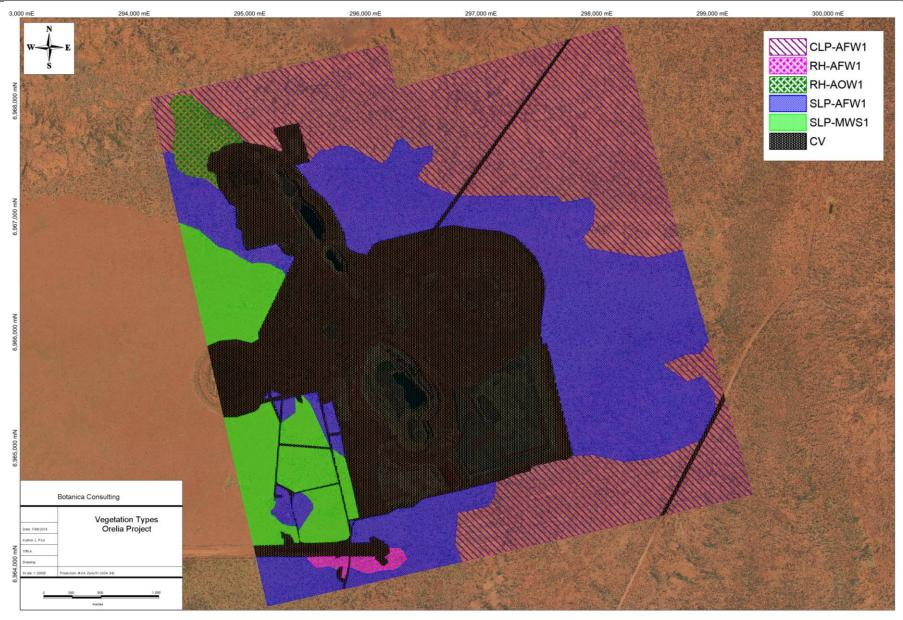


Figure 4-1: Vegetation types within the survey area



Clay Loam Plains: Acacia Forests and Woodlands

4.2.1.1 Low woodland of Acacia incurvaneura/ A. caesaneura over low scrub of Eremophila forrestii subsp. forrestii/E. margarethae and low hummock/tussock grassland of Triodia desertorum/ Eriachne mucronata/ Eragrostis eriopoda on clay-loam plain (CLP-AFW1)

The total flora recorded within this vegetation type was represented by a total of 16 Families, 31 Genera and 72 Taxa (Plate 4-1). Dominant taxa are shown in Table 4-5. According to the NVIS, this vegetation community is best represented by the MVG 6-Acacia Forests and Woodlands (DotEE, 2017b).

Table 4-5: Vegetation assemblage for Low woodland of *Acacia incurvaneura/ A. caesaneura* over low scrub of *Eremophila forrestii* subsp. *forrestii/E. margarethae* and low hummock/tussock grassland of *Triodia desertorum/ Eriachne mucronata/ Eragrostis eriopoda* on clay-loam plain (CLP-AFW1)

Life Form/Height Class	Canopy Cover	Dominant taxa present
Tree 3-10m	30-70%	Acacia incurvaneura Acacia caesaneura
Shrub 1-2m	5–10%	Eremophila forrestii subsp. forrestii Eremophila margarethae
Hummock Grass <1m	30-70%	Triodia desertorum
Tussock Grass <1m	30-70%	Eriachne mucronata Eragrostis eriopoda



Plate 4-1: Low woodland of Acacia incurvaneura/ A. caesaneura over low scrub of Eremophila forrestii subsp. forrestii/E. margarethae and low hummock/tussock grassland of Triodia desertorum/ Eriachne mucronata/ Eragrostis eriopoda on clay-loam plain (CLP-AFW1)



Sandy Loam Plain: Acacia Forests and Woodlands

4.2.1.2 Low woodland of *Acacia caesaneura/ A. incurvaneura* over mid shrubland of *Senna artemisioides* subsp. *filifolia* and low hummock grassland of *Triodia desertorum* on sand-loam plain (SLP-AFW1)

The total flora recorded within this vegetation type was represented by a total of 14 Families, 23 Genera and 51 Taxa (Plate 4-2). Dominant taxa are shown in Table 4-6. According to the NVIS, this vegetation community is best represented by the MVG 6-Acacia Forests and Woodlands (DotEE, 2017b).

Table 4-6: Vegetation assemblage for Low woodland of *Acacia caesaneura/ A. incurvaneura* over mid shrubland of *Senna artemisioides* subsp. *filifolia* and low hummock grassland of *Triodia desertorum* on sand-loam plain (SLP-AFW1)

Life Form/Height Class	Canopy Cover	Dominant taxa present
Tree <10m	10-30%	Acacia incurvaneura Acacia caesaneura
Shrub 1-2m	5-10%	Senna artemisioides subsp. filifolia
Hummock Grass <1m	30-70%	Triodia desertorum



Plate 4-2: Low woodland of *Acacia caesaneura/ A. incurvaneura* over mid shrubland of *Senna artemisioides* subsp. *filifolia* and low hummock grassland of *Triodia desertorum* on sand-loam plain (SLP-AFW1)



Sandy Loam Plains: Mallee Woodlands and Shrublands

4.2.1.3 Sparse mallee shrubland of *Eucalyptus youngiana* over low open shrubland of *Acacia ayersiana* and low hummock/tussock grassland of *Triodia desertorum/Eragrostis eriopoda* on sand-loam plain (SLP-MWS1)

The total flora recorded within this vegetation type was represented by a total of 7 Families, 13 Genera and 24 Taxa (Plate 4-3). Dominant taxa are shown in Table 4-7. According to the NVIS, this vegetation community is best represented by the MVG 14 – Mallee Woodlands and Shrublands (DotEE, 2017b).

Table 4-7: Vegetation assemblage for Sparse mallee shrubland of *Eucalyptus youngiana* over low open shrubland of *Acacia ayersiana* and low hummock/tussock grassland of *Triodia desertorum/Eragrostis eriopoda* on sand-loam plain (SLP-MWS1)

Life Form/Height Class	Canopy Cover	Dominant taxa present	
Shrub Mallee 3-10m	5-10%	Eucalyptus youngiana	
Shrub 1-2m	5-10% Acacia ayersiana		
Hummock Grass <1m	30-70%	Triodia desertorum	
Tussock Grass <1m	30-70%	Eragrostis eriopoda	



Plate 4-3: Sparse mallee shrubland of *Eucalyptus youngiana* over low open shrubland of *Acacia* ayersiana and low hummock/tussock grassland of *Triodia desertorum/Eragrostis eriopoda* on sandloam plain (SLP-MWS1)



Rocky Hillslope: Acacia Forest and Woodlands

4.2.1.4 Low woodland of *Acacia incurvaneura* over mid open chenopod shrubland of *Maireana convexa* and low open tussock grassland of *Eriachne mucronata/Eragrostis eriopoda* on rocky hillslope (RH-AFW1)

The total flora recorded within this vegetation type was represented by a total of 6 Families, 6 Genera and 7 Taxa (Plate 4-4). Dominant taxa are shown in Table 4-8. According to the NVIS, this vegetation community is best represented by the MVG 6 - Acacia Forests and Woodlands (DotEE, 2017b).

Table 4-8: Vegetation assemblage for Low woodland of *Acacia incurvaneura* over mid open chenopod shrubland of *Maireana convexa* and low open tussock grassland of *Eriachne mucronata/ Eragrostis* eriopoda on rocky hillslope (RH-AFW1)

Life Form/Height Class	Canopy Cover	Dominant taxa present
Tree 3-10m	10-30%	Acacia incurvaneura
Chenopod Shrub 1-2m	10-30%	Maireana convexa
Hummock Grassland <1m	30-70%	Eriachne mucronata Eragrostis eriopoda



Plate 4-4: Low woodland of *Acacia incurvaneura* over mid open chenopod shrubland of *Maireana convexa* and low open tussock grassland of *Eriachne mucronata/ Eragrostis eriopoda* on rocky hillslope (RH-AFW1)



Rocky Hill: Acacia Open Woodlands

4.2.1.5 Low woodland of *Acacia incurvaneura/ A. pruniocarpa* over mid sparse shrubland of *Senna artemisioides* subsp. *helmsii/Scaevola spinescens* and low sparse shrubland of *Ptilotus obovatus/Maireana georgei* on rocky hillslope (RH-AOW1)

The total flora recorded within this vegetation type was represented by a total of 11 Families, 17 Genera and 45 Taxa (Plate 4-5). Dominant taxa are shown in Table 4-9. According to the NVIS, this vegetation community is best represented by the MVG 5 -Acacia Open Woodlands (DotEE, 2017b).

Table 4-9: Vegetation assemblage for Low woodland of *Acacia incurvaneura/ A. pruniocarpa* over mid sparse shrubland of *Senna artemisioides* subsp. *helmsii/Scaevola spinescens* and low sparse shrubland of *Ptilotus obovatus/Maireana georgei* on rocky hillslope (RH-AOW1)

Life Form/Height Class	Canopy Cover	Dominant taxa present
Tree 3-10m	10-30%	Acacia pruinocarpa Acacia incurvaneura
Shrub 1-2m	5-10%	Senna artemisioides subsp. helmsii Scaevola spinescens
Shrub <1m	5-10%	Ptilotus obovatus Maireana georgei



Plate 4-5: Low woodland of Acacia incurvaneura/ A. pruniocarpa over mid sparse shrubland of Senna artemisioides subsp. helmsii/Scaevola spinescens and low sparse shrubland of Ptilotus obovatus/Maireana georgei on rocky hillslope (RH-AOW1)



4.2.2 Vegetation Condition

Based on the vegetation condition rating scale adapted from Keighery, 1994 and Trudgen, 1988 (Appendix 3), the five vegetation types were rated as 'good' (Table 4-13). 'Good' condition depicts that vegetation structure has been altered by obvious more obvious signs of damage caused by human activity since European settlement, including some obvious impact on the vegetation structure such as that caused by low levels of grazing or slightly aggressive weeds. Approximately 618 ha of the survey area (34% of the survey area) has been previously cleared for mining development including Waste Rock Landforms, Open Pits and various site infrastructure/transport corridors.

4.2.3 Fauna Habitat

The broad scale terrestrial fauna habitats within the survey area presented below are based on vegetation and associated landforms identified during the flora and vegetation assessment. The extent of the identified fauna habitats and a summary description of each are provided in Table 4-10 below.

Table 4-10: Main Terrestrial Fauna Habitats within the survey area

Fauna Habitat Description	Example Image
Clay-Loam Plains Acacia Forests and Woodlands (approximate area = 556 ha; 30.6%).	
Sand-Loam Plain Acacia Forests and Woodlands Mallee Woodlands and Shrublands (approximate area = 607 ha; 33.4%).	



Fauna Habitat Description	Example Image
Rocky Hillslopes: Acacia Forests and Woodlands Acacia Open Woodlands (approximate area = 36 ha; 2.0%).	
Existing Disturbed Areas (including WRLs, Open Pits). (approximate area = 617 ha; 34%).	

A list of expected vertebrate fauna species likely to occur in the survey area was compiled from information obtained during the literature review and is presented in Appendix 4. The results of some previous fauna surveys carried out in the general area are also summarised in this species listing as are the DBCA NatureMap database search results.

Table 4-11 summarises the numbers of potential species based on vertebrate class considered likely to be present in the general vicinity of the survey area based on the complete list held Appendix 4.

Not all species listed in existing databases and publications as potentially occurring within the region (i.e. *EPBC Act* Threatened Fauna and Migratory species lists, DBCA NatureMap Fauna Database and various publications) are considered likely to be present within the survey area. The list of potential fauna takes into consideration that firstly the species in question is not known to be locally/regionally extinct and secondly that suitable habitat for each species, as identified during the habitat assessment, is present within the survey area, though compiling an accurate list has limitations (see **Section 3.3 Survey limitations and constraints**).



Table 4-11: Summary of Potential Vertebrate Fauna Species

Group	Total number of potential species	Potential number of specially protected species	Potential number of migratory species	Potential number of priority species
Amphibians	9	0	0	0
Reptiles	87	0	0	0
Birds	Birds 104		0	0
Non-Volant Mammals	25 ⁹	0	0	1
Volant Mammals (Bats)	8	0	0	0
Total	234 ⁹	1	0	1

Superscript = number of introduced species included in the total. Note: Where a species state and federal conservation status is different, the highest category is used.

Despite the omission of some species it should be noted that the list provided is still very likely an over estimation of the fauna species utilising the survey area (either on a regular or infrequent basis) as a result of the precautionary approach adopted for the assessment. At any one time only, a subset of the listed potential species is likely to be present within the bounds of the study area.

4.2.4 Introduced Species

No introduced species were recorded during the survey. According to NatureMap and Protected Matters database results (DBCA, 2018a; DotEE, 2018a), two introduced flora species potentially occur within the area; *Carrichtera annua* Wards Weed) and *Cenchrus ciliaris* (Buffel Grass). No introduced fauna were observed during the survey however seven introduced fauna species potentially occur within the area including donkeys, camels, goats, feral cats, mice, rabbits and foxes (DBCA, 2018a; DotEE, 2018a).

4.2.5 Flora of Conservation Significance

According to the EPA *Environmental Factor Guideline for Flora and Vegetation* (EPA, 2016b) flora of conservation significance includes:

- Flora being identified as threatened or priority species
- Locally endemic flora or flora associated with a restricted habitat type (e.g. surface water or groundwater dependent ecosystems)
- New species or anomalous features that indicate a potential new species
- Flora representative of the range of a species (particularly, at the extremes of range, recently discovered range extensions, or isolated outliers of the main range)
- Unusual species, including restricted subspecies, varieties or naturally occurring hybrids
- Flora with relictual status, being representative of taxonomic groups that no longer occur widely in the broader landscape.

No flora of conservation significance were identified within the survey area. A map showing regional Threatened and Priority Flora known records in relation to the survey area is provided in Appendix 1.



4.2.6 Fauna of Conservation Significance

According to the EPA *Environmental Factor Guideline for Terrestrial Fauna* (EPA, 2016d) fauna of conservation significance includes:

- Fauna being identified as a threatened or priority species
- Fauna species with restricted distribution
- Fauna subject to a high degree of historical impact from threatening processes
- Fauna providing an important function required to maintain the ecological integrity of a significant ecosystem.

No fauna of conservation significance was identified within the survey area.

4.2.7 Vegetation of Conservation Significance

According to the EPA *Environmental Factor Guideline for Flora and Vegetation* (EPA, 2016b) vegetation of conservation significance includes:

- Vegetation being identified as threatened or priority ecological communities
- Vegetation with restricted distribution
- Vegetation subject to a high degree of historical impact from threatening processes
- Vegetation which provides a role as a refuge
- Vegetation providing an important function required to maintain ecological integrity of a significant ecosystem.

No vegetation of conservation significance was identified within the survey area.

4.2.8 Matters of National Environmental Significance

None of the following matters of national environmental significance as defined by the Commonwealth EPBC Act were identified within the survey area:

- world heritage properties
- national heritage places
- wetlands of international importance (often called 'Ramsar' wetlands after the international treaty under which such wetlands are listed)
- nationally threatened species and ecological communities
- Commonwealth marine areas
- the Great Barrier Reef Marine Park
- nuclear actions (including uranium mining) a water resource, in relation to coal seam gas development and large coal mining development.

4.2.9 Matters of State Environmental Significance

There are no wetlands of national importance (ANCA Wetlands) or conservation category wetlands within the survey area. The survey area does not contain any TEC as listed under the WC Act or EP Act. No Threatened taxa listed under the WC Act were recorded within the survey area. The survey area does not contain any ESA or Schedule 1 Areas listed under the EP Act. No DBCA managed lands are located within the survey area. The closest conservation reserve is the Wanjarri Nature Reserve, which is located approximately 6.5 km west of the survey area.

A map showing areas of conservation significance in relation to the survey area is provided in Appendix 1.



4.3 Native Vegetation Clearing Principles

Based on the outcomes from the survey undertaken, as presented in this report, Botanica provides the following comments regarding the native vegetation clearing principles listed under Schedule 5 of the EP Act (Table 4-12).

Table 4-12: Assessment of development within the survey area against native vegetation clearing principles

Letter	Principle	principles	
	regetation should not be	Assessment	Outcome
(a)	comprises a high level of biological diversity.	Vegetation identified within the Project area is not considered to be of high biological diversity and is well represented in the local area.	Clearing is unlikely to be at variance to this principle
(b)	comprises the whole or part of, or is necessary for the maintenance of, a significant habitat for fauna indigenous to WA.	No significant fauna habitat identified within the project area. Fauna habitats are well represented outside of the survey area.	Clearing is unlikely to be at variance to this principle
(c)	includes, or is necessary for the continued existence of rare flora.	No Threatened Flora taxa, pursuant to subsection (2) of section 23F of the WC Act 1950 and the EPBC Act 1999 were identified within the Project area.	Clearing is unlikely to be at variance to this principle
(d)	comprises the whole or part of or is necessary for the maintenance of a threatened ecological community (TEC).	No TEC listed under State and Commonwealth legislation occur within the Project area.	Clearing is unlikely to be at variance to this principle
(e)	is significant as a remnant of native vegetation in an area that has been extensively cleared	The Project area occurs within the pre-European Beard vegetation associations Wiluna 18 and Wiluna 107 which retain >99% of the original pre-European vegetation extent.	Clearing is unlikely to be at variance to this principle
(f)	is growing, in, or in association with, an environment associated with a watercourse or wetland	According to the Geoscience Australia database (2001), there are no defined drainage lines or inland waters (lakes/ playas) within the Project area. No riparian vegetation was identified within the Project area.	Clearing is unlikely to be at variance to this principle
(g)	Native vegetation should not be cleared if the clearing of the vegetation is likely to cause appreciable land degradation.	The Project area occurs within the pre-European Beard vegetation associations Wiluna 18 and Wiluna 107 which retain >99% of the original pre-European vegetation extent. Clearing within these vegetation associations is not likely to lead to land degradation issues such as salinity, water logging or acidic soils.	Clearing is unlikely to be at variance to this principle
(h)	Native vegetation should not be cleared if the clearing of the vegetation is likely to have an impact on the environmental values of any adjacent or nearby conservation area.	The survey area is not located within any current or proposed Conservation Reserves managed by DBCA and listed by the EPA.	Clearing is unlikely to be at variance to this principle
(i)	Native vegetation should not be cleared if the clearing of the vegetation is likely to cause deterioration in the quality of surface or underground water.	According to the Geoscience Australia database (2001), there are no defined drainage lines or inland waters (lakes/ playas) within the Project area. No riparian vegetation was identified within the Project area. Most rainfall is lost by evaporation or surface runoff. Only a small portion infiltrates the soil and	Clearing is unlikely to be at variance to this principle



Letter	Principle			
Native v	regetation should not be fit:	Assessment	Outcome	
		recharges the groundwater.		
(j)	Native vegetation should not be cleared if clearing the vegetation is likely to cause, or exacerbate, the incidence of flooding	Rainfall is unreliable and highly variable with an average rainfall of 200mm and an evaporation rate of 2461mm. The region is not prone to flooding and does not contain riparian vegetation.	Clearing is unlikely to be at variance to this principle	



5 **Summary**

Five vegetation types were identified within the survey area. These vegetation types were located within three different landform types and comprised of three major vegetation groups, which were represented by a total of 17 Families, 36 Genera and 102 Taxa. The broad scale terrestrial fauna habitats within the survey area have been identified as comprising a mosaic of clay-loam plain, rocky hillslopes and sand-loam plain.

Results of the literature review identified 33 mammals (including eight bat species), 104 birds, 87 reptiles and nine frog species that have previously been recorded in the general area, some of which have the potential to occur, subject to the identified habitats being suitable.

No Threatened Flora, Threatened Fauna, Migratory Fauna or TEC as listed under the WC Act or Commonwealth EPBC Act 1999 were identified within the survey area. No Priority Flora or Fauna as listed by DBCA were recorded within the survey area.

A review of the EPBC Act threatened fauna list, DBCA's Threatened Fauna Database and Priority List, unpublished reports and scientific publications identified a number of specially protected, migratory or priority fauna species as having been previously recorded or as being potentially present in the general vicinity of the survey area. However, no fauna of conservation significance is likely to be significantly impacted on by the proposed development. This conclusion is primarily based on the lack of suitable habitats, the known local extinction of some species, the relatively small size of the impact footprint and the extensive habitat connectivity with adjoining areas. Impacts on fauna and fauna habitat are therefore anticipated to be localised, small/negligible and as a consequence manageable.

No PECs were identified within the survey area. The survey area does not contain any world or national heritage places and does not occur within a Bush Forever site. There are no wetlands of international importance (Ramsar Wetlands), national importance (ANCA Wetlands) or conservation category wetlands within the survey area.

The survey area does not contain any ESA or Schedule 1 Areas listed under the EP Act. The survey is not located within DBCA managed land. The closest conservation reserve is the Wanjarri Nature Reserve, which is located approximately 6.5 km west of the survey area.

All vegetation types were rated as in 'good condition'. No introduced taxa were identified within the survey area.

5.1 Recommendations

 Implement weed management/ vehicle hygiene procedures during clearing/ site access to prevent introduction/spread of invasive species.



6 **Bibliography**

Animal Plant Mineral (2015), Vegetation Clearing Permit Application, Matilda Gold Project, Support Information for Matilda Mine Site Native Vegetation Clearing (Purpose) Permit Application, October 2015.

Armstrong, (2001), Rare Flora Search, and Vegetation and Flora Survey on the Exploration and Mine Lease of Thunderbox, Paul Armstrong and Associates.

Armstrong, (2004), Rare Flora Search and Vegetation Survey at Waterloo Prospect, Paul Armstrong and Associates.

Anstis, M. (2013), *Tadpoles and Frogs of Australia*. New Holland Publishers, Sydney.

Aplin, K. P. and Smith, L.A. (2001), *Checklist of the frogs and reptiles of Western Australia*, Records of the Western Australian Museum Supplement No. 63, 51-74.

ASRIS (2014), Atlas of Australian Soils Database. Australian Soil Resource Information System

Australian Government (2018), National Map. Australian Government.

Barrett, G., Silcocks, A., Barry, S., Cunningham, R. and Poulter, R. (2003), *The New Atlas of Australian Birds*. Royal Australasian Ornithologists Union, Victoria.

Beard, J.S., (1990), Plant Life of Western Australia, Kangaroo Press Pty Ltd, NSW.

Biota Environmental Sciences (2004). Waterloo and Amorac Extension Fauna Site Inspection. Unpublished report for LionOre.

BoM, (2018), Wiluna weather station (#13012) Rainfall Data 1995-2018, Bureau of Meteorology.

Botanica Consulting (2014), Level 1 Flora and Vegetation Survey of the Thunderbox to Bannockburn Project.

Botanica Consulting (2016), Level 1 Flora and Fauna Survey Julius Project, Prepared for Echo Resources Limited

Bush, B., Maryan, B., Browne-Cooper, R. & Robinson, D. (2007), *Reptiles and Frogs in the Bush: Southwestern Australia*. UWA Press. Nedlands.

Christidis, L. and Boles, W.E. (2008), *Systematics and Taxonomy of Australian Birds*. CSIRO Publishing, Melbourne

Churchill, S. (2008), Australian Bats. Second Edition, Allen & Unwin.

Cogger, H.G. (2014), Reptiles and Amphibians of Australia. 7th Edition. CSIRO Publishing.

Curry, P.J., Payne, A.L., Leighton, K.A., Hennig, P. and Blood, D.A. (1994) *Technical Bulletin: An inventory and condition survey of the Murchison River catchment, Western Australia (No. 84).* Department of Agriculture WA.

Cowan, M. (2001), A Biodiversity Audit of Western Australia's 53 Biogeographical Region in 2001-Eastern Murchison (MUR1 –Eastern Murchison subregion), Department of Conservation and Land Management.

DAFWA (2011), Pre-European Vegetation - Western Australia (NVIS Compliant Version GIS file), Department of Agriculture and Food Western Australia

DAFWA (2014), Soil Landscape System of Western Australia, Department of Agriculture and Food Western Australia

DBCA (2018a), NatureMap Database search, Department of Biodiversity, Conservation and Attractions.

DBCA (2018b), *Threatened and Priority Flora Database search results*, Department of Biodiversity, Conservation and Attractions.



DPaW (2018c), Threatened Ecological Community and Priority Ecological Community database search, Department of Biodiversity, Conservation and Attractions.

DotEE (2012), *Interim Biogeographic Regionalisation for Australia (IBRA)*, Version 7, Department of the Environment and Energy.

DotEE (2017), National Vegetation Information System (NVIS) Major Vegetation Groups, Version 4.2, Department of the Environment and Energy.

DotEE (2018), Protected Matters Search Tool, Environment Protection and Biodiversity Conservation Act 1999, Department of the Environment and Energy.

DPaW (2015), 2015 Statewide Vegetation Statistics (formerly the CAR Reserve Analysis). Department of Parks and Wildlife.

DPIRD (2018), *Declared Organism-database search*, Department of Primary Industries and Regional Development, Western Australia.

http://www.biosecurity.wa.gov.au/

Accessed: 30/05/2018

Duncan, Anne. & Baker, G. B. & Montgomery, Narelle. & Natural Heritage Trust (Australia) (1999), *The action plan for Australian bats* / edited by Anne Duncan, G. Barry Baker and Narelle Montgomery; with assistance from Lindy Lumsden *et al.* Natural Heritage Trust, Canberra.

Engenium (2015). Lake Maitland - Level 2 Vertebrate Fauna and Targeted Reptile Survey Report. Unpublished report for Toro Energy Limited

EPA, (2000), Position Statement No. 2 *Environmental Protection of Native Vegetation in Western Australia*, Environmental Protection Authority

EPA (2016a), Technical Guide - Flora and Vegetation Surveys for Environmental Impact Assessment - December 2016. Environmental Protection Authority.

EPA (2016b), Technical Guide – Terrestrial Fauna Surveys for Environmental Impact Assessment – December 2016. Environmental Protection Authority.

Geoscience Australia (2001), Global Map Australia 1M 2001. Australian Government.

Hall, N.J., Newbey, K.R., McKenzie, N.L., Keighery, G.J., Rolfe, J.K & Youngson, W. K., (1993), The Biological survey of the Eastern Goldfields of Western Australia Part 7: Sandstone-Sir Samuel. Laverton-Leonora study area, West. Aust. Mus. Suppl. 47.

Government of Western Australia (2015), *Wildlife Conservation Act 1950*. Wildlife Conservation (Rare Flora) Notice 2015. Government Gazette, WA. 3 November 2015.

Government of Western Australia (2018), *Wildlife Conservation Act 1950*. Wildlife Conservation (Specially Protected Fauna) Notice 2017. Government Gazette, WA. 16 January 2018.

Grieve, B.J., (1998), How to know Western Australian Wildflowers – A key to the flora of the extratropical regions of Western Australia Part II, University of Western Australia Press, Nedlands, WA.

Hall, N.J., Newbey, K.R., McKenzie, N.L., Keighery, G.J., Rolfe, J.K & Youngson, W. K., (1993), The Biological survey of the Eastern Goldfields of Western Australia Part 7: Sandstone-Sir Samuel. Laverton-Leonora study area, West. Aust. Mus. Suppl. 47.

Halpern Glick Maunsell, (1997), *Barwidgee Pastoral Lease Mulgara Dasycercus cristicauda Survey*. Unpublished report prepared for Great Central Mines, November 1997.

Harewood, G. (2015), Fauna Assessment, Laverton Gold Project. Unpublished report for Bullseye Mining Limited.

Hart, R.P. and Kitchener, D.J., (1986), First Record of Sminthopsis psammophila (Marsupialia: Dasyuridae) from Western Australia. Records of the Western Australian Museum 13(1): 139-144.



Harvey, M. S. (2002). Short-range endemism among the Australian fauna: some examples from non-marine environments. Invertebrate Systematics 16: 555-570.

Hatton T, Evans R, (1998), Dependence of ecosystems on groundwater and its significance to Australia. LWRRDC Occasional Paper No 12/98.

How, R., Cooper, N.K. and Bannister, J.L. (2001), *Checklist of the mammals of Western Australia*, Records of the Western Australian Museum Supplement No. 63, 91-98.

Jackson, S. & Groves, C. (2015), Taxonomy of Australian mammals. CSIRO Publishing.

Johnson, S.L, Commander, D.P & O'Boy, C.A (1999), *Groundwater Resources of the Northern Goldfields, Western Australia*. Water and Rivers Commission Hydrogeological Report Series Report Hg 2.

Johnstone, R.E. (2001), *Checklist of the birds of Western Australia*, Records of the Western Australian Museum Supplement No. 63, 75-90.

Johnstone, R.E. and Storr, G.M. (1998), *Handbook of Western Australian Birds:* Volume 1 – Non-passerines (Emu to Dollarbird). Western Australian Museum, Perth Western Australia.

Johnstone, R.E. and Storr, G.M. (2004), *Handbook of Western Australian Birds:* Volume 2 – Passerines (Blue-winged Pitta to Goldfinch). Western Australian Museum, Perth Western Australia.

Keighery, B. J., (1994), Bushland Plant Survey: A guide to plant community survey for the community. Wildflower Society of Western Australia (Inc.), Nedlands.

Masters, P., Dickman, C. R., and Crowther, M. (2003), Effects of cover reduction on mulgara Dasycercus cristicauda (Marsupialia: Dasyuridae), rodent and invertebrate populations in central Australia: implications for land management. Austral Ecology 28, 658-665.

Mc Donald, R.C, Isbell, R.F & Speight, J.G (1998), *Australian Soil and Land Survey Field Handbook* (3rd edn). CSIRO Publishing: Melbourne.

Menkhorst, P. and Knight, F. (2011), A Field Guide to the Mammals of Australia. Third Edition, Oxford University Press, Melbourne.

Mitchell, A. & Wilcox, D. G. (1988), *Arid Shrubland Plants of Western Australia*, University of Western Australia Press, Nedlands, WA.

Morcombe, M. (2004), Field Guide to Australian Birds. Steve Parish Publishing, Archerfield, Queensland.

National Committee on Soil and Terrain (2009), *Australian soil and land survey field handbook* (3rd edn). CSIRO Publishing: Melbourne

Outback Ecology (2008a). Bronzewing – Mt McClure, Application for a Purpose Permit to Clear Native Vegetation at the Bronzewing – Mt McClure Project – Corboys Prospect M53/15, prepared for View Resources

Outback Ecology (2008b). Bronzewing – Mt McClure, Report on the distribution of *Eremophila pungens* (P4) within the Bronzewing – Mt McClure Gold Project, prepared for View Resources

Pizzey, G & Knight, F. (2012), *The Field Guide to the Birds of Australia*. 9th Edition. Harper Collins, Sydney.

Pringle, H. J. R., Van Vreeswyk, A. M. E. and Gilligan, S. A. (1994) *An inventory and condition survey of the north-eastern Goldfields, Western Australia.* Department of Agriculture Western Australia, Perth, W.A.

Simpson, K. and Day, N. (2010), Field Guide to the Birds of Australia. Penguin Books, Ringwood.

Storr, G.M., Smith, L.A. and Johnstone R.E. (1983). *Lizards of Western Australia II: Dragons and Monitors*. WA Museum, Perth.



Storr, G.M., Smith, L.A. and Johnstone R.E. (1990), *Lizards of Western Australia III: Geckos and Pygopods.* WA Museum, Perth.

Storr, G.M., Smith, L.A. and Johnstone R.E. (1999), *Lizards of Western Australia I: Skinks*. Revised Edition, WA Museum, Perth.

Storr, G.M., Smith, L.A. and Johnstone R.E. (2002), *Snakes of Western Australia*. Revised Edition, WA Museum, Perth.

Terrestrial Ecosystems (2011). Level 2 Fauna Risk Assessment for the Granny Deeps Project Area. Unpublished report. February 2011.

Tille, P. (2006), Soil Landscapes of Western Australia's Rangelands and Arid Interior, Department of Agriculture and Food Western Australia

Trudgen, M. (1989) A Flora and Vegetation Survey of Part of the Cyprus Gold Mount McClure Gold Mining Leases. Report prepared for Cyprus Gold for inclusion in the Mt McClure Project Feasibility Study, Volume 2 Environmental Study.

Tyler M.J. & Doughty P. (2009), Field Guide to Frogs of Western Australia, Fourth Edition, WA Museum, Perth.

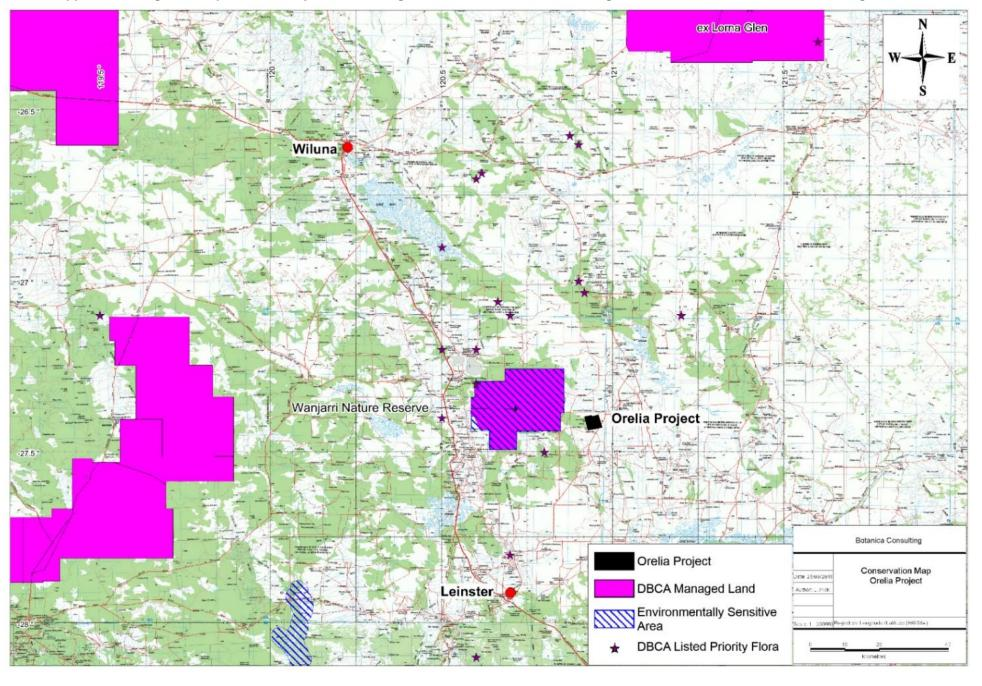
Van Dyck, S. & Strahan, R. Eds (2008), *The Mammals of Australia*. Third edition Queensland Museum.

Van Dyck, S., Gynther, I. & Baker, A. Eds (2013), *Field Companion to The Mammals of Australia*. Queensland Museum.

WAHERB, (2018), Florabase – Information on the Western Australian Flora, Department of Biodiversity, Conservation and Attractions.

Wilson, S. and Swan, G. (2017), A Complete Guide to Reptiles of Australia. Third Edition, Reed, New Holland, Sydney

Appendix 1: Regional map of the survey area including DBCA Flora of Conservation Significance and areas of Conservation Significance



Appendix 2: List of species identified within each vegetation type

Blue text-annual species; Green text-Introduced species (WAHERB, 2018)

	I am toxt am taar op	ecies, Green text-introduced species (WA					
Family	Genus	Taxon	CLP-AFW1	SLP-AFW1	SLP-MWS1	RH-AFW1	RH-AOW1
Amaranthaceae	Ptilotus	aervoides (A)					*
Amaranthaceae	Ptilotus	gaudichaudii subsp. gaudichaudii (A)	*	*			*
Amaranthaceae	Ptilotus	helipteroides (A)	*				*
Amaranthaceae	Ptilotus	nobilis (A)		*	*		*
Amaranthaceae	Ptilotus	obovatus	*	*	*		*
Amaranthaceae	Ptilotus	schwartzii	*	*			*
Apocynaceae	Marsdenia	australis				*	*
Chenopodiaceae	Atriplex	bunburyana	*				
Chenopodiaceae	Enchylaena	lanata	*	*			
Chenopodiaceae	Enchylaena	tomentosa	*	*			
Chenopodiaceae	Maireana	amoena					*
Chenopodiaceae	Maireana	carnosa	*	*		*	*
Chenopodiaceae	Maireana	convexa	*	*		*	
Chenopodiaceae	Maireana	georgei		*			*
Chenopodiaceae	Maireana	thesioides	*	*			
Chenopodiaceae	Maireana	triptera		*			*
Chenopodiaceae	Rhagodia	eremaea	*	*			
Chenopodiaceae	Sclerolaena	cuneata		*			*
Chenopodiaceae	Sclerolaena	densiflora					*
Chenopodiaceae	Sclerolaena	diacantha	*	*			
Chenopodiaceae	Sclerolaena	eurotioides					*
Convolvulaceae	Bonamia	erecta		*	*		
Convolvulaceae	Convolvulus	remotus	*				
Fabaceae	Acacia	aptaneura	*		*		*
Fabaceae	Acacia	ayersiana	*	*	*		*
Fabaceae	Acacia	burkittii	*				*
Fabaceae	Acacia	caesaneura	*	*	*	*	
Fabaceae	Acacia	craspedocarpa	*	*			
Fabaceae	Acacia	desertorum			*		
Fabaceae	Acacia	effusifolia			*		
Fabaceae	Acacia	incurvaneura	*	*	*	*	*
Fabaceae	Acacia	ligulata			*		
Fabaceae	Acacia	mulganeura	*				*
Fabaceae	Acacia	pachyacra	*		*		
Fabaceae	Acacia	pruinocarpa	*	*	*		*
Fabaceae	Acacia	quadrimarginea					*
Fabaceae	Acacia	ramulosa var. ramulosa	*		*		
Fabaceae	Acacia	rhodophloia					*
Fabaceae	Acacia	tetragonophylla	*	*			*
Fabaceae	Leptosema	chambersii			*		

Family	Genus	Taxon	CLP-AFW1	SLP-AFW1	SLP-MWS1	RH-AFW1	RH-AOW1
Fabaceae	Senna	artemisioides subsp. x artemisioides	*				
Fabaceae	Senna	artemisioides subsp. filifolia		*	*		
Fabaceae	Senna	artemisioides subsp. helmsii	*				*
Fabaceae	Senna	cardiosperma					*
Fabaceae	Senna	sp. Meekatharra (E. Bailey 1-26)	*	*			*
Fabaceae	Acacia	kempeana					*
Goodeniaceae	Scaevola	spinescens	*	*			*
Lamiaceae	Spartothamnella	teucriiflora	*	*			
Loranthaceae	Amyema	fitzgeraldii	*	*			
Malvaceae	Abutilon	cryptopetalum	*				*
Malvaceae	Abutilon	otocarpum	*				*
Malvaceae	Androcalva	luteiflora			*		
Malvaceae	Seringia	velutina			*		
Malvaceae	Sida	calyxhymenia	*	*			*
Malvaceae	Sida	fibulifera	*	*			
Malvaceae	Sida	sp. Excedentifolia (J.L. Egan 1925)	*				*
Malvaceae	Sida	sp. Golden calyces glabrous (H.N. Foote 32)	*				*
Malvaceae	Sida	sp. Golden calyces pubescent (G.J. Leach 1966)		*	*		
Malvaceae	Sida	sp. spiciform panicles (E. Leyland s.n. 14/8/90)			*		
Myrtaceae	Eucalyptus	lucasii	*	*			*
Myrtaceae	Eucalyptus	youngiana			*		
Myrtaceae	Eucalyptus	kingsmillii				*	
Myrtaceae	Eucalyptus	eremicola		*			
Pittosporaceae	Pittosporum	angustifolium	*				
Poaceae	Aristida	contorta (A)	*	*			*
Poaceae	Cymbopogon	ambiguus	*	*			*
Poaceae	Enneapogon	caerulescens (A)	*				*
Poaceae	Eragrostis	dielsii (A)	*	*			
Poaceae	Eragrostis	eriopoda	*	*	*		
Poaceae	Eriachne	helmsii	*				*
Poaceae	Eriachne	mucronata	*	*			*
Poaceae	Eriachne	pulchella (A)	*				*
Poaceae	Monachather	paradoxus	*		*		
Poaceae	Paspalidium	clementii (A)	*				
Poaceae	Triodia	desertorum	*	*	*		
Proteaceae	Grevillea	berryana	*	*			
Proteaceae	Hakea	lorea	*	*			
Pteridaceae	Cheilanthes	sieberi subsp. sieberi	*				*
Rubiaceae	Psydrax	latifolia	*	*			
Rubiaceae	Psydrax	suaveolens	*	*			
Scrophulariaceae	Eremophila	clarkei		*			

Family	Genus	Taxon	CLP-AFW1	SLP-AFW1	SLP-MWS1	RH-AFW1	RH-AOW1
Scrophulariaceae	Eremophila	deserti					
Scrophulariaceae	Eremophila	drummondii					
Scrophulariaceae	Eremophila	falcata					
Scrophulariaceae	Eremophila	forrestii subsp. forrestii	*				*
Scrophulariaceae	Eremophila	georgei	*	*			
Scrophulariaceae	Eremophila	gilesii subsp. variabilis	*	*			
Scrophulariaceae	Eremophila	glabra	*				
Scrophulariaceae	Eremophila	jucunda subsp. jucunda	*	*			
Scrophulariaceae	Eremophila	latrobei subsp. glabra	*	*			*
Scrophulariaceae	Eremophila	latrobei subsp. latrobei	*				
Scrophulariaceae	Eremophila	platycalyx	*	*			
Scrophulariaceae	Eremophila	punctata	*			*	
Scrophulariaceae	Eremophila	serrulata	*				
Scrophulariaceae	Eremophila	shonae	*				*
Scrophulariaceae	Eremophila	margarethae	*	*			
Solanaceae	Nicotiana	rosulata subsp. rosulata (A)	*			*	
Solanaceae	Solanum	centrale	*	*			
Solanaceae	Solanum	lasiophyllum	*	*			*
Solanaceae	Solanum	nummularium	*		*		
Solanaceae	Solanum	orbiculatum	*	*			
Solanaceae	Solanum	terraneum	*				

Appendix 3: Vegetation Condition Rating

Vegetation Condition Rating	South West and Interzone Botanical Provinces	Eremaean and Northern Botanical Provinces
Pristine	Pristine or nearly so, no obvious signs of disturbance or damage caused by human activities since European settlement.	
Excellent	Vegetation structure intact, disturbance affecting individual species and weeds are non-aggressive species. Damage to trees caused by fire, the presence of non-aggressive weeds and occasional vehicle tracks.	Pristine or nearly so, no obvious signs of damage caused by human activities since European settlement.
Very Good	Vegetation structure altered, obvious signs of disturbance. Disturbance to vegetation structure caused by repeated fires, the presence of some more aggressive weeds, dieback, logging and grazing.	Some relatively slight signs of damage caused by human activities since European settlement. For example, some signs of damage to tree trunks caused by repeated fire, the presence of some relatively non-aggressive weeds, or occasional vehicle tracks.
Good	Vegetation structure significantly altered by very obvious signs of multiple disturbances. Retains basic vegetation structure or ability to regenerate it. Disturbance to vegetation structure caused by very frequent fires, the presence of very aggressive weeds, partial clearing, dieback and grazing.	More obvious signs of damage caused by human activity since European settlement, including some obvious impact on the vegetation structure such as that caused by low levels of grazing or slightly aggressive weeds.
Poor		Still retains basic vegetation structure or ability to regenerate it after very obvious impacts of human activities since European settlement, such as grazing, partial clearing, frequent fires or aggressive weeds.
Degraded	Basic vegetation structure severely impacted by disturbance. Scope for regeneration but not to a state approaching good condition without intensive management. Disturbance to vegetation structure caused by very frequent fires, the presence of very aggressive weeds at high density, partial clearing, dieback and grazing.	Severely impacted by grazing, very frequent fires, clearing or a combination of these activities. Scope for some regeneration but not to a state approaching good condition without intensive management. Usually with a number of weed species present including very aggressive species.
Completely Degraded	The structure of the vegetation is no longer intact and the area is completely or almost completely without native species. These areas are often described as 'parkland cleared' with the flora comprising weed or crop species with isolated native trees and shrubs.	Areas that are completely or almost completely without native species in the structure of their vegetation; i.e. areas that are cleared or 'parkland cleared' with their flora comprising weed or crop species with isolated native trees or shrubs.

Appendix 4: Potential Fauna Species List

Species Potentially in Region of Survey Area

Orelia Project - Echo Resources Limited

Approximate centroid 27.41313°S and 120.93588°E

Compiled by Greg Harewood - June 2018 Recorded (Sighted/Heard/Signs) = X

Engenium (2015). Lake Maitland - Level 2 Vertebrate Fauna and Targeted Reptile Survey Report. Unpublished report for Toro Energy Limited.

Harewood, G. (2015). Fauna Assessment (L1) - Laverton Gold Project. Unpublished report for Bullseye Mining Limited.

Outback Ecology Services (2009). Lake Maitland Baseline Terrestrial Fauna Survey. Unpublished report for Mega Uranium Pty Ltd.

Ninox (2007). A Vertebrate Fauna Survey of the Wiluna West Project Area Western Australia # 3. Unpublished report for Golden West Resources Ltd.

Terrestrial Ecosystems (2011). Level 2 Fauna Risk Assessment for the Granny Deeps Project Area. Unpublished report. February 2011.

Hall, N.J., McKenzie, N.L. and Keighery, G.J. (eds) (1994). The Biological Survey of the Eastern Goldfields of WA - Pt 10: Sandstone-Sir Samuel and Laverton-Leonora Study Areas. Records of the WAM, Supplement 47: 1 – 166

DBCA (2018). NatureMap Database Search - "By Circle" Centre 120° 56' 09" E, 27° 24' 47" S (plus 40km buffer). Accessed 20 June 2018.

Class Family Species	Common Name	Conservation Status	Engenium Harewood Outback 2015 2015 2009	Ninox TE Hall et DBCA 2007 2011 al. 1994 2018
Amphibia				
Myobatrachidae Ground or Burrowing Frogs				
Neobatrachus kunapalari	Kunapalari Frog	LC		х х
Neobatrachus sutor	Shoemaker Frog	LC		x x
Neobatrachus wilsmorei	Plonking Frog	LC		
Notaden nichollsi	Desert Spadefoot	LC	Х	X
Platyplectrum spenceri	Centralian Burrowing Frog			X
Pseudophryne occidentalis	Western Toadlet	LC		

Class Family Species	Common Name	Conservation Status	Engenium Harewood Outback 2015 2015 2009	Ninox 2007	TE 2011	Hall et al. 1994	DBCA 2018
Hylidae Tree or Water-Holding Frogs							
Cyclorana maini	Sheep Frog	LC	X		Х	Х	Х
Cyclorana platycephala	Water-holding Frog	LC	Х		Х	Х	Х
Litoria rubella	Little Red Tree Frog	LC		Х			Х
Reptilia							
Carphodactylidae Knob-tailed Geckos							
Nephrurus laevis	Smooth Knob-tail Gecko		X				
Nephrurus laevissimus	Pale Knob-tail Gecko						
Nephrurus vertebralis	Midline Knob-tailed Gecko		x x	X			Х
Nephrurus wheeleri	Banded Knob-tailed Gecko		x x	Х			

ASS amily Species	Common Name	Conservation Status	Engenium 2015	Harewood 2015	Outback 2009	Ninox 2007	TE 2011	Hall et al. 1994	DBC 201
iplodactylidae _{eckoes}									
Diplodactylus conspicillatus	Fat-tailed Gecko		X		X			Х	Х
Diplodactylus granariensis	Western Stone Gecko					Х	Х		X
Diplodactylus pulcher	Western Saddled Ground Gecko		Х		Х	Х	Х		Х
Lucasium squarrosus	Mottled Ground Gecko					Х		X	
Lucasium stenodactylus	Sand-plain Gecko	LC	Х		Х	Х			
Rhynchoedura ornata	Beaked Gecko		Х		Х	Х	Х	Х	×
Strophurus assimilis	Goldfields Spiny-tailed Gecko								
Strophurus elderi	Jewelled Gecko		Х		Χ			X	×
Strophurus strophurus	Ring-tailed Gecko		Х					Х	×
Strophurus wellingtonae	Western-shield Spiny-tailed Gecko	LC				Х	Х	Х	X

lass Family Species	Common Name	Conservation Status	Engenium 2015	Harewood 2015	Outback 2009	Ninox 2007	TE 2011	Hall et al. 1994	DBCA 2018
Gekkonidae Geckoes									
Gehyra purpurascens	Purple Arid Dtella		Х		Х			Х	
Gehyra variegata	Variegated Dtella		Х	X	Х	Х	Х	Х	Х
Heteronotia binoei	Bynoe's Gecko		X		X	Х	Х	Х	Х
Underwoodisaurus milii	Barking Gecko		Х					Х	Х
Pygopodidae Legless Lizards									
Delma butleri	Unbanded Delma							Х	Х
Delma nasuta	Long-nosed Delma		Х		Х			Х	Х
Lialis burtonis	Burton's Legless Lizard		Х		Х			Х	Х
Pygopus nigriceps	Hooded Scaly Foot		X						X

ass Family Species	Common Name	Conservation Status	Engenium 2015	Harewood 2015	Outback 2009	Ninox 2007	TE 2011	Hall et al. 1994	DBC/ 2018
Agamidae Dragon Lizards									
Caimanops amphiboluroides	Mulga Dragon					Х	Х		
Ctenophorus caudicinctus	Ring-tailed Dragon					Х			Х
Ctenophorus cristatus	Bicycle Dragon			X					
Ctenophorus fordi	Mallee Sand Dragon							Х	
Ctenophorus isolepis	Military Dragon		Х	Х	Х	Х		Χ	Х
Ctenophorus nuchalis	Central Netted Dragon		Х	Х	х			Х	Х
Ctenophorus reticulatus	Western Netted Dragon							Х	Х
Ctenophorus salinarum	Salt Pan Dragon		Х	Х	х			Х	Х
Ctenophorus scutulatus	Lozenge-marked Bicycle Dragon		Х	Х	Х	Х		Х	X
Moloch horridus	Thorny Devil		Х		Х			Х	Х
Pogona minor	Western Bearded Dragon		Х		Х			Х	Х
Tympanocryptis cephala	Pebble Dragon						Х		

ass Family Species	Common Name	Conservation Status	Engenium H 2015	Harewood 2015	Outback 2009	Ninox 2007	TE 2011	Hall et al. 1994	DBC/ 2018
/aranidae Monitor's or Goanna's									
Varanus brevicauda	Short-tailed Pygmy Monitor		Х					Х	Х
Varanus caudolineatus	Stripe-tailed Pygmy Monitor		X			Х	X	Х	Х
Varanus eremius	Pygmy Desert Monitor		Х		Х	Х			Х
Varanus giganteus	Perentie								Х
Varanus gouldii	Sand Monitor		Х	Х	Х			Х	Х
Varanus panoptes	Yellow-spotted Monitor		Х	Х	Х	Х	X		Х
Varanus tristis	Racehorse Monitor								

ASS amily Species	Common Name	Conservation Status	Engenium Ha 2015	arewood Outback 2015 2009	Ninox 2007	TE 2011	Hall et al. 1994	DBC. 2018
cincidae kinks								
Cryptoblepharus buchananii	Buchanan's Snake-eyed Skink		X	Х	Х		Х	
Ctenotus ariadnae	Ariadna's Ctenotus							X
Ctenotus atlas	Southern Mallee Ctenotus		Х	Х				
Ctenotus brooksi	Central Wedge-snout Ctenotus							
Ctenotus calurus	Blue-tailed Skink		Х					X
Ctenotus dux	Narrow-lined Skink							
Ctenotus grandis	Giant Desert Ctenotus		Х	Х				X
Ctenotus greeri	Greer's Ctenotus						Х	
Ctenotus hanloni	Nimble Ctenotus							
Ctenotus helenae	Dusky Ctenotus		Х	X			Х	X
Ctenotus leonhardii	Leonhardi's Skink		Х	x x		Х		>
Ctenotus pantherinus	Leopard Ctenotus		Х	X			Х	>
Ctenotus piankai	Pianka's Ctenotus							

ASS amily Species	Common Name	Conservation Status	Engenium 2015	Harewood 2015	Outback 2009	Ninox 2007	TE 2011	Hall et al. 1994	DBC/ 2018
Ctenotus quattuordecimlineatus	Fourteen-lined Ctenotus		Х						Х
Ctenotus schomburgkii	Barred Wedge-snout Ctenotus		Х	Х	Х	Х		Х	Х
Ctenotus severus	Stern Rock Ctenotus		Х		Х				
Ctenotus uber	Spotted Ctenotus			Х					X
Cyclodomorphus melanops	Eastern Slender Blue-tongue								
Egernia depressa	Pygmy Spiny-tailed Skink		Х		Х		Х		X
Egernia formosa	Goldfields Crevise Skink								Х
Egernia inornata	Desert Skink								
Egernia striata	Night Skink								
Eremiascincus richardsonii	Broad-banded Sand Swimmer		Х		Х		X		X
Lerista bipes	Western Two-toed Slider		Х		Х				X
Lerista desertorum	Giant Desert Slider		Х		Х	Х	Х	Х	X
Lerista kingi	Common Mulch Skink		Х					Х	Х
Lerista muelleri	Common Mulch Skink		Х		х	Х			

lass Family Species	Common Name	Conservation Status	Engenium Harewood 2015 2015	Outback 2009	Ninox 2007	TE 2011	Hall et al. 1994	DBCA 2018
Lerista timida	Dwarf Three-toed Slider		Х		Х			Χ
Menetia greyii	Dwarf Skink		Х	Х	Х	Х	Х	Х
Morethia butleri	Woodland Dark-flecked Morethia		Х			X	Х	Х
Tiliqua multifasciata	Central Blue-tongue		Х	х		X	Х	Х
Tiliqua occipitalis	Western Bluetongue						X	Х
Typhlopidae Blind Snakes								
Anilios bicolor	Dark-spined Blind Snake					Х		
Anilios hamatus	Northern Hook-snouted Blind Snake		Х		Х		Х	
Anilios waitii	Common Beaked Blind Snake							
Boidae Pythons, Boas								
Antaresia stimsoni	Stimson's Python		×					

Class Family Species	Common Name	Conservation Status	Engenium Harewoo 2015 2015	od Outback 2009	Ninox 2007	TE 2011	Hall et al. 1994	DBCA 2018
Elapidae Elapid Snakes								
Brachyurophis semifasciata	Southern Shovel-nosed Snake		X					
Demansia psammophis	Yellow-faced Whipsnake							
Furina ornata	Moon Snake		X				Х	Х
Parasuta monachus	Monk Snake		X	Х	Х	X		X
Pseudechis australis	Mulga Snake						Х	X
Pseudechis butleri	Spotted Mulga Snake							
Pseudonaja mengdeni	Western Brown Snake							Х
Pseudonaja modesta	Ringed Brown Snake				Х			Х
Simoselaps bertholdi	Jan's Banded Snake		X		Х		Х	Х
Suta fasciata	Rosen's Snake					X		X
Aves								
Casuariidae Emus, Cassowarries								
Dromaius novaehollandiae	Emu	LC	x x	Х	Х	Х	Х	Х

ASS Family Species	Common Name	Conservation Status	Engenium 2015	Harewood 2015	Outback 2009	Ninox 2007	TE 2011	Hall et al. 1994	DBCA 2018
Accipitridae Kites, Goshawks, Eagles, Harriers									
Accipiter cirrocephalus	Collared Sparrowhawk	LC	Х		Х	Х			Х
Accipiter fasciatus	Brown Goshawk	LC	Х						Х
Aquila audax	Wedge-tailed Eagle	LC		Х	Х	Х	Х	Х	Х
Aquila morphnoides	Little Eagle	LC		Х	Х			Х	
Circus assimilis	Spotted Harrier	LC						Х	Х
Elanus caeruleus	Black-shouldered Kite	LC	Х	Х	Х				
Haliastur sphenurus	Whistling Kite	LC	Х						X
Hamirostra melanosternon	Black-breasted Buzzard	LC	Х			Х			Х
Milvus migrans	Black Kite	LC	X		Х				Х

lass Family Species	Common Name	Conservation Status	Engenium 2015	Harewood 2015	Outback 2009	Ninox 2007	TE 2011	Hall et al. 1994	DBCA 2018
Falconidae Falcons									
Falco berigora	Brown Falcon	LC	Х	Х	Х	Х	Х	Х	Х
Falco cenchroides	Australian Kestrel	LC	Х	X	Х	Х	X	Х	Х
Falco longipennis	Australian Hobby	LC	Х		Х			Х	Х
Falco peregrinus	Peregrine Falcon	S7 LC	Х			Х			Х
Otididae Bustards									
Ardeotis australis	Australian Bustard	LC	Х			Х		Х	Х
Turnicidae Button-quails									
Turnix velox	Little Button-quail	LC				X			Х
Burhinidae Stone Curlews									
Burhinus grallarius	Bush Stone-curlew	LC	Х		Х				Х
Charadriidae Lapwings, Plovers, Dotterels									
Vanellus tricolor	Banded Lapwing	LC	X					Х	Χ

ass Family Species	Common Name	Conservation Status	Engenium 2015	Harewood 2015	Outback 2009	Ninox 2007	TE 2011	Hall et al. 1994	DBCA 2018
Columbidae Pigeons, Doves									
Geopelia cuneata	Diamond Dove	LC	Х	Х	Х	Х		Х	Х
Ocyphaps lophotes	Crested Pigeon	LC	Х	х	Х	Х	Х	Х	X
Phaps chalcoptera	Common Bronzewing	LC	Х	х	Х	Х	Х	Х	Х
Psittacidae Parrots									
Cacatua roseicapilla	Galah	LC	Х	Х	Х	Х		Х	Х
Cacatua sanguinea	Little Corella	LC	Х		Х				
Melopsittacus undulatus	Budgerigar	LC	Х	х	Х	Х		Х	Х
Neophema bourkii	Bourke's Parrot			х		Х		Х	
Nymphicus hollandicus	Cockatiel	LC	Х	Х	Х			Х	Х
Platycercus varius	Mulga Parrot	LC	Х	х	Х	Х	X	Х	Х
Platycercus zonarius	Australian Ringneck	LC	Х	X	Х	X	Х	Х	Х

lass Family Species	Common Name	Conservation Status	Engenium 2015	Harewood Outback 2015 2009	Ninox 2007	TE 2011	Hall et al. 1994	DBCA 2018
Cuculidae Parasitic Cuckoos								
Chrysococcyx basalis	Horsfield's Bronze Cuckoo	LC	Х	X			Х	Х
Chrysococcyx osculans	Black-eared Cuckoo	LC		Х	Х			
Cuculus pallidus	Pallid Cuckoo	LC	Х	Х		Х	Х	
Strigidae Hawk Owls								
Ninox novaeseelandiae	Boobook Owl	LC						
Tytonidae Barn Owls								
Tyto alba	Eastern Barn Owl	LC	Х					Х
Podargidae Frogmouths								
Podargus strigoides	Tawny Frogmouth	LC	Х	x x			Х	Х
Caprimulgidae Nightjars								
Eurostopodus argus	Spotted Nightjar	LC	X	x x				Х

ASS Family Species	Common Name	Conservation Status	Engenium 2015	Harewood 2015	Outback 2009	Ninox 2007	TE 2011	Hall et al. 1994	DBCA 2018
Aegothelidae Owlet-nightjars									
Aegotheles cristatus	Australian Owlet-nightjar	LC	Х		Х	Х		Х	Х
Halcyonidae Tree Kingfishers									
Todiramphus pyrrhopygia	Red-backed Kingfisher	LC		Х		Х	Х	Х	
Meropidae Bee-eaters									
Merops ornatus	Rainbow Bee-eater	JA LC							Х
Climacteridae Treecreepers									
Climacteris affinis	White-browed Treecreeper	LC		Х				Х	Х
Maluridae Fairy Wrens, GrassWrens									
Malurus lamberti	Variegated Fairy-wren	LC	Χ	Х	Х			Х	Х
Malurus leucopterus	White-winged Fairy-wren	LC	Х	Х	Х		Х	Х	Х
Malurus splendens	Splendid Fairy-wren	LC	X	Х	Х	Х	Х		Х
Stipiturus ruficeps	Rufous-crowned Emu-wren	LC	Х						X

ASS amily Species	Common Name	Conservation Status	Engenium 2015	Harewood 2015	Outback 2009	Ninox 2007	TE 2011	Hall et al. 1994	DBC <i>A</i> 2018
canthizidae hornbills, Geryones, Fieldwrens & Whitefaces									
Acanthiza apicalis	Broad-tailed Thornbill	LC	Х	Х		Х	Х	Х	Х
Acanthiza chrysorrhoa	Yellow-rumped Thornbill	LC	Х	Х		Х	X	Х	Х
Acanthiza robustirostris	Slaty-backed Thornbill	LC	Х	Х	Х	Х	X		Х
Acanthiza uropygialis	Chestnut-rumped Thornbill	LC		Х	Х	Х		Х	Х
Aphelocephala leucopsis	Southern Whiteface	LC		Х		Х	X	X	Х
Calamanthus campestris	Rufous Fieldwren	LC	Х						Х
Gerygone fusca	Western Gerygone	LC	Х						Х
Pyrrholaemus brunneus	Redthroat	LC	Х	х	Х	Х			Х
Smicrornis brevirostris	Weebill	LC	Х		Х	Х		Х	Х
ardalotidae ardalotes									
Pardalotus striatus	Striated Pardalote	LC					Х	Х	Х

ASS amily Species	Common Name	Conservation Status	Engenium 2015	Harewood 2015	Outback 2009	Ninox 2007	TE 2011	Hall et al. 1994	DBC.
leliphagidae oneyeaters, Chats									
Acanthagenys rufogularis	Spiny-cheeked Honeyeater	LC		Х	Х	Х	Х	Х	Х
Certhionyx niger	Black Honeyeater	LC						Х	
Certhionyx variegatus	Pied Honeyeater	LC	Х	X			X	Х	X
Epthianura aurifrons	Orange Chat	LC	Х						×
Epthianura tricolor	Crimson Chat	LC	Х	Х	Х	Х	X	X	×
Lichenostomus keartlandi	Grey-headed Honeyeater	LC			Х				
Lichenostomus ornatus	Yellow-plumed Honeyeater	LC			Х				
Lichenostomus penicillatus	White-plumed Honeyeater	LC	Х		Х				
Lichenostomus plumulus	Grey-fronted Honeyeater	LC	Х	X	X			Х	
Lichenostomus virescens	Singing Honeyeater	LC	Х	X	Х	Х	Х	Х	
Lichmera indistincta	Brown Honeyeater	LC	X		Х			Х	>
Manorina flavigula	Yellow-throated Miner	LC	Х	X	X	Х	Х	X	>
Phylidonyris albifrons	White-fronted Honeyeater	LC	Х	Х				Х	

lass Family Species	Common Name	Conservation Status	Engenium 2015	Harewood 2015	Outback 2009	Ninox 2007	TE 2011	Hall et al. 1994	DBCA 2018
Petroicidae Australian Robins									
Microeca fascinans	Jacky Winter	LC						Х	
Petroica cucullata	Hooded Robin	LC		Х		Х	X	X	
Petroica goodenovii	Red-capped Robin	LC	Х	Х	Х	Х	X	X	Х
Pomatostomidae Babblers									
Pomatostomus superciliosus	White-browed Babbler	LC	Х	Х	Х	X	X	Х	X
Pomatostomus temporalis	Grey-crowned Babbler	LC	Х	Х		Х			Х
Cinclosomatidae Whipbirds, Wedgebills, Quail Thrushes									
Cinclosoma castaneothorax	Chestnut-breasted Quail-thrush	LC		Х		Х			Х
Cinclosoma castanotus	Chestnut Quail-thrush	LC	Х		Х				
Psophodes occidentalis	Chiming Wedgebill	LC	Х		X				Х
Neosittidae Sitellas									
Daphoenositta chrysoptera	Varied Sittella	LC		X		Х			Х

lass Family Species	Common Name	Conservation Status	Engenium 2015	Harewood 2015	Outback 2009	Ninox 2007	TE 2011	Hall et al. 1994	DBCA 2018
Pachycephalidae Crested Shrike-tit, Crested Bellbird, Shrike Thru	ishes, Whistlers								
Colluricincla harmonica	Grey Shrike-thrush	LC	Х	Х	Х	X	Х	Х	Х
Oreoica gutturalis	Crested Bellbird	LC	Х	х	Х	Х	Х	Х	X
Pachycephala rufiventris	Rufous Whistler	LC	Х	Х	Х	Х	Х	Х	Х
Dicruridae Monarchs, Magpie Lark, Flycatchers, Fantails, [Drongo								
Grallina cyanoleuca	Magpie-lark	LC	Х	Χ	Х	X	Х	Х	Х
Rhipidura fuliginosa	Grey Fantail	LC							
Rhipidura leucophrys	Willie Wagtail	LC	Х	Х	Х	Х	Х	Х	Х
Campephagidae Cuckoo-shrikes, Trillers									
Coracina maxima	Ground Cuckoo-shrike	LC	Х			Х	Х	Х	Х
Coracina novaehollandiae	Black-faced Cuckoo-shrike	LC	Х	Х	Х	Х	X	Х	Х
Lalage tricolor	White-winged Triller	LC	Х	X	X	Х	X	X	Х

lass Family Species	Common Name	Conservation Status	Engenium 2015	Harewood 2015	Outback 2009	Ninox 2007	TE 2011	Hall et al. 1994	DBCA 2018
Artamidae Woodswallows, Butcherbirds, Currawongs									
Artamus cinereus	Black-faced Woodswallow	LC	Х	Х	Х	Х	Х	Х	Х
Artamus minor	Little Woodswallow	LC				Х	Х		X
Artamus personatus	Masked Woodswallow	LC	Х	Х		Х	х	Х	Х
Cracticidae Currawongs, Magpies & Butcherbirds									
Cracticus nigrogularis	Pied Butcherbird	LC	Х	Х	Х	X	Х	Х	Х
Cracticus tibicen	Australian Magpie	LC	Х	Х	х	Х	Х	Х	Х
Cracticus torquatus	Grey Butcherbird	LC	Х	Х	х	Х	Х	Х	Х
Strepera versicolor	Grey Currawong	LC				Х		Х	
Corvidae Ravens, Crows									
Corvus bennetti	Little Crow	LC	Х		Х	X	Х	Х	X
Corvus orru	Torresian Crow	LC	X	X		X	Х		X

ass Family Species	Common Name	Conservation Status	Engenium 2015	Harewood 2015	Outback 2009	Ninox 2007	TE 2011	Hall et al. 1994	DBC/ 2018
Ptilonorhynchidae Bowerbirds									
Ptilonorhynchus maculatus	Western Bowerbird		Х	Х	Х	Х	Х		X
Motacillidae Old World Pipits, Wagtails									
Anthus australis	Australian Pipit	LC	Х	Х	Х	Х	X	Х	X
Estrilidae Grass Finches & Mannikins									
Taeniopygia guttata	Zebra Finch	LC	Х	Х	Х	Х	Х	Х	Х
Dicaeidae Flowerpeckers									
Dicaeum hirundinaceum	Mistletoebird	LC				Х	Х	Х	Х
Hirundinidae Swallows, Martins									
Cheramoeca leucosternus	White-backed Swallow	LC	Х		Х	х	Х	Х	
Hirundo ariel	Fairy Martin	LC							
Hirundo neoxena	Welcome Swallow	LC	Х	X	х	Х	X		Х
Hirundo nigricans	Tree Martin	LC	Х				X	Х	

Class Family Species	Common Name	Conservation Status	Engenium 2015	Harewood 2015	Outback 2009	Ninox 2007	TE 2011	Hall et al. 1994	DBCA 2018
Sylviidae Old World Warblers									
Cincloramphus cruralis	Brown Songlark	LC	Х					Х	
Cincloramphus mathewsi	Rufous Songlark	LC						Х	
Eremiornis carteri	Spinifex-bird	LC	Х						X
Mammalia									
Tachyglossidae Echidnas									
Tachyglossus aculeatus	Echidna	LC	Х	Х	X	Х		Х	Х

ASS Family Species	Common Name	Conservation Status	Engenium 2015	Harewood Outback 2015 2009	Ninox 2007	TE 2011	Hall et al. 1994	DBC 2018
Dasyuridae Carnivorous Marsupials								
Antechinomys laniger	Kultarr	LC			Х	Х		×
Dasycercus blythi	Brush-tailed Mulgara	P4 LC	Х		X			>
Ningaui ridei	Wongai Ningaui	LC	Х	Х	Х		X	>
Pseudantechinus woolleyae	Woolley's Pseudantechinus	LC			X			>
Sminthopsis crassicaudata	Fat-tailed Dunnart	LC	Х				Х	>
Sminthopsis dolichura	Little long-tailed Dunnart	LC			X	Х		>
Sminthopsis hirtipes	Hairy-footed Dunnart	LC				Х	Х	>
Sminthopsis macroura	Stripe-faced Dunnart	LC	Х	Х	Х	Х	Х	>
Sminthopsis ooldea	Ooldea Dunnart	LC	Х	Х			Х	>
Macropodidae (angaroos, Wallabies								
Macropus robustus	Euro	LC	X	x x	Х	Х	X	×
Macropus rufus	Red Kangaroo	LC	X	x x	X		X	X

ASS amily Species	Common Name	Conservation Status	Engenium 2015	Harewood 2015	Outback 2009	Ninox 2007	TE 2011	Hall et al. 1994	DBC <i>A</i> 2018
Emballonuridae theath-tailed Bats									
Taphozous hilli	Hill's Sheathtail-bat	LC	Х	Х	Х	Х			
flolossidae reetail Bats									
Austronomus australis	White-striped Freetail-bat	LC	Х		Х			Х	
Ozimops petersi	Inland Freetail-bat	LC	Х	Х	х	Х	X	Х	
/espertilionidae Ordinary Bats									
Chalinolobus gouldii	Gould's Wattled Bat	LC	Х	X	Х	Х	Х	Х	Х
Nyctophilus geoffroyi	Lesser Long-eared Bat	LC	Х		Х	Х		Х	Х
Scotorepens balstoni	Inland Broad-nosed Bat	LC	Х		Х	Х	X	Х	Х
Vespadelus baverstocki	Inland Forest Bat	LC							Х
Vespadelus finlaysoni	Finlayson's Cave Bat	LC	Х	Х	Х	Х	Х		Х

lass Family Species	Common Name	Conservation Status	Engenium I 2015	Harewood 2015	Outback 2009	Ninox 2007	TE 2011	Hall et al. 1994	DBCA 2018
Muridae Rats, Mice									
Mus musculus	House Mouse	Introduced	Х		Х	Х	Х	Х	Х
Notomys alexis	Spinifex Hopping-mouse	LC	Х		Х	Х	X	Х	X
Pseudomys bolami	Bolam's Mouse	LC							X
Pseudomys desertor	Desert Mouse	LC	Х		X				Х
Pseudomys hermannsburgensis	Sandy Inland Mouse	LC	Х		X	Х	X	Х	Х
Canidae Dogs, Foxes									
Canis lupus	Dog/Dingo	Introduced	Х	Х	Х	Х			Х
Vulpes vulpes	Red Fox	Introduced	Х		X			Х	
Felidae Cats									
Felis catus	Cat	Introduced	X	X	Х	Х	Х	Х	Х

lass Family Species	Common Name	Conservation Status	Engenium 2015	Harewood 2015	Outback 2009	Ninox 2007	TE 2011	Hall et al. 1994	DBCA 2018
Bovidae Horned Ruminants									
Bos taurus	European Cattle	Introduced	Х	Х	Х	Х			Х
Capra hircus	Goat	Introduced		X					
Ovis aries	Sheep	Introduced	Х		Х				
Camelidae Camels									
Camelus dromedarius	Camel	Introduced		Х		Х		Х	
Leporidae Rabbits, Hares									
Oryctolagus cuniculus	Rabbit	Introduced	Х	X	Х	Х	Х	Х	X