Fauna Assessment



Lot 2 Banksia Road **Dardanup**

April 2021 V1

On behalf of:

Cleanaway Solid Waste Pty Ltd Lot 2 Banksia Rd DARDANUP WA 6236 E: sally.carlton@cleanaway.com.au

Prepared by: Greg Harewood Zoologist PO Box 755 BUNBURY WA 6231 M: 0402 141 197 E: gharewood@iinet.net.au

TABLE OF CONTENTS

SUMMARY

1.	INTROD	UCTION	1
2.	SCOPE (OF WORKS	1
3.	METHO	DS	2
		TERATURE REVIEW – FAUNA SPECIES OF CONSERVATION	2
	3.2 F	ELD SURVEYS	2
	3.2.1 F	AUNA HABITAT ASSESSMENT	2
	3.2.2 F	AUNA OBSERVATIONS	3
	3.2.3 B	LACK COCKATOO HABITAT ASSESSMENT	4
	3.2.3.1	Breeding Habitat Assessment	4
	3.2.3.2	Foraging Habitat Assessment	5
	3.2.3.3	Night Roosting Habitat Assessment	6
	3.2.4 W	ESTERN RINGTAIL POSSUM ASSESSMENT	6
	3.2.4.1	Daytime Survey	6
	3.2.4.2	Night Time Survey	6
	3.2.4.3	Habitat Assessment	6
4.	SURVEY	LIMITATIONS	6
5.	RESULT	S	7
		TERATURE REVIEW – FAUNA SPECIES OF CONSERVATION	7
	5.2 F	IELD SURVEYS	8
	5.2.1 F	AUNA HABITAT ASSESSMENT	8
	5.2.2 F	AUNA OBSERVATIONS	10
	523B	I ACK COCKATOO HABITAT ASSESSMENT	10

	5.2.3.1	Breeding Habitat Assessment10					
	5.2.3.2	Foraging Habitat Assessment					
	5.2.3.3	Night Roosting Habitat Assessment14					
	5.2.4 W	ESTERN RINGTAIL POSSUM ASSESSMENT14					
	5.2.4.1	Daytime Survey14					
	5.2.4.2	Night Time Survey14					
	5.2.4.3	Habitat Assessment					
6.	CONSER	VATION SIGNIFICANT FAUNA SPECIES15					
7.	CONCLU	SION					
8.	REFEREI	NCES23					
FIGU	RES						
FIGU	RE 1:	Survey Area & Surrounds					
FIGU	RE 2:	Survey Area – Aerial Photograph					
FIGU	RE 3:	Recording Locations					
FIGU	RE 4:	Fauna Habitats & Habitat Trees (DBH <u>></u> 50cm)					
TABI	LES						
TABL	.E 1:	Conservation significant fauna previously recorded or potentially occurring within in the general vicinity of survey area					
TABL	E 2:	Example images of the fauna habitats within the survey area					
TABL	E 3:	Summary – Habitat Tree Review					
TABL	E 4:	Foraging evidence examples					
TABL	E 5:	Likelihood of occurrence – fauna species of conservation significance					

APPENDICES

APPENDIX A: Conservation Categories

APPENDIX B: NatureMap Database Search and Protected Matters Search Tool Results

APPENDIX C: Observed Fauna Listing

APPENDIX D: Habitat Tree Details/Hollow Photographs

SUMMARY

This report details the results of a fauna assessment over an area of land within the Banksia Road Waste Disposal Facility operated by Cleanaway Waste Management Pty Ltd (Cleanaway) (Figure 1).

Cleanaway are proposing to clear about 7.4 hectares of remnant native vegetation at the eastern end of the property (Lot 2 Banksia Road) to enable the expansion of the current Class III putrescible landfill operation. Cleanaway have requested that a previous fauna assessment (Astron 2014) be reviewed and updated using current data. This report details the results of this review.

The defined survey area is comprised of the proposed clearing area in addition to a 50 metre buffer (to be retained) along the eastern boundary of Lot 2 and the Dardanup Conservation Park (Figure 2). The survey area has a total extent of about 8.7 ha.

The assessment has included a literature review, a daytime reconnaissance survey (including the use of camera traps and a bat detector), and a nocturnal spotlighting survey carried out in March 2021.

Key Findings

Astron identified one broad fauna habitat type within the survey area which is described as a "jarrah-marri woodland on the mid to upper slopes" (Astron 2014). More specifically the vegetation consists of a woodland/low woodland of jarrah and marri over an open/tall open shrubland over an open/low open shrubland over grassland/open sedgeland on a dark brown to lateritic loam. The vegetation present is similar in composition and are contiguous with the adjacent Dardanup Conservation Park, though in a more degraded in condition (Astron 2014).

Overall, the single broadly defined fauna habitat present appears to be degraded from its original natural state, a consequence of historical livestock grazing, logging activities and frequent fires with much of the vegetation being regrowth, with many relatively small trees/saplings being present. The total fauna assemblage within the survey area itself is therefore likely to be depauperate as a consequence. As this relatively small parcel of vegetation directly adjoins the Dardanup Conservation Park/State Forest it may nonetheless be utilised (if only infrequently) by a range of fauna species that would otherwise not persist in such a small, degraded remnant.

Foraging debris attributed to the forest red-tailed black cockatoo (vulnerable) and Carnaby's black cockatoo (endangered) have been observed at several locations with the survey area during the various assessments (2014 and/or 2021) and both species have been heard/and or seen within or nearby the survey area also.

Calls of the western false pipistrelle (DBCA Priority 4 species) were recorded during the bat survey carried out in March 2021 (along with five other bat species).

The south-western brush-tailed phascogale (Schedule 6 – BC Act) was recorded at several locations during the camera trap survey carried out in March 2021 (along with five other fauna species).

No evidence of any other fauna species of conservation significance was observed. However, this does not eliminate the potential for some species to still occur, if only infrequently.

A total of 81 potential black cockatoo breeding "habitat trees" (i.e. those with a DBH >50cm) have been identified within the survey area. Three of these trees were found to contain hollows possibly suitable for black cockatoos to use for nesting purposes. Hollows in other trees were assessed as being unsuitable (i.e. too small or with an unfavourable orientation) or in some cases no hollow was found to be present.

Of the three trees assessed as having hollows possibly suitable for black cockatoos to use for nesting purposes only one showed any evidence of past use (Tree 29). This evidence was in the form of significant chewing around the hollows entrance. This particular tree is situated outside of the currently proposed clearing footprint and therefore will not be directly impacted on.

Given the dominance of jarrah and marri across almost the entire survey area all of the site can be regarded as representing quality foraging habitat (~8.7 ha in total, ~7.4 ha within the proposed clearing area). No black cockatoo roost sites were identified within the survey area with the closest a documented roost site being located about 2.1 km east of the survey area.

No evidence of the western ringtail possum was found despite targeted day and night surveys. Habitat for the species within the survey area appears marginal in quality given the absence of a coherent midstory element.

In summary four vertebrate fauna species of conservation significance were positively identified as utilising the survey area:

- Forest Red-tailed Black Cockatoo Vulnerable (WA/Federal);
- Carnaby's Black Cockatoo Endangered (WA/Federal);
- South-western Brush-tailed Phascogale Schedule 6 (WA);
- Western False Pipistrelle Priority 4 (DBCA Priority Species).

Several additional species of conservation significance may also utilise the survey area, though, as no evidence of their presence was identified during the field survey, their status in the area remains uncertain. In most cases the species in question probably only occurs occasionally and/or for brief periods:

- Peregrine Falcon Schedule 7 (WA);
- Masked Owl Priority 3 (DBCA Priority Species);
- Baudin's Black Cockatoo Endangered (WA/Federal);

- Chuditch Vulnerable (WA/Federal);
- Western Brush Wallaby Priority 4 (DBCA Priority Species)

Potential impacts on these fauna species and fauna in general are anticipated to be low primarily due to the degraded nature of the remnant vegetation present (and anticipated low fauna population densities), and the relatively small area of clearing required. Nonetheless ongoing planning should consider the potential presence of fauna so that any impacts can be further minimised where considered reasonable and practicable.

Given the confirmed presence of several fauna species of conservation significance (and other fauna in general) residing within the of proposed clearing footprint (e.g. south-western brushtailed phascogale and common brushtail possum) it is recommended that appropriate management measures (e.g. trapping) be employed prior to and during clearing operations.

1. INTRODUCTION

This report details the results of a fauna assessment over an area of land within the Banksia Road Waste Disposal Facility operated by Cleanaway Waste Management Pty Ltd (Cleanaway) (Figure 1).

Cleanaway are proposing to clear about 7.4 hectares (ha) of remnant native vegetation at the eastern end of the property (Lot 2 Banksia Road) to enable the expansion of the current Class III putrescible landfill operation. In 2014 Astron Environmental Services undertook a Level 1 fauna assessment (and a Level 2 flora and vegetation survey) of the proposed clearing area. At the time, approval to clear the vegetation was not finalised and so, given the time lapse since the previous survey work, Cleanaway have requested that the previous fauna assessment be reviewed and updated using current data. This report details the results of this review.

The defined survey area is comprised of the proposed clearing area in addition to a 50 metre buffer (to be retained) along the eastern boundary of Lot 2 and the Dardanup Conservation Park (Figure 2). The survey area has a total extent of about 8.7 ha.

Information obtained as part of this fauna assessment report will be used in conjunction with other environmental investigations to guide project planning and will also be used in the formulation of management plans, both of which will aim to minimise potential environmental impacts. The information presented may also be used by regulatory authorities to assess the potential impact of the proposal on fauna and fauna habitats at the site during the project evaluation and approval process as required.

2. SCOPE OF WORKS

The scope of works was defined as:

- A general assessment of the presence/potential occurrence of specially protected fauna species;
- Black Cockatoo Habitat Assessment
 - Black Cockatoo Breeding Habitat confirm the number of previously identified potential habitat trees with hollows (based on findings of the 2014 Astron report). Within trees identified as containing hollows, confirm if there is any actual evidence of use by black cockatoos.
 - Black Cockatoo Foraging habitat discuss quality of foraging habitat and evidence of use by black cockatoos.
 - Black Cockatoo Roosting confirm if there is any evidence of black cockatoos roosting within trees on site.

- Western Ringtail Possum Assessment
 - Carry out a targeted day and night survey for evidence of western ringtail possum (dreys, scats and individuals);
- Compile a report detailing methods and results.

Note: For the purposes of this proposal the term black cockatoo is in reference to Baudin's black cockatoo *Calyptorhynchus baudinii*, Carnaby's black cockatoo *Calyptorhynchus latirostris* and the forest red-tailed black cockatoo *Calyptorhynchus banksii naso*.

3. METHODS

3.1 LITERATURE REVIEW – FAUNA SPECIES OF CONSERVATION SIGNIFICANCE

A list of conservation significant fauna recorded or likely to occur within the survey area has been compiled by a review of available databases and literature including, but not limited to the following data sources:

- Department of Biodiversity, Conservation and Attractions (DBCA) Threatened Fauna Database (NatureMap) (DBCA 2021). A 15 km buffer around the survey area was applied to capture previous fauna records within the immediate vicinity;
- EPBC Act Protected Matters database for fauna of national environmental significance (DAWE 2021). The minimum buffer (1 km) was applied to this search as the databases contains distribution data (areas) and not actual fauna records; and
- Literature search and review of other fauna surveys in the vicinity.

The conservation status of each species has been based on current lists produced under Federal and State Acts (EPBC Act and the *Biodiversity Conservation Act 2016 (BC Act)*), those species recognised under international treaties (CAMBA, JAMBA and the Bonn Convention) and Priority Fauna (as listed by the DBCA).

3.2 FIELD SURVEYS

The field component of the fauna assessment was carried out by Greg Harewood (Zoologist) and consisted of a daytime reconnaissance survey (24 March 2021) and nocturnal spotlighting (31 March 2021) as described in the sections below.

3.2.1 FAUNA HABITAT ASSESSMENT

The objective of the habitat assessment was to assess if it were likely that species of conservation significance would utilise the habitats identified within the survey area.

During the field survey, fauna habitats within the survey area were assessed, and specific elements identified, which informed the likelihood of listed conservation significant species utilising the area and fauna habitat significance.

Vegetation units, landforms and soils observed during the site reconnaissance survey were used to define broad fauna habitat types across the survey area.

3.2.2 FAUNA OBSERVATIONS

The aim of this part of the assessment was to obtain enough information to assess the likely significance of the survey area to fauna species of conservation significance.

Based on the results of the literature review, evidence of the presence or likely presence of fauna species of conservation significance known to or likely to frequent the general area was searched for and recorded during the field survey.

This included but was not limited to:

- Undertaking a series of transects across the survey area.
- Searching for evidence (i.e. individuals, tracks, scats, calls) of potential conservation significant species under logs, rocks and leaf litter.
- Observing bird species with binoculars.

These observations were supplemented with the use of motion sensing, infrared "camera traps" and a "bat detector" as described below.

Ten motion sensing, infrared "camera traps" (Acorn model LTI 5210A) were placed within the survey area on the 24 March 2021. These were retrieved on the 31 March 2021 (eight days of deployment). The camera traps were set to take three consecutive pictures when triggered, with a five second time lapse before any subsequent trigger event. The location of each camera trap is shown in Figure 3.

All pictures were examined and fauna species, where possible, identified. Only one image of each species taken on any one day was documented as a record.

Two nights (23 and 24 March 2021) of acoustic bat call recordings were undertaken using a Wildlife Acoustics SM2+ Bat Detector. The recordings were commenced at sunset and continued until sunrise the following day. The recording locations are shown in Figure 3.

The bat detector converts ultrasonic echolocation signals produced by bats into audible electronic signals that are then recorded. The recordings were later processed by Bob Bullen (Bat Call WA Pty Ltd) to determine the presence of species-specific calls.

Fauna observations made by Astron during their field survey work in November 2014 (Astron 2014) have also been incorporated into the data set.

3.2.3 BLACK COCKATOO HABITAT ASSESSMENT

The following methods were employed to comply with the defined scope of works and are based on Commonwealth of Australia (2012) guidelines which state that surveys for Carnaby's, Baudin's and forest red-tailed black cockatoo habitat should:

- be done by a suitably qualified person with experience in vegetation or cockatoo surveys, depending on the type of survey being undertaken;
- maximise the chance of detecting the species' habitat and/or signs of use;
- determine the context of the site within the broader landscape—for example, the amount and quality of habitat nearby and in the local region (for example, within 12 km);
- account for uncertainty and error (false presence and absences); and
- include collation of existing data on known locations of breeding and feeding birds and night roost locations.

The Commonwealth of Australia (2012) places habitats used by Black Cockatoos into the following three categories:

- Breeding Habitat;
- Foraging Habitat; and
- Night Roosting Habitat.

3.2.3.1 Breeding Habitat Assessment

As part of this assessment all previously identified habitat trees containing possible large hollows (17 in total) deemed "potentially suitable for breeding purposes" (Astron 2014) were re-inspected and specific details on any hollows present recorded. Some additional trees that appeared to contain possible large hollows were also reviewed (three in total). The assessment included but was not limited to recording specific details on any evidence of actual use (e.g. significant chew marks around hollow entrances).

Where practical to do so a drone (DJI Mavic Air) was used to examine and photograph each potential hollow at close range to assist in determining suitability and to aid in identifying any signs of current or previous use by black cockatoos.

Identified hollows have initially been placed into one of three categories based on the type of hollow entry (Birdlife Australia 2018):

- Chimney: the hollow entry faces directly upwards in the end of the trunk;
- Spout: hollow entry which is at the end of a broken branch; or
- Side: the entry is directly into the side of the trunk or a branch with no protrusions.

For the purpose of this review, hollows have then been placed into one of seven categories based on the observable characteristics of each hollow. The categories used were:

- Confirmed Hollow: Black cockatoos observed utilising the hollow for breeding purposes;
- Chewed Hollow: The hollow shows signs of chewing ("chipping" around or near entrance and/or internally) attributed to black cockatoo activity (in most cases indicating nesting activity, but in some cases possibly marks left by black cockatoos investigating ("prospecting") hollows);
- Unused Hollow: The hollow appears to be of a suitable size for black cockatoos to
 use for nesting, but no conclusive evidence of this activity seen. It should be noted
 that chew marks/chipping are not always evident or present on some hollows that
 have been used for nesting. Hollows classified as "unused" may therefore have
 been used for nesting but cannot be specifically classified as such. Alternatively,
 some "unused" hollows may not be suitable for black cockatoos as a range of
 characteristics, not all of which can be seen or measured, ultimately determined if
 a hollow will ever actually be used;
- Unsuitable Hollow: The hollow has been assessed, based on information obtained, as being unlikely to be suitable for black cockatoos (generally because of the entrance appearing to be too small or because the actual hollow or accommodating branch/tree trunk appears to be too small or as having an unfavourable orientation);
- No Hollow: The tree was not observed to contain any hollows. Generally, this
 would be due to mis-identification from ground level during the initial assessment
 where a feature of the tree appeared to possibly represent a hollow but upon closer
 inspection was found not to qualify as such;
- No Tree Present: A standing tree is no longer present i.e. the original tree has fallen over, been burnt or has been removed/felled.
- Status Unknown: The tree could not be found or was not revisited.

A review of available literature was carried out to determine the location/extent of any known/likely black cockatoo breeding habitat areas in the vicinity of the survey area.

3.2.3.2 Foraging Habitat Assessment

The location and nature of black cockatoo foraging evidence (e.g. chewed fruits around base of trees) observed during the field survey was recorded. The nature and extent of potential foraging habitat present was also documented irrespective of the presence of any actual foraging evidence. Foraging habitat is represented by plant species that are known to provide a food source for black cockatoos. This can be in the form of seeds, flowers and also boring grubs that are extracted from some plant species.

A review of available literature was carried out to determine the location/extent of any known/likely Black Cockatoo foraging habitat areas in the vicinity.

3.2.3.3 Night Roosting Habitat Assessment

Direct and indirect evidence of black cockatoos roosting within trees on site was noted where observed (e.g. branch clippings, droppings or moulted feathers).

A review of available literature was carried out to determine the location/extent of any known/likely black cockatoo roosting habitat areas in the vicinity.

3.2.4 WESTERN RINGTAIL POSSUM ASSESSMENT

3.2.4.1 Daytime Survey

A day time survey to locate and record dreys, obvious tree hollows, scats and individual WRPs was carried out concurrent with the site reconnaissance survey/black cockatoo habitat assessment and involved a series of close spaced traverses on foot across the survey area.

3.2.4.2 Night Time Survey

A single night time survey to locate and record individual WRPs was carried out. This involved a series of transect across the survey area, on foot using a LED head torch.

3.2.4.3 Habitat Assessment

Description and comments on the amount and quality of WRP habitat within the survey area are provided based on observations made during the site surveys.

4. SURVEY LIMITATIONS

No seasonal sampling was carried out as part of this fauna assessment. The conclusions presented are based upon field data and the environmental monitoring and/or testing carried out over a limited period of time and are therefore merely indicative of the environmental condition of the site at the time of the field assessments. It should be recognised that site conditions can change with time.

Lack of observational data on some species should also not necessarily be taken as an indication that a species is absent from the site or does not utilise it for some purpose at times.

During the survey, habitat trees with hollows were searched for. It should be noted that identifying hollows suitable for fauna species from ground level has limitations. Generally, the full characteristics of any hollow seen are not fully evident (e.g. internal dimensions). It is also difficult to locate all hollows within all trees as some are not observable from ground level.

The location of observations was recorded using a handheld GPS. The accuracy of the GPS cannot be guaranteed above a level of about 5 to 10 metres, though it should be noted that in some circumstance the accuracy can increase or decrease beyond this range.

5. RESULTS

5.1 LITERATURE REVIEW – FAUNA SPECIES OF CONSERVATION SIGNIFICANCE

The literature review identified multiple fauna species of conservation significance as potentially occurring in the general area as listed in Table 1. The NatureMap (DBCA 2021) and Protected Matter Search Tool (DAWE 2021) results, used as a primary source for compiling this listing, are held within Appendix B.

Table 1: Conservation significant fauna previously recorded or potentially occurring within the general vicinity of survey area.

	Conservation Status ¹		
Species	BC Act/ DBCA Priori	EPBC Act	
Pouched Lamprey Geotria australis	P3	-	
Carter's Freshwater Mussel Westralunio carteri	S3	VU	
Swan Coastal Plain Shield-backed Trapdoor Spider Idiosoma sigillatum	P3	-	
Western Pygmy Trapdoor Spider Bertmainius opimus	P3	-	
Coastal Plains Skink Ctenotus ora	P3	-	
Australasian Bittern Botaurus poiciloptilus	S2	EN	
Migratory Shorebirds/Marine Species/Wetland Species	Various	Various	
Eastern Osprey Pandion cristatus	S5	Mig, Ma	
Peregrine Falcon Falco peregrinus	S7	-	
Grey Falcon Falco hypoleucos	S3	VU	
Masked Owl Tyto novaehollandiae novaehollandiae	P3	-	
Barking Owl Ninox connivens connivens	P3	-	

¹ See Appendix A for conservation status codes

	Conservation Status ¹			
Species	BC Actl DBCA Priori	EPBC Act		
Blue-billed Duck Oxyura australis	P4	-		
Carnaby`s Black Cockatoo Calyptorhynchus latirostris	S2	EN		
Baudin`s Black Cockatoo Calyptorhynchus baudinii	S2	EN		
Forest Red-tailed Black Cockatoo Calyptorhynchus banksii naso	S3	VU		
Fork-tailed Swift Apus pacificus	S5	Mig		
Grey Wagtail Motacilla cinerea	S5	Mig		
Chuditch Dasyurus geoffroii	S3	VU		
Quenda Isoodon fusciventer	P4	-		
South-western Brush-tailed Phascogale Phascogale tapoatafa wambenger	S6	-		
Western Ringtail Possum Pseudocheirus occidentalis	S1	CR		
Quokka Setonix brachyurus	S3	VU		
Woylie Bettongia penicillata ogilbyi	S1	EN		
Western Brush Wallaby Notamacropus irma	P4	-		
Water Rat Hydromys chrysogaster	P4	-		
Western False Pipistrelle Falsistrellus mackenziei	P4	-		

5.2 FIELD SURVEYS

5.2.1 FAUNA HABITAT ASSESSMENT

The survey area has a total extent of about 8.7 ha most of which contains vegetation of some type (Figure 2). Astron identified one broad fauna habitat type within the survey area which is described as a "jarrah-marri woodland on the mid to upper slopes" (Astron 2014). More specifically the vegetation consists of a woodland/low woodland of jarrah and marri over an open/tall open shrubland over an open/low open shrubland over grassland/open sedgeland on a dark brown to lateritic loam. The vegetation present is similar in composition and are contiguous with the adjacent Dardanup Conservation Park, though in a more degraded in condition (Astron 2014).

Example images of the fauna habitat present are provided in Table 2.

Table 2: Example Images of the Fauna Habitat within the Survey Area

Woodland/low woodland of Jarrah and Marri over an open to tall open shrubland over an open to low open shrubland over grassland/open sedgeland on dark brown to lateritic loam Example Images Woodland/low woodland of Jarrah and Marri over an open to tall open shrubland over an open to low open shrubland over grassland/open sedgeland on dark brown to lateritic loam

Overall, the single broadly defined fauna habitat present appears to be degraded from its original natural state, a consequence of historical livestock grazing, logging activities and frequent fires with much of the vegetation being regrowth, with many relatively small trees/saplings being present. There is also a distinct lack of midstorey vegetation such as banksia, peppermint and other low woodland species generally found in similar vegetation types which lower the sites habitat value to some species.

The total fauna assemblage within the survey area itself is therefore likely to be depauperate as a consequence. As this relatively small parcel of vegetation directly adjoins the Dardanup Conservation Park/State Forest it may nonetheless be utilised (if only infrequently) by a range of fauna species that would otherwise not persist in such a small, degraded remnant.

5.2.2 FAUNA OBSERVATIONS

To date 38 fauna species have been recorded within the survey area during the various assessments carried out (i.e. Astron in November 2014 and this assessment - March 2021) either by direct observation during day and night surveys, secondary signs (e.g. tracks/scats) camera trap records or from bat call recordings.

A full listing of the species observed is held on Appendix C. The majority of fauna recorded are common bird species.

Foraging debris attributed to the forest red-tailed black cockatoo (vulnerable) and Carnaby's black cockatoo (endangered) have been observed at several locations with the survey area during the various assessments and both species have been heard/and or seen. (Note: Astron (2014) report finding foraging debris (chewed marri fruits) which they erroneously attributed to Baudin's black cockatoo, when in fact it is typical of Carnaby's black cockatoo).

Calls of the western false pipistrelle (DBCA Priority 4 species) were recorded during the bat survey carried out in March 2021 (along with five other bat species).

The south-western brush-tailed phascogale (Schedule 6 – BC Act) was recorded at several locations during the camera trap survey carried out in March 2021 (along with five other fauna species).

No evidence of any other fauna species of conservation significance was observed. However, this does not eliminate the potential for some species to still occur, if only infrequently (see Table 5 for an assessment of likelihood of occurrence).

5.2.3 BLACK COCKATOO HABITAT ASSESSMENT

5.2.3.1 Breeding Habitat Assessment

Trees considered potentially suitable for black cockatoos to use as nesting habitat (subject to a suitable hollow being present and other factors) found within the survey area comprised the following species:

- Marri Corymbia calophylla;
- Jarrah Eucalyptus marginata; and
- Dead Unidentified Eucalyptus spp.

Astron (2014) identified 80 habitat trees within the survey area (i.e. trees with a DBH >50cm). Of the 80 trees recorded, Astron assessed 17 as possibly containing hollows potentially suitable for black cockatoos. (Note One additional habitat tree, not previously recorded has been added to the data set – making 81 habitat trees in total).

These 17 trees and three additional trees were examined in detail with a drone (where possible). The results of this review are summarised in the table below. Additional details

and photographs are contained in appendix D. The locations of habitat trees are shown in Figure 4.

Table 3: Summary – Habitat Tree Review

Tree ID	Review Status (BC Hollow)	Justification
5	Unsuitable Hollows.	Dead marri with a side entry hollow. The hollow has a relatively large entrance but appears to be too small internally for a black cockatoo to use for nesting purposes. No evidence of use by fauna of any type.
13	Unsuitable Hollows.	Marri with a possible side entry/spout type hollow and a possible large side entry hollow. Neither hollow appeared suitable with one appearing to be too small and the other having no depth. No evidence of use by fauna of any type.
18	Unsuitable Hollow.	Marri with a possible upward facing spout type hollow. The hollow was found to have two entrances, both of which are too small for black cockatoos. No evidence of use by fauna of any type
24	Unsuitable Hollow.	Marri with sever possible side entry hollows. All but one hollow was found to be non-existent. The single side entry hollow's entrance appears to be too small for black cockatoos. Some chew marks suggest possible galah activity though not conclusive.
29	Chewed Hollow.	Marri with possible side entry/spout type hollow. The hollow was found to have depth and also appeared to have chew marks near the entrance suggesting black cockatoo activity.
37	Unsuitable Hollow/No Hollow.	Large near dead jarrah with possible large chimney/spout type hollow. The hollow was however found to have no depth when examined with a drone. Several much smaller possible spout type hollows in dead branches. No evidence of use by fauna of any type.
40	Unsuitable Hollow.	Marri with near horizontal spout type hollows. The hollow appears to have some depth but the fact that it is horizontal makes it unfavourable for black cockatoos to use for nesting purposes. No evidence of use by fauna of any type.
41	Unsuitable Hollow.	Jarrah with a side entry/spout type hollow. The hollow appears to have some depth but only provides entry into a relatively small branch/trunk of a size unsuitable for black cockatoos to use for nesting purposes. No evidence of use by fauna of any type.
42	Unsuitable Hollow.	Marri with a side entry/spout type hollow. The hollow appears to have some depth but only provides entry into a relatively small trunk of a size unsuitable for black cockatoos to use for nesting purposes. No evidence of use by fauna of any type.
43	Unsuitable Hollow.	Marri with a side entry type hollow. The hollow only provides entry into a relatively small branch of a size unsuitable for black cockatoos to use for nesting purposes. No evidence of use by fauna of any type.
45	Unsuitable Hollows.	Jarrah with two side entry type hollows. Both hollows only provide entry into a relatively small branch of a size unsuitable for black cockatoos to use for nesting purposes. No evidence of use by fauna of any type.
46	Unsuitable Hollow.	Marri with a spout type hollow created recently when a branch of the tree broke off. The hollow appears to have a large entrance and some depth but appears too small internally to be considered suitable for black cockatoos to use for nesting purposes. No evidence of use by fauna of any type.
47	No Hollow.	Marri with a possible side entry hollow. The hollow was found to be non-existent when examined with a drone.
59	No Hollow.	Jarrah with possible chimney type hollow. The hollow was found to be non-existent when examined with the drone.
62	Unsuitable Hollow.	Marri with a chimney type hollow. The hollow appears to be very shallow/open and is therefore considered unsuitable for black cockatoos to use for nesting purposes. No evidence of use by fauna of any type.

Tree ID	Review Status (BC Hollow)	Justification
69	Unsuitable Hollow.	Marri with a chimney type hollow. The hollow appears to be very shallow/open and is therefore considered unsuitable for black cockatoos to use for nesting purposes. No evidence of use by fauna of any type.
74	Unused Hollow	Marri with a chimney type hollow. The hollow has a large entrance and appears to be quite deep and therefore it must be considered potentially suitable for black cockatoos to use for nesting purposes. No evidence of use by fauna of any type.
77	Unsuitable Hollow	Marri with a chimney type hollow. The hollow appears to be very shallow/open and is therefore considered unsuitable for black cockatoos to use for nesting purposes. No evidence of use by fauna of any type.
78	Unused Hollows	Marri with a two possible side entry type hollows possibly joined. Both hollows appear to be suitable (size and orientation) to be classified as potentially suitable for black cockatoos to use for nesting purposes. No evidence of use.
81	Unsuitable Hollows	Near dead jarrah with a possible chimney type hollow. This hollow was found to be non-existent when examined with a drone. Several much smaller possible spout type hollows in dead branches.

Of the 20 trees examined only three appeared to contain hollows possibly suitable for black cockatoos to use for nesting purposes. Hollows in other trees were assessed as being unsuitable (i.e. too small or with an unfavourable orientation) or in some cases no hollow was found to be present.

Of the three trees assessed as having hollows possibly suitable for black cockatoos to use for nesting purposes only one showed any evidence of past use (Tree 29). This evidence was in the form of significant chewing around the hollows entrance.

It should be noted that not all the identified habitat trees will necessarily require clearing as the survey area is larger than the currently proposed clearing footprint. For example, Tree 29, which shows evidence of use by black cockatoos is outside the proposed clearing footprint and therefore will not be directly impacted on.

Based on available mapping, there is approximately 18,800 ha of remnant native vegetation within 12 km of the survey area (DPIRD 2020). Much of this is likely to contain "potential" breeding habitat as defined by DAWE (i.e. suitable tree species with a DBH \geq 50cm).

5.2.3.2 Foraging Habitat Assessment

The following flora species are known to be or are potentially used as a direct food source (e.g. seeds, flowers, nectar, bark or grubs) by one or more species of black cockatoo and have been recorded within the survey area:

- Marri Corymbia calophylla;
- Jarrah Eucalyptus marginata;
- Couch Honeypot Dryandra Banksia dallanneyi;

- Honeybush Hakea lissocarpha;
- Kingia Kingia australis;
- Snottygoble Persoonia longifolia
- Peppermint Agonis flexuosa; and

It should be noted that some of the above-mentioned species (e.g. Kingia and peppermint) while foraged upon on occasions would make up only a small proportion of any one bird's diet relative to more favoured plant species such as marri. Some plant species are also only represented by a small number of specimens and therefore do not contribute to the overall foraging resource to a significant degree.

During the March 2021 assessment evidence of black cockatoos foraging was observed at a small number of locations. This evidence was mainly in the form of chewed fruits from marri. This foraging activity was attributed to the forest red-tailed black cockatoo.

During their assessment in the spring of 2014 Astron also recorded foraging evidence which was attributed to the forest red-tailed black cockatoo and Carnaby's black cockatoo.

Examples of the foraging debris observed are provided in Table 4.

Table 4: Foraging Evidence Examples

Foraging Evidence Description	Example Image
Marri fruits – foraging activity attributed to the Forest Redtailed Black Cockatoo (recorded March 2021).	
Marri fruits – foraging activity attributed to Carnaby's Black Cockatoo (recorded Nov 2014 – Astron).	

Given the dominance of jarrah and marri across almost the entire survey area all of the site can be regarded as representing quality foraging habitat (~8.7 ha in total, ~7.4 ha within the proposed clearing area).

Based on available mapping there is about 18,800 ha of remnant native vegetation within 12 km of the survey area (DPIRD 2020). Much of this is likely to represent black cockatoo foraging habitat of some type.

5.2.3.3 Night Roosting Habitat Assessment

No evidence of black cockatoos roosting within trees located within the survey area was observed during the survey period. It is difficult to determine if trees or groves of trees within the survey area represent potential roosting habitat as a range of factors, not all of which can be observed, determine suitability. Some of the larger trees may be suitable for roosting but as indicated no actual evidence of use was seen.

A review of the 2019 Great Cocky Count database shows no documented roost sites within the survey area. The 2019 Great Cocky Count recorded the closest active roost, approximately 2.1 kilometres east of the survey area (Site ID: CAPFERR001). This roost was being used by 34 forest red-tailed black cockatoos during the April 2019 survey (Peck *et al.* 2019). Another six documented roost sites (but not necessarily in current use) occur within 12 km of the survey area.

5.2.4 WESTERN RINGTAIL POSSUM ASSESSMENT

5.2.4.1 Daytime Survey

No evidence of western ringtail possums (scats, dreys or individuals) was observed during the day survey within the survey area.

5.2.4.2 Night Time Survey

No western ringtail possums were detected during the nocturnal survey. Two common brush-tailed possums were observed.

5.2.4.3 Habitat Assessment

The survey area is comprised of a jarrah marri woodland which shows a distinct lack of associated midstory vegetation such as peppermint, banksia, and sheoak. Western ringtail possums show a preference for relatively dense midstory vegetation and as such the survey area appears to represent marginal habitat for the species which in part explains their apparent absence from the survey area. Western ringtail possums are known from nearby surrounding areas (Greg Harewood pers. obs.) and therefore it is possible that individuals of the species may occur on occasions despite the apparent poor quality of the habitat present.

6. CONSERVATION SIGNIFICANT FAUNA SPECIES

Based on the information gathered during the site reconnaissance survey and the documented distribution and habitat preferences of the species of conservation significance identified as potentially being present in the general area, their likelihood of occurrence has been assessed. A summary of this assessment is presented in Table 5.

Table 5: Likelihood of Occurrence – Fauna Species of Conservation Significance

Species	Conservation Status		Habitat Preferences	Habitat Present	Likelihood of	Comments/Possible Impacts
	BC Act/ DBCA Priority	EPBC Act			Occurrence	
Pouched Lamprey Geotria australis	P3	-	This species lives in mud burrows in the upper reaches of coastal streams for the first 4 years of life until migrating to the sea. Adults migrate up to 60km upstream during spawning.	No	Would Not Occur.	No suitable habitat. No impact on this species will occur.
Carter's Freshwater Mussel Westralunio carteri	S3	VU	Occurs in greatest abundance in slower flowing streams with stable sediments that are soft enough for burrowing amongst woody debris and exposed tree roots.	No	Would Not Occur.	No suitable habitat. No impact on this species will occur.
Swan Coastal Plain Shield- backed Trapdoor Spider Idiosoma sigillatum	P3	-	Burrows of this species usually found in <i>Banksia</i> woodland and heathland on sandy soils.	No	Would Not Occur.	No suitable habitat. No impact on this species will occur.
Western Pygmy Trapdoor Spider Bertmainius opimus	P3	-	Poorly documented - Found in mesic habitats. The species makes shallow burrows in the bark of trees and in the mossy banks of creeks.	No	Would Not Occur.	No suitable habitat. No impact on this species will occur.
Coastal Plains Skink Ctenotus ora	P3	-	Sandy substrates with low vegetation (including heath) in open <i>Eucalyptus/Corymbia</i> woodland over <i>Banksia</i> .	No	Would Not Occur.	No suitable habitat. No impact on this species will occur.
Australasian Bittern Botaurus poiciloptilus	S1	EN	Freshwater wetlands, occasionally estuarine; prefers heavy vegetation such as beds of tall dense <i>Typha, Baumea</i> and sedges in freshwater swamps.	No	Would Not Occur.	No suitable habitat. No impact on this species will occur.
Migratory Shorebirds/Wetland Species/Marine Species (various reptiles, birds and mammals)	S5, Various	Ma, Mig, Various	Varies between species but includes open ocean, and permanent/temporary wetlands varying from billabongs, swamps, lakes, floodplains, sewerage farms, saltwork ponds, estuaries, lagoons, mudflats sandbars, pastures, airfields, sports fields and lawns.	No	Would Not Occur.	No suitable habitat. No impact on these species will occur.
Blue-billed Duck Oxyura australis	P4	-	Well vegetated freshwater swamps, large dams and lakes, winters on more open water. Occasionally salt lakes and estuaries freshened by floodwaters.	No	Would Not Occur.	No suitable habitat. No impact on this species will occur.
Eastern Osprey Pandion haliaetus	S5	Ma, Mig	Coasts, estuaries, bays, inlets, islands, and surrounding waters, coral atolls, reefs, lagoons, rock cliffs and stacks. Ascends larger rivers.	No	Would Not Occur.	No suitable habitat. No impact on this species will occur.
Peregrine Falcon Falco peregrinus	S7	-	Diverse from rainforest to arid shrublands, from coastal heath to alpine Mainly about cliffs along coasts, rivers and ranges and about wooded watercourses and lakes.	Yes	Possibly Occurs.	This species is uncommon but the survey area may represent part of a larger home range used by individuals of this species. No significant impact on this species anticipated.

Grey Falcon Falco hypoleucos	S3	VU	Frequents timbered lowland plains, particularly acacia shrublands that are crossed by tree-lined water courses mainly where annual rainfall is less than 500 mm	No	Would Not Occur.	No suitable habitat. No impact on this species will occur.
Masked Owl (SW population) Tyto n. novaehollandiae	P3	-	Roosts and nests in heavy forest, hunts over open woodlands and farmlands.	Yes	Possibly Occurs.	This species is uncommon but may occur, if only occasionally. No significant impact on this species anticipated.
Barking Owl Ninox connivens connivens	P3	-	Dense vegetation, especially forest and thickets of waterside vegetation such as melaleucas. Roosts in tree hollows.	No/Marginal	Unlikely to Occur,	No suitable/very marginal habitat. No impact on this species will occur.
Carnaby`s Black Cockatoo Calyptorhynchus latirostris	S2	EN	Forests, woodlands, heathlands, farms; feeds on Banksia, Hakea and Marri.	Yes	Known to Occur.	Loss/modification of very small areas of habitat. Negligible impact.
Baudin`s Black Cockatoo Calyptorhynchus baudinii	S2	EN	Mainly eucalypt forests where it feeds primarily on the Marri seeds.	Yes	Possibly Occurs.	Loss/modification of very small areas of habitat. Negligible impact.
Forest Red-tailed Black Cockatoo Calyptorhynchus banksii naso	S3	VU	Eucalypt forests, feeds on Marri, Jarrah, Blackbutt, Karri, Sheoak and Snottygobble.	Yes	Known to Occur.	Loss/modification of very small areas of habitat. Negligible impact.
Fork-tailed Swift Apus pacificus	S5	Mig, Ma	Low to very high airspace over varied habitat from rainforest to semi desert.	Yes	Unlikely to Occur, Flyover only on very rare occasions.	May occur very occasionally for brief periods. Entirely aerial. No impact on this species will occur.
Grey Wagtail Motacilla cinerea	S5	Mig, Ma	In Australia, near running water in disused quarries, sandy, rocky streams in escarpments and rainforest, sewerage ponds, ploughed fields and airfields.	No	Would Not Occur.	No suitable habitat. No impact on this species will occur.
Chuditch Dasyurus geoffroii	S3	VU	Forest, mallee shrublands, woodland and desert. The densest populations have been found in riparian jarrah forest.	Yes/Marginal	Possibly Occurs.	May occur very occasionally for brief periods. Habitat marginal in quality. Negligible impact on species status anticipated.
Quenda Isoodon fusciventer	P4	-	Dense scrubby, often swampy, vegetation with dense cover.	No/Marginal	Unlikely to Occur.	The generally sparse groundcover across the survey area suggests this species is unlikely to persist. No impact on this species anticipated.
South-western Brush-tailed Phascogale Phascogale tapoatafa wambenger	S6	-	Dry sclerophyll forests and open woodlands that contain hollow-bearing trees but a sparse ground cover.	Yes	Known to Occur.	Loss/modification of small areas of habitat. Negligible impact on species status anticipated.
Western Ringtail Possum Pseudocheirus occidentalis	S1	CR	Coastal peppermint, Tuart, Jarrah-Marri associations, Sheoak woodland, Eucalypt woodland and Mallee.	No/Marginal	Unlikely to Occur.	Habitat for this species is marginal. Occasional transient individuals only Negligible impact on species status anticipated.
Quokka Setonix brachyurus	S3	VU	Currently restricted to densely vegetated coastal heaths, swamps, riverine habitats including tea-tree thickets on sandy soils along creek systems.	No	Would Not Occur.	This species is locally extinct. No impact on this species will occur.

Woylie Bettongia penicillata ogilbyi	S1	EN	Open sclerophyll forest and woodland with a low, dense, understorey of tussock grasses or woody scrub.	No	Would Not Occur.	This species is locally extinct. No impact on this species will occur.
Western Brush Wallaby Notamacropus irma	P4	-	Open forest or woodland, particularly favouring open, seasonally wet flats with low grasses and open scrubby thickets.	Yes/Marginal	Possibly Occurs.	May occur very occasionally for brief periods. Habitat marginal in quality. Negligible impact on species status anticipated.
Water Rat Hydromys chrysogaster	P4	-	Permanent water, fresh, brackish or marine.	No	Would Not Occur.	There is no suitable habitat for this species in the survey area. No impact on this species will occur.
Western False Pipistrelle Falsistrellus mackenziei	P4	-	Wet sclerophyll forest dominated by karri and in high rainfall zones of the jarrah and marri forest.	Yes	Know to Occur.	Loss/modification of small areas of habitat. Negligible impact on species status.

See Appendix A for conservation status codes

Four vertebrate fauna species of conservation significance (listed as State or Federal threatened/migratory species or as DBCA priority species) were positively identified as utilising the survey area for some purpose during the survey period (or during Astron's Survey -2014):

- Forest Red-tailed Black Cockatoo Calyptorhynchus banksii naso S3 (BC Act),
 Vulnerable (EPBC Act). Several individuals and some foraging evidence attributed
 to this species was found during the surveys (chewed marri fruits). The survey
 area contains potential black cockatoo breeding habitat (trees with a DBH
 >50cm) and the majority of the native vegetation within the survey area
 represents potential foraging habitat for this species. No evidence of
 roosting observed.
- Carnaby's Black-Cockatoo Calyptorhynchus latirostris S2 (BC Act), Endangered (EPBC Act). Several individuals and some foraging evidence attributed to this species was found during the 2014 survey (chewed marri fruits). The survey area contains potential black cockatoo breeding habitat (trees with a DBH >50cm) and the majority of the native vegetation within the survey area represents potential foraging habitat for this species. No evidence of roosting observed.
- South-western Brush-tailed Phascogale *Phascogale tapoatafa wambenger* S6 (BC Act). This species was recorded at several locations during the camera trap survey undertaken in March 2021. Utilises hollow bearing trees for daytime refuge.
- Western False Pipistrelle Falsistrellus mackenziei P4 (DBCA Priority Species)
 Recorded during the bat call survey. All sections of the survey area represent
 potential foraging habitat for this species and any hollow bearing trees represent
 possible day time roost sites.

Several additional species of conservation significance may utilise the survey area for some purpose at times, but their status on-site and/or in the general area is difficult to determine because they were not sighted during the field survey, or evidence of use was not observed. In most cases the species in question probably only occurs occasionally and/or for brief periods:

- Peregrine Falcon Falco peregrinus S7 (BC Act)
 This species potentially utilises some sections of the survey area as part of a much larger home range though only likely to occur infrequently. All areas represent potential foraging habitat for this species. Listed as a potential species based on available information.
- Masked Owl Tyto novaehollandae P3 (DBCA Priority Species)
 Status in the general area is difficult to determine. May utilise woodland areas within and near the survey area for roosting and may forage in more open areas.
 Probably only present occasionally and for short periods. Listed as a potential species based on available information.

- Baudin's Black-Cockatoo *Calyptorhynchus baudinii* S2 (*BC Act*), Endangered (*EPBC Act*).
 - Possibly occurs. The survey area contains potential black cockatoo breeding habitat (trees with a DBH >50cm) and the majority of the native vegetation within the survey area represents potential foraging habitat for this species. No evidence of roosting observed. No evidence of roosting observed. Listed as a potential species based on available information.
- Chuditch *Dasyurus geoffroii* S3 (*BC Act*), Vulnerable (*EPBC Act*)

 Habitat with the survey area itself appears marginal for this species however given the proximity of the Dardanup Conservation Park it may occur occasionally but is unlikely to be specifically attracted to the site.
- Western Brush Wallaby Notamacropus irma P4 (DBCA Priority Species)
 Habitat with the survey area itself appears marginal for this species however given
 the proximity of the Dardanup Conservation Park it may occur occasionally but is
 unlikely to be specifically attracted to the site.

A number of other species of conservation significance (as listed in Table 5), while possibly present in the larger bush remnants in the wider area (e.g. Dardanup Conservation park) are not listed as potentially occurring within the survey area primarily due to a complete lack of suitable habitat (quality and extent) and/or known local/regional extinction.

In cases where some habitat is present and available information indicates at least some probability of the species occurrence, likely impacts are anticipated to be low primarily due to likely low population densities and the relatively small area of clearing required. No overall change in the conservation status of any fauna species currently utilising the survey area is therefore anticipated. While some small, localised residual loss of fauna habitat may occur for some species, regional impacts on the status of any one species are anticipated to be negligible/non-existent.

In this instance impacts are most likely to be related to the loss of a relatively small area habitat (which is relatively common in the wider area) and the potential for some species to be killed or injured during clearing.

7. CONCLUSION

The fauna assessment within the survey area was primarily undertaken to document black cockatoo habitat and to determine the possible presence of western ringtail possums and other conservation significant fauna species and/or their habitat.

Overall, the single broadly defined fauna habitat present appears to be degraded from its original natural state, a consequence of historical livestock grazing, logging activities and frequent fires with much of the vegetation being regrowth, with many relatively small trees/saplings being present. The total fauna assemblage within the survey area itself is therefore likely to be depauperate as a consequence. As this relatively small parcel of vegetation directly adjoins the Dardanup Conservation Park/State Forest it may

nonetheless be utilised (if only infrequently) by a range of fauna species that would otherwise not persist in such a small, degraded remnant.

Foraging debris attributed to the forest red-tailed black cockatoo (vulnerable) and Carnaby's black cockatoo (endangered) have been observed at several locations with the survey area during the various assessments (2014 and/or 2021) and both species have been heard/and or seen within or nearby the survey area also.

Calls of the western false pipistrelle (DBCA Priority 4 species) were recorded during the bat survey carried out in March 2021 (along with five other bat species).

The south-western brush-tailed phascogale (Schedule 6 – BC Act) was recorded at several locations during the camera trap survey carried out in March 2021 (along with five other fauna species).

No evidence of any other fauna species of conservation significance was observed. However, this does not eliminate the potential for some species to still occur, if only infrequently.

A total of 81 potential black cockatoo breeding "habitat trees" (i.e. those with a DBH >50cm) have been identified within the survey area. Three of these trees were found to contain hollows possibly suitable for black cockatoos to use for nesting purposes. Hollows in other trees were assessed as being unsuitable (i.e. too small or with an unfavourable orientation) or in some cases no hollow was found to be present.

Of the three trees assessed as having hollows possibly suitable for black cockatoos to use for nesting purposes only one showed any evidence of past use (Tree 29). This evidence was in the form of significant chewing around the hollows entrance. This particular tree is situated outside of the currently proposed clearing footprint and therefore will not be directly impacted on.

Given the dominance of jarrah and marri across almost the entire survey area all of the site can be regarded as representing quality foraging habitat (~8.7 ha in total, ~7.4 ha within the proposed clearing area). No black cockatoo roost sites were identified within the survey area with the closest a documented roost site being located about 2.1 km east of the survey area.

No evidence of the western ringtail possum was found despite targeted day and night surveys. Habitat for the species within the survey area appears marginal in quality given the absence of a coherent midstory element.

In summary four vertebrate fauna species of conservation significance were positively identified as utilising the survey area:

- Forest Red-tailed Black Cockatoo Vulnerable (WA/Federal);
- Carnaby's Black Cockatoo Endangered (WA/Federal);
- South-western Brush-tailed Phascogale Schedule 6 (WA);

• Western False Pipistrelle – Priority 4 (DBCA Priority Species).

Several additional species of conservation significance may also utilise the survey area, though, as no evidence of their presence was identified during the field survey, their status in the area remains uncertain. In most cases the species in question probably only occurs occasionally and/or for brief periods:

- Peregrine Falcon Schedule 7 (WA);
- Masked Owl Priority 3 (DBCA Priority Species);
- Baudin's Black Cockatoo Endangered (WA/Federal);
- Chuditch Vulnerable (WA/Federal);
- Western Brush Wallaby Priority 4 (DBCA Priority Species)

Potential impacts on these fauna species and fauna in general are anticipated to be low primarily due to the degraded nature of the remnant vegetation present (and anticipated low fauna population densities), and the relatively small area of clearing required. Nonetheless ongoing planning should consider the potential presence of fauna so that any impacts can be further minimised where considered reasonable and practicable.

Given the confirmed presence of several fauna species of conservation significance (and other fauna in general) residing within the of proposed clearing footprint (e.g. southwestern brush-tailed phascogale and common brushtail possum) it is recommended that appropriate management measures (e.g. trapping) be employed prior to and during clearing operations.

8. REFERENCES

Astron Environmental Services (2014). Banksia Road Dardanup Level 2 Flora and Vegetation Survey and Level 1 Fauna Assessment. Unpublished report prepared for Transpacific Industries Group Ltd.

Birdlife Australia (Birdlife) (2018). BirdLife Australia 2018 Black-Cockatoo breeding survey report.

Commonwealth of Australia (2012). EPBC Act Referral guidelines for three threatened Black Cockatoo species: Carnaby's cockatoo (endangered) *Calyptorhynchus latirostris*, Baudin's cockatoo (vulnerable) *Calyptorhynchus baudinii*, Forest Red-tailed Black Cockatoo (vulnerable) *Calyptorhynchus banksii naso*.

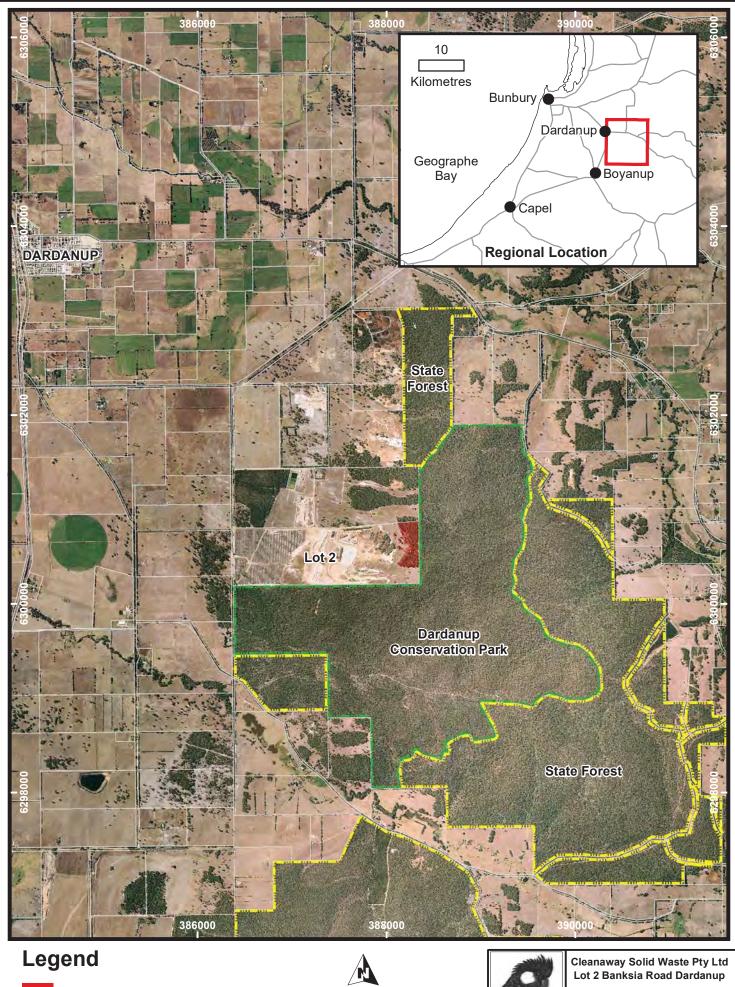
Department of Biodiversity, Conservation and Attractions (DBCA) (2021). NatureMap Database search. "By Circle" Centre 115° 47' 53" E,33° 25' 39" S (plus 5km buffer). Accessed 29/03/2021.

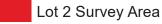
Department of Agriculture, Water and the Environment (DAWE) (2021). EPBC Act Protected Matters Report: "By Point" -33.42761 115.79802 (1 km Buffer). Available from: http://www.environment.gov.au. Accessed 29/03/2021.

Department of Primary Industries and Regional Development (DPIRD) Geographic Information Services (2020). Native Vegetation Extent (DPIRD-005) (Western Australia) Shapefile - https://catalogue.data.wa.gov.au/dataset/native-vegetation-extent.

Peck, A., Barrett, G. & Williams, M. (2019). The 2019 Great Cocky Count: a community-based survey for Carnaby's Black-Cockatoo (*Calyptorhynchus latirostris*), Baudin's Black-Cockatoo (*Calyptorhynchus baudinii*) and Forest Red-tailed Black-Cockatoo (*Calyptorhynchus banksii naso*). BirdLife Australia, Floreat, Western Australia.

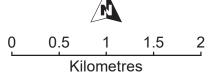
FIGURES





Conservation Park

State Forest





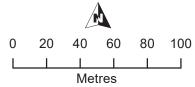
Subject Site and Surrounds

Projection/Coordinate System: UTM/MGA Zone 50 | Figure: 1







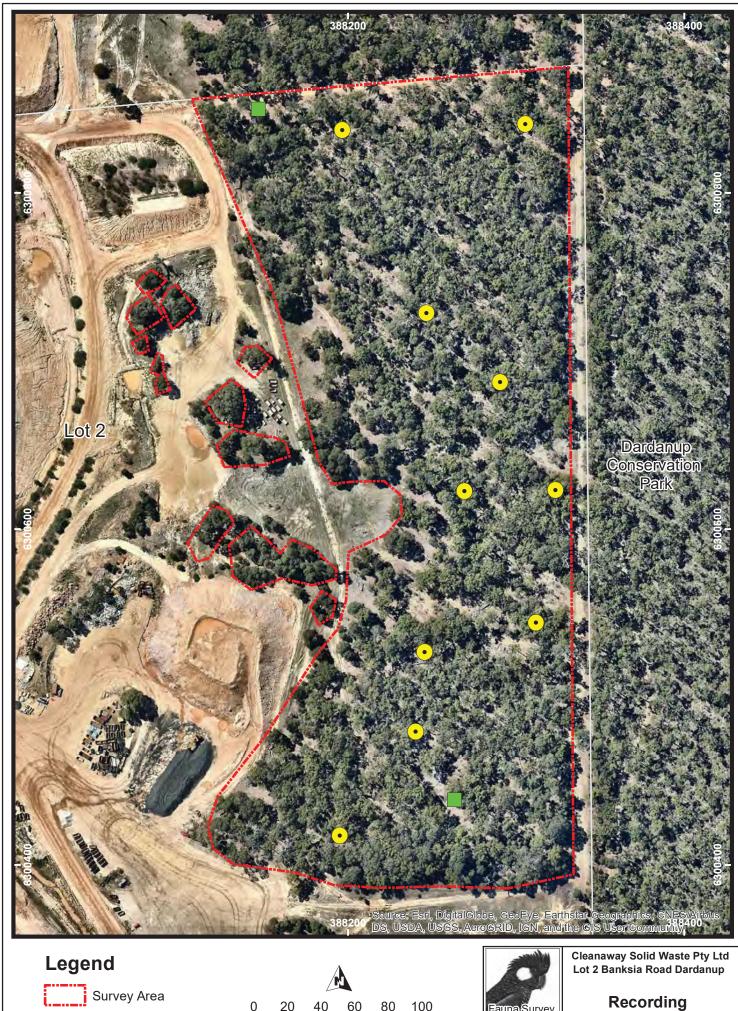




Survey Area Aerial Photograph

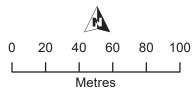
Scale: 1:2,250

Projection/Coordinate System: UTM/MGA Zone 50 Figure: 2





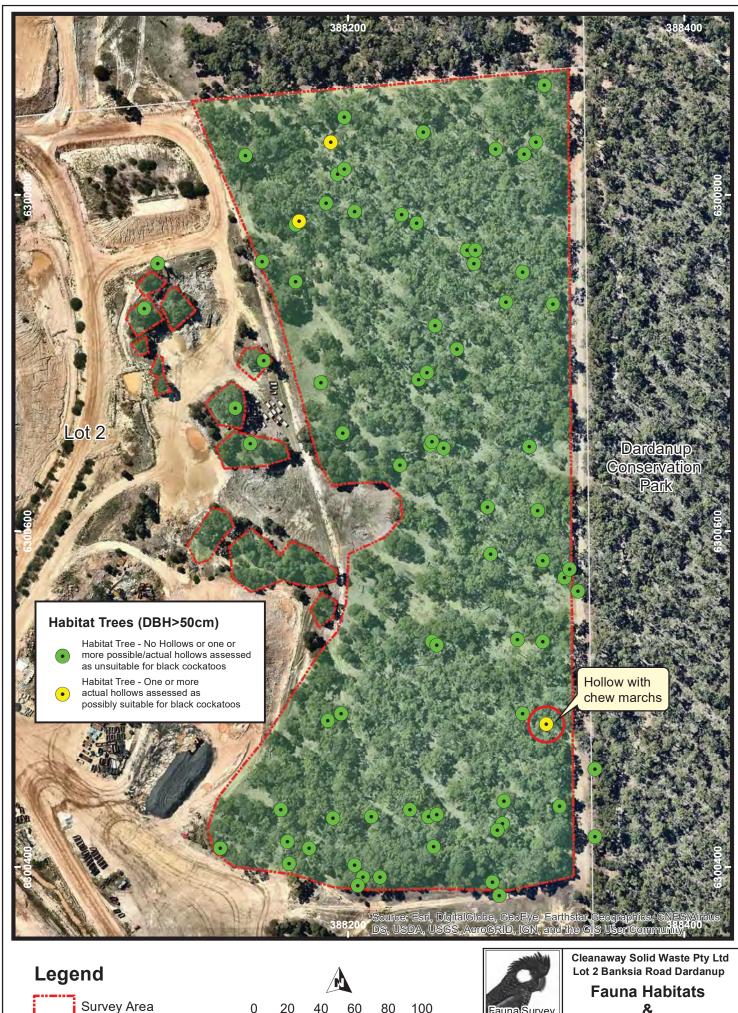
Camera Trap



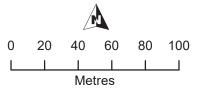


Locations

Scale: 1:2,250 Projection/Coordinate System: UTM/MGA Zone 50 Figure: 3









Date: March 2021 Scale: 1:2,250

Habitat Trees (DBH >50cm)

Projection/Coordinate System: UTM/MGA Zone 50 Figure: 4

APPENDIX A

CONSERVATION CATEGORIES

EPBC Act (1999) Threatened Fauna Categories

Threatened fauna may be listed under Section 178 of the *Environment Protection and Biodiversity Conservation Act 1999 (EPBC Act)* in any one of the following categories:

Category	Code	Description
Extinct	E	There is no reasonable doubt that the last member of the species has died.
*Extinct in the wild	EW	A species (a) is known only to survive in cultivation, in captivity or as a naturalised population well outside its past range; or (b) has not been recorded in its known and/or expected habitat, at appropriate seasons, anywhere in its past range, despite exhaustive surveys over a time frame appropriate to its life cycle and form.
*Critically Endangered	CE	A species is facing an extremely high risk of extinction in the wild in the immediate future.
*Endangered	EN	A species: (a) is not critically endangered; and (b) is facing a very high risk of extinction in the wild in the near future.
*Vulnerable	VU	A species (a) is not critically endangered or endangered; and (b) is facing a high risk of extinction in the wild in the medium-term future.
Conservation Dependent	CD	A species is the focus of a specific conservation program the cessation of which would result in the species becoming vulnerable, endangered or critically endangered
*Migratory	Migratory	(a) all migratory species that are: (i) native species; and (ii) from time to time included in the appendices to the Bonn Convention; and (b) all migratory species from time to time included in annexes established under JAMBA, CAMBA and ROKAMBA; and (c) all native species from time to time identified in a list established under, or an instrument made under, an international agreement approved by the Minister.
Marine	Ма	Species in the list established under s248 of the EPBC Act

Note: Only species in those categories marked with an asterix are matters of national environmental significance (NES) under the *EPBC Act*.

Wildlife Conservation (Specially Protected Fauna) Notice 2018 Categories

Published as Specially Protected under the *Wildlife Conservation Act 1950*, and listed under Schedules 1 to 7 of the Wildlife Conservation (Specially Protected Fauna) Notice.

The assessment of the conservation status of these species is based on their national extent and ranked according to their level of threat using IUCN Red List categories and criteria as detailed below.

Category	Code	Description
Schedule 1 (S1) Critically Endangered species	CR	Threatened species considered to be facing an extremely high risk of extinction in the wild in the immediate future.
Schedule 2 (S2) Endangered species	EN	Threatened species considered to be facing a very high risk of extinction in the wild in the near future.
Schedule 3 (S3) Vulnerable species	VU	Threatened species considered to be facing a high risk of extinction in the wild in the medium-term future.
Schedule 4 (S4) Presumed extinct species	EX	Species which have been adequately searched for and there is no reasonable doubt that the last member of the species has died.
Schedule 5 (S5) Migratory birds protected under an international agreement	MI	Fauna that periodically or occasionally visit Australia or an external Territory or the exclusive economic zone; or Birds that are subject to an agreement between the government of Australia and the governments of Japan (JAMBA), China (CAMBA) and The Republic of Korea (ROKAMBA), and the Bonn Convention, relating to the protection of migratory birds.
Schedule 6 (S6) Fauna that is of special conservation need as conservation dependent fauna	CD	Fauna of special conservation need being species dependent on ongoing conservation intervention to prevent it becoming eligible for listing as threatened.
Schedule 7 (S7) Other specially protected fauna.	os	Fauna otherwise in need of special protection to ensure their conservation.

Western Australian DBCA Priority Fauna Categories

Possibly threatened species that do not meet survey criteria, or are otherwise data deficient, are added to the Priority Fauna under Priorities 1, 2 or 3. These three categories are ranked in order of priority for survey and evaluation of conservation status so that consideration can be given to their declaration as threatened flora or fauna.

Species that are adequately known, are rare but not threatened, or meet criteria for near threatened, or that have been recently removed from the threatened species or other specially protected fauna lists for other than taxonomic reasons, are placed in Priority 4. These species require regular monitoring.

Assessment of Priority codes is based on the Western Australian distribution of the species, unless the distribution in WA is part of a contiguous population extending into adjacent States, as defined by the known spread of locations.

Category	Code	Description
Priority 1 (P1) Poorly Known Species.	P1	Species that are known from one or a few locations (generally five or less) which are potentially at risk. All occurrences are either: very small; or on lands not managed for conservation, e.g. agricultural or pastoral lands, urban areas, road and rail reserves, gravel reserves and active mineral leases; or otherwise under threat of habitat destruction or degradation. Species may be included if they are comparatively well known from one or more locations but do not meet adequacy of survey requirements and appear to be under immediate threat from known threatening processes. Such species are in urgent need of further survey.
Priority 2 (P2) Poorly Known Species.	P2	Species that are known from one or a few locations (generally five or less), some of which are on lands managed primarily for nature conservation, e.g. national parks, conservation parks, nature reserves and other lands with secure tenure being managed for conservation. Species may be included if they are comparatively well known from one or more locations but do not meet adequacy of survey requirements and appear to be under threat from known threatening processes. Such species are in urgent need of further survey.
Priority 3 (P3) Poorly Known Species.	P3	Species that are known from several locations and the species does not appear to be under imminent threat, or from few but widespread locations with either large population size or significant remaining areas of apparently suitable habitat, much of it not under imminent threat. Species may be included if they are comparatively well known from several locations but do not meet adequacy of survey requirements and known threatening processes exist that could affect them. Such species are in need of further survey.
Priority 4 (P4) Rare, Near Threatened and other species in	P4	 (a) Rare: Species that are considered to have been adequately surveyed, or for which sufficient knowledge is available, and that are considered not currently threatened or in need of special protection, but could be if present circumstances change. These species are usually represented on conservation lands. (b) Near Threatened: Species that are considered to have been adequately surveyed and that are close to qualifying for Vulnerable, but are not listed
need of monitoring.		as Conservation Dependent. (c) Species that have been removed from the list of threatened species during the past five years for reasons other than taxonomy.

^{*}Species includes all taxa (plural of taxon - a classificatory group of any taxonomic rank, e.g. a family, genus, species or any infraspecific category i.e. subspecies or variety, or a distinct population).

IUCN Red List Threatened Species Categories

The *IUCN Red List of Threatened Species* $^{\text{TM}}$ is a checklist of taxa that have undergone an extinction risk assessment using the *IUCN Red List Categories and Criteria*.

Categories are summarized below.

Category	Code	Description
Extinct	EX	Taxa for which there is no reasonable doubt that the last individual has died.
Extinct in the Wild		Taxa which is known only to survive in cultivation, in captivity or and as a naturalised population well outside its past range and it has not been recorded in known or expected habitat despite exhaustive survey over a time frame appropriate to its life cycle and form.
Critically Endangered	CR	Taxa facing an extremely high risk of extinction in the wild.
Endangered	EN	Taxa facing a very high risk of extinction in the wild.
Vulnerable	VU	Taxa facing a high risk of extinction in the wild.
Near Threatened	NT	Taxa which has been evaluated but does not qualify for CR, EN or VU now but is close to qualifying or likely to qualify in the near future.
Least Concern	LC	Taxa which has been evaluated but does not qualify for CR, EN, VU, or NT but is likely to qualify for NT in the near future.
Data Deficient	DD	Taxa for which there is inadequate information to make a direct or indirect assessment of its risk of extinction based on its distribution and/or population status.
Not Evaluated	NE	Taxa which has not been evaluated.

A full list of categories and their meanings are available at:

http://www.iucnredlist.org/technical-documents/categories-and-criteria/2001-categories-criteria

APPENDIX B

NATUREMAP DATABASE SEARCH
AND
PROTECTED MATTERS SEARCH TOOL RESULTS



NatureMap Species Report

Created By Greg Harewood on 29/03/2021

Kingdom Animalia

Current Names Only Yes

Core Datasets Only Yes

Method 'By Circle'

Centre 115° 47' 53" E,33° 25' 39" S

Buffer 15km

Group By Species Group


Species Group	Species	Records
Amphibian Bird Fish Invertebrate Mammal Reptile	10 153 3 87 32 33	84 5605 19 305 2615 172
TOTAL	318	8800

Name ID Species Name

Naturalised Conservation Code ¹Endemic To Query Area

Amphibian		
1.	25398 Crinia georgiana (Quacking Frog)	
2.	25399 Crinia glauerti (Clicking Frog)	
3.	25400 Crinia insignifera (Squelching Froglet)	
4.	25401 Crinia pseudinsignifera (Bleating Froglet)	
5.	25404 Geocrinia leai (Ticking Frog)	
6.	25410 Heleioporus eyrei (Moaning Frog)	
7.	25411 Heleioporus inornatus (Whooping Frog)	
8.	25415 Limnodynastes dorsalis (Western Banjo Frog)	
9.	25378 Litoria adelaidensis (Slender Tree Frog)	
10.	25388 Litoria moorei (Motorbike Frog)	
Bird		
11.	24260 Acanthiza apicalis (Broad-tailed Thornbill, Inland Thornbill)	
12.	24261 Acanthiza chrysorrhoa (Yellow-rumped Thornbill)	
13.	24262 Acanthiza inornata (Western Thornbill)	
14.	24560 Acanthorhynchus superciliosus (Western Spinebill)	
15.	25535 Accipiter cirrocephalus (Collared Sparrowhawk)	
16.	25536 Accipiter fasciatus (Brown Goshawk)	
17.	25537 Accipiter novaehollandiae (Grey Goshawk)	
18.	25755 Acrocephalus australis (Australian Reed Warbler)	
19.	41323 Actitis hypoleucos (Common Sandpiper)	IA
20.	25544 Aegotheles cristatus (Australian Owlet-nightjar)	
21.	24301 Aegotheles cristatus subsp. cristatus (Australian Owlet-nightjar)	
22.	24310 Anas castanea (Chestnut Teal)	
23.	24312 Anas gracilis (Grey Teal)	
24.	24313 Anas platyrhynchos (Mallard)	
25.	Anas platyrhynchos subsp. domesticus	
26.	24315 Anas rhynchotis (Australasian Shoveler)	
27.	24316 Anas superciliosa (Pacific Black Duck)	
28.	47414 Anhinga novaehollandiae (Australasian Darter)	
29.	24561 Anthochaera carunculata (Red Wattlebird)	
30.	24562 Anthochaera lunulata (Western Little Wattlebird)	
31.	24285 Aquila audax (Wedge-tailed Eagle)	
32.	41324 Ardea modesta (great egret, white egret)	
33.	24340 Ardea novaehollandiae (White-faced Heron)	
34.	24341 Ardea pacifica (White-necked Heron)	
35.	24610 Ardeotis australis (Australian Bustard)	
36.	25566 Artamus cinereus (Black-faced Woodswallow)	
37.	24353 Artamus cyanopterus (Dusky Woodswallow)	
38.	24318 Aythya australis (Hardhead)	
39.	Barnardius zonarius	Degrative of Bloddwersity, WESTERN

NatureMap is a collaborative project of the Department of Biodiversity, Conservation and Attractions and the Western Australian Museum.







Name	e ID	Species Name	Naturalised	Conservation Code	Endemic To Area
40. 24	1319	Biziura lobata (Musk Duck)			
41. 25	714	Cacatua pastinator (Western Long-billed Corella)			
42. 25	716	Cacatua sanguinea (Little Corella)			
43. 25	5598	Cacomantis flabelliformis (Fan-tailed Cuckoo)			
44. 24	1784	Calidris ferruginea (Curlew Sandpiper)		T	
45. 25	717	Calyptorhynchus banksii (Red-tailed Black-Cockatoo)			
		Calyptorhynchus banksii subsp. naso (Forest Red-tailed Black Cockatoo)		Т	
		Calyptorhynchus baudinii (Baudin's Cockatoo, White-tailed Long-billed Black			
		Cockatoo)		Т	
48. 24	1734	Calyptorhynchus latirostris (Carnaby's Cockatoo, White-tailed Short-billed Black			
		Cockatoo)		Т	
49. 48	8400	Calyptorhynchus sp. (white-tailed black cockatoo)		Т	
		Charadrius ruficapillus (Red-capped Plover)			
		Chenonetta jubata (Australian Wood Duck, Wood Duck)			
52.		Chroicocephalus novaehollandiae			
		·			
		Chrysococcyx lucidus subsp. plagosus (Shining Bronze Cuckoo)			
		Circus approximans (Swamp Harrier)			
		Cladorhynchus leucocephalus (Banded Stilt)			
		Climacteris rufus (Black-tailed Treecreeper)			
		Colluricincla harmonica (Grey Shrike-thrush)			
		Columba livia (Domestic Pigeon)	Υ		
	5568	Coracina novaehollandiae (Black-faced Cuckoo-shrike)			
60. 25	5592	Corvus coronoides (Australian Raven)			
61.		Corvus splendens subsp. protegatus			
62. 24	1671	Coturnix pectoralis (Stubble Quail)			
63. 24	1420	Cracticus nigrogularis (Pied Butcherbird)			
64. 25	5595	Cracticus tibicen (Australian Magpie)			
65.		Cracticus torquartus			
66. 25	5596	Cracticus torquatus (Grey Butcherbird)			
67. 24	1322	Cygnus atratus (Black Swan)			
68. 30	901	Dacelo novaeguineae (Laughing Kookaburra)	Υ		
		Daphoenositta chrysoptera (Varied Sittella)			
		Dicaeum hirundinaceum (Mistletoebird)			
		Dromaius novaehollandiae (Emu)			
72.		Egretta garzetta			
73.		Egretta novaehollandiae			
74.		Elanus axillaris			
		Elseyornis melanops (Black-fronted Dotterel)			
76.		Eolophus roseicapillus			
		Eopsaltria georgiana (White-breasted Robin)			
		Epthianura albifrons (White-fronted Chat)			
		Falco berigora (Brown Falcon)			
		Falco cenchroides (Australian Kestrel, Nankeen Kestrel)			
		Falco cenchroides subsp. cenchroides (Australian Kestrel, Nankeen Kestrel)			
		Falco longipennis (Australian Hobby)			
		Falco peregrinus (Peregrine Falcon)		S	
		Falcunculus frontatus subsp. leucogaster (Western Shrike-tit, Crested Shrike-tit)			
		Fulica atra (Eurasian Coot)			
		Fulica atra subsp. australis (Eurasian Coot)			
		Gallinula tenebrosa (Dusky Moorhen)			
88. 24	1763	Gallinula tenebrosa subsp. tenebrosa (Dusky Moorhen)			
89. 24	1765	Gallirallus philippensis subsp. mellori (Buff-banded Rail)			
90. 25	5530	Gerygone fusca (Western Gerygone)			
91. 24	1443	Grallina cyanoleuca (Magpie-lark)			
92. 24	1487	Haematopus longirostris (Pied Oystercatcher)			
93. 24	1293	Haliaeetus leucogaster (White-bellied Sea-Eagle)			
94. 24	1295	Haliastur sphenurus (Whistling Kite)			
95. 47	7965	Hieraaetus morphnoides (Little Eagle)			
		Himantopus himantopus (Black-winged Stilt)			
		Hirundo neoxena (Welcome Swallow)			
		Hydroprogne caspia (Caspian Tern)		IA	
		Larus novaehollandiae subsp. novaehollandiae (Silver Gull)			
		Lichmera indistincta (Brown Honeyeater)			
		Malacorhynchus membranaceus (Pink-eared Duck)			
		Malurus elegans (Red-winged Fairy-wren)			
		Malurus splendens (Splendid Fairy-wren)			
		Megalurus gramineus (Little Grassbird) Melanodras quaullata (Hooded Pobin)			
		Melanodryas cucullata (Hooded Robin)			
	+၁ ୨ ୪	Merops ornatus (Rainbow Bee-eater)			
106. 24. 107.		Microcarbo melanoleucos			

NatureMap is a collaborative project of the Department of Biodiversity, Conservation and Attractions and the Western Australian Museur








	Name ID	Species Name	Naturalised	Conservation Code	Endemic To Qu Area
108.		Myiagra inquieta (Restless Flycatcher)			
109.		Neophema elegans (Elegant Parrot)			
110.		Nycticorax caledonicus (Rufous Night Heron)			
111.		Ocyphaps lophotes (Crested Pigeon)			
112.		Oxyura australis (Blue-billed Duck)		P4	
113.		Pachycephala rufiventris (Rufous Whistler)			
114.		Pandion cristatus (Osprey, Eastern Osprey)		IA	
115.	25681	Pardalotus punctatus (Spotted Pardalote)			
116.	24626	Pardalotus punctatus subsp. xanthopyge (Yellow-rumped Pardalote)			
117.	25682	Pardalotus striatus (Striated Pardalote)			
118.	24648	Pelecanus conspicillatus (Australian Pelican)			
119.	48061	Petrochelidon nigricans (Tree Martin)			
120.	48066	Petroica boodang (Scarlet Robin)			
121.	24659	Petroica goodenovii (Red-capped Robin)			
122.	25697	Phalacrocorax carbo (Great Cormorant)			
123.	25698	Phalacrocorax melanoleucos (Little Pied Cormorant)			
124.	24667	Phalacrocorax sulcirostris (Little Black Cormorant)			
125.	25699	Phalacrocorax varius (Pied Cormorant)			
126.	24409	Phaps chalcoptera (Common Bronzewing)			
127.	25587	Phaps elegans (Brush Bronzewing)			
128.	48071	Phylidonyris niger (White-cheeked Honeyeater)			
129.		Phylidonyris novaehollandiae (New Holland Honeyeater)			
130.		Platalea flavipes (Yellow-billed Spoonbill)			
131.		Platycercus icterotis (Western Rosella)			
132.		Platycercus icterotis subsp. icterotis (Western Rosella)			
133.		Plegadis falcinellus (Glossy Ibis)		IA	
134.		Pluvialis squatarola (Grey Plover)		IA	
135.		Podargus strigoides (Tawny Frogmouth)			
136.		Podiceps cristatus (Great Crested Grebe)			
137.		Poliocephalus poliocephalus (Hoary-headed Grebe)			
138.		Polytelis anthopeplus (Regent Parrot)			
139.		Porphyrio porphyrio (Purple Swamphen)			
140.		Porphyrio porphyrio subsp. bellus (Purple Swamphen)			
141.		Porzana tabuensis (Spotless Crake)			
141.	24111	Purpureicephalus spurius			
	04776				
143.		Recurvirostra novaehollandiae (Red-necked Avocet)			
144.		Rhipidura albiscapa (Grey Fantail)			
145.		Rhipidura leucophrys (Willie Wagtail)			
146.		Sericornis frontalis (White-browed Scrubwren)			
147.		Smicrornis brevirostris (Weebill)			
148.		Stagonopleura oculata (Red-eared Firetail)			
149.		Sternula nereis (Fairy Tern)			
150.		Stictonetta naevosa (Freckled Duck)			
151.		Strepera versicolor (Grey Currawong)			
152.	25590	Streptopelia senegalensis (Laughing Turtle-Dove)	Υ		
153.		Tachybaptus novaehollandiae (Australasian Grebe, Black-throated Grebe)			
154.	24682	Tachybaptus novaehollandiae subsp. novaehollandiae (Australasian Grebe, Black- throated Grebe)			
155.	24331	Tadorna tadornoides (Australian Shelduck, Mountain Duck)			
156.		Thalasseus bergii (Crested Tern)		IA	
157.		Threskiornis spinicollis (Straw-necked Ibis)			
158.		Todiramphus sanctus (Sacred Kingfisher)			
159.		Todiramphus sanctus subsp. sanctus (Sacred Kingfisher)			
160.		Tringa nebularia (Common Greenshank, greenshank)		IA	
161.		Turnix varius (Painted Button-quail)			
162.		Vanellus tricolor (Banded Lapwing)			
163.		Zosterops lateralis (Grey-breasted White-eye, Silvereye)			
h 164.	34028	Galaxias occidentalis (Western Minnow)			
165.		Geotria australis (Pouched Lamprey)		P3	
166.	2,000	Nannoperca vittata			
ertebrate	е				
167.		Acariformes sp.			
168.		Aeshnidae sp.			
		Akamptogonus novarae			
169.		Allothereua maculata			
169. 170.		Allothoreda macdiata			
		Aname mainae			
170.					

NatureMap is a collaborative project of the Department of Biodiversity, Conservation and Attractions and the Western Australian Museum







	Name ID	Species Name	Naturalised	Conservation Code	¹ Endemic To Query Area
174.		Antichiropus nanus			
175.		Arachnura higginsi			
176.		Araneus senicaudatus			
177.		Argiope protensa			
178.		Arkys walckenaeri			
179.		Artoriopsis expolita			
180.		Athericidae sp.			
181.		Austracantha minax			
182.		Backobourkia brounii			
183.		Badumna insignis			
184.		Baetidae sp.			
185.		Baiami tegenarioides			
186.		Baiami volucripes			
187.	47873	Bertmainius opimus (western pygmy trapdoor spider)		P3	
188.	47070	Brentidae sp.		10	
189.		Caenidae sp.			
190.					
		Carabidae sp.			
191.		Ceratopogonidae sp.			
192.	00000	Cercophonius sulcatus			
193.	33939	Cherax cainii (Marron)			
194.		Cherax quinquecarinatus			
195.		Chironominae sp.			
196.		Corduliidae sp.			
197.		Corixidae sp.			
198.		Cormocephalus aurantiipes			
199.		Cormocephalus hartmeyeri			
200.		Cryptoerithus quobba			
201.		Culicidae sp.			
202.		Cyclosa trilobata			
203.		Dytiscidae sp.			
204.		Ecnomidae sp.			
205.		Empididae sp.			
206.		Erigone prominens			
207.		Eriophora biapicata			
208.		Gripopterygidae sp.			
209.		Gyrinidae sp.			
210.		Hydrobiosidae sp.			
211.		Hydrophilidae sp.			
212.		Hydropsychidae sp.			
213.	48935	Idiosoma sigillatum (Swan Coastal Plain shield-backed trapdoor spider)		P3	
214.		Isopeda leishmanni			
215.		Isopedella castanea			
216.		Lagynochthonius australicus			
217.		Lampona brevipes			
218.		Lampona cylindrata			
219.		Lampona punctigera			
220.		Latrodectus hasseltii			
221.		Leptoceridae sp.			
222.		Leptophlebiidae sp.			
223.		Missulena granulosa			
224.		Missulena occatoria			
225.		Mituliodon tarantulinus			
226.		Mitzoruga insularis			
227.		Neoniphargidae sp.			
228.		Nephila edulis			
229.		Nicodamus mainae			
230.		Nunciella aspera			
231.		Oligochaeta sp.			
232.		Ommatoiulus moreletii			
233.		Oniscidae sp.			
234.		Orthocladiinae sp.			
235.					
235.		Palaemonidae sp.			
		Paramelitidae sp.			
237.		Parastacidae sp.			
238.		Perthiidae sp.			
239.		Philopotamidae sp.			
240.		Pholcus phalangioides			
241.		Platorish gelorup			
242.		Scirtidae sp.			
243.		Scutigerella indecisa	60		
			Department (M Bladiversity	WESTERN

NatureMap is a collaborative project of the Department of Biodiversity, Conservation and Attractions and the Western Australian Museum








N	ame ID	Species Name	Naturalised	Conservation Code	¹ Endemic To Que
244.		Simuliidae sp.			
245.		Staphylinidae sp.			
246.		Tanypodinae sp.			
247.		Tasmanicosa leuckartii			
248.		Telephlebiidae sp.			
249.		Tipulidae sp.			
250.		Urodacus novaehollandiae			
251.		Veliidae sp.			
252.		Venatrix pullastra			
253.	34113	Westralunio carteri (Carter's Freshwater Mussel)		Т	
lammal					
254.	25449	Antechinus flavipes (Yellow-footed Antechinus)			
255.		Antechinus flavipes subsp. leucogaster (Yellow-footed Antechinus, Mardo)			
256.		Bettongia penicillata subsp. ogilbyi (Woylie, Brush-tailed Bettong)		Т	
257.	24251	Bos taurus (European Cattle)	Υ		
258.	24086	Cercartetus concinnus (Western Pygmy-possum, Mundarda)			
259.		Chalinolobus gouldii (Gould's Wattled Bat)			
260.	24187	Chalinolobus morio (Chocolate Wattled Bat)			
261.	24092	Dasyurus geoffroii (Chuditch, Western Quoll)		Т	
262.	24189	Falsistrellus mackenziei (Western False Pipistrelle, Western Falsistrelle)		P4	
263.	24041	Felis catus (Cat)	Υ		
264.	24215	Hydromys chrysogaster (Water-rat, Rakali)		P4	
265.	48588	Isoodon fusciventer (Quenda, southwestern brown bandicoot)		P4	
266.	24132	Macropus fuliginosus (Western Grey Kangaroo)			
267.	48005	Mormopterus kitcheneri (South-western Free-tailed Bat)			
268.	24223	Mus musculus (House Mouse)	Υ		
269.	48022	Notamacropus irma (Western Brush Wallaby)		P4	
270.	24085	Oryctolagus cuniculus (Rabbit)	Υ		
271.	25508	Phascogale tapoatafa (Brush-tailed Phascogale)		S	
272.	48070	Phascogale tapoatafa subsp. wambenger (South-western Brush-tailed Phascogale,		_	
		Wambenger)		S	
273.	24166	Pseudocheirus occidentalis (Western Ringtail Possum, ngwayir)		Т	
274.	24243	Rattus fuscipes (Western Bush Rat)			
275.	24244	Rattus norvegicus (Brown Rat)	Υ		
276.	24245	Rattus rattus (Black Rat)	Υ		
277.	24145	Setonix brachyurus (Quokka)		Т	
278.	24259	Sus scrofa (Pig)	Υ		
279.	24207	Tachyglossus aculeatus (Short-beaked Echidna)			
280.	24167	Tarsipes rostratus (Honey Possum, Noolbenger)			
281.	25521	Trichosurus vulpecula (Common Brushtail Possum)			
282.	24158	Trichosurus vulpecula subsp. vulpecula (Common Brushtail Possum)			
283.	30954	Tursiops aduncus (Indo-Pacific Bottlenose Dolphin)			
284.	24206	Vespadelus regulus (Southern Forest Bat)			
285.	24040	Vulpes vulpes (Red Fox)	Υ		
Reptile	40000	And the state of t			
286.		Acritoscincus trilineatus (Western Three-lined Skink)			
287.		Aprasia pulchella (Granite Worm-lizard)			
288.		Chelodina colliei (South-western Snake-necked Turtle)			
289.		Christinus marmoratus (Marbled Gecko)			
290.		Cryptoblepharus buchananii			
291.		Ctenotus impar			
292.		Ctenotus labillardieri			
293.		Ctenotus ora (Coastal Plains Skink)		P3	
294.		Diplodactylus polyophthalmus			
295.		Egernia kingii (King's Skink)			
296.		Egernia napoleonis			
297.		Elapognathus coronatus (Crowned Snake)			
298.		Hemiergis initialis subsp. initialis			
299.		Hemiergis peronii subsp. tridactyla			
300.		Hemiergis quadrilineata			
301.		Lerista distinguenda			
302.		Lerista elegans			
303.		Lialis burtonis			
304.		Menetia greyii			
305.		Morethia lineoocellata			
306.		Morethia obscura			
307.		Notechis scutatus (Tiger Snake)			
308. 309.		Parasuta gouldii Parasuta nigriceps			

NatureMap is a collaborative project of the Department of Biodiversity, Conservation and Attractions and the Western Australian Museur








	Name ID	Species Name	Naturalised	Conservation Code	¹ Endemic To Query Area
310.	25510	Pogona minor (Dwarf Bearded Dragon)			
311.	24907	Pogona minor subsp. minor (Dwarf Bearded Dragon)			
312.	25511	Pseudonaja affinis (Dugite)			
313.	25259	Pseudonaja affinis subsp. affinis (Dugite)			
314.	25266	Simoselaps bertholdi (Jan's Banded Snake)			
315.	25519	Tiliqua rugosa			
316.	24983	Underwoodisaurus milii (Barking Gecko)			
317.	25218	Varanus gouldii (Bungarra or Sand Monitor)			
318.	25225	Varanus rosenbergi (Heath Monitor)			

- Conservation Codes
 T Rare or likely to become extinct
 X Presumed extinct
 IA Protected under international agreement
 S Other specially protected fauna
 1 Priority 1
 2 Priority 2
 3 Priority 2
 4 Priority 4
 5 Priority 5

- ¹ For NatureMap's purposes, species flagged as endemic are those whose records are wholely contained within the search area. Note that only those records complying with the search criterion are included in the calculation. For example, if you limit records to those from a specific datasource, only records from that datasource are used to determine if a species is restricted to the query area.







EPBC Act Protected Matters Report

This report provides general guidance on matters of national environmental significance and other matters protected by the EPBC Act in the area you have selected.

Information on the coverage of this report and qualifications on data supporting this report are contained in the caveat at the end of the report.

Information is available about <u>Environment Assessments</u> and the EPBC Act including significance guidelines, forms and application process details.

Report created: 29/03/21 17:41:49

Summary

Details


Matters of NES

Other Matters Protected by the EPBC Act

Extra Information

Caveat

<u>Acknowledgements</u>



This map may contain data which are ©Commonwealth of Australia (Geoscience Australia), ©PSMA 2015

Coordinates
Buffer: 0.0Km



Summary

Matters of National Environmental Significance

This part of the report summarises the matters of national environmental significance that may occur in, or may relate to, the area you nominated. Further information is available in the detail part of the report, which can be accessed by scrolling or following the links below. If you are proposing to undertake an activity that may have a significant impact on one or more matters of national environmental significance then you should consider the <u>Administrative Guidelines on Significance</u>.

World Heritage Properties:	None
National Heritage Places:	None
Wetlands of International Importance:	None
Great Barrier Reef Marine Park:	None
Commonwealth Marine Area:	None
Listed Threatened Ecological Communities:	1
Listed Threatened Species:	15
Listed Migratory Species:	8

Other Matters Protected by the EPBC Act

This part of the report summarises other matters protected under the Act that may relate to the area you nominated. Approval may be required for a proposed activity that significantly affects the environment on Commonwealth land, when the action is outside the Commonwealth land, or the environment anywhere when the action is taken on Commonwealth land. Approval may also be required for the Commonwealth or Commonwealth agencies proposing to take an action that is likely to have a significant impact on the environment anywhere.

The EPBC Act protects the environment on Commonwealth land, the environment from the actions taken on Commonwealth land, and the environment from actions taken by Commonwealth agencies. As heritage values of a place are part of the 'environment', these aspects of the EPBC Act protect the Commonwealth Heritage values of a Commonwealth Heritage place. Information on the new heritage laws can be found at http://www.environment.gov.au/heritage

A permit may be required for activities in or on a Commonwealth area that may affect a member of a listed threatened species or ecological community, a member of a listed migratory species, whales and other cetaceans, or a member of a listed marine species.

Commonwealth Land:	None
Commonwealth Heritage Places:	None
Listed Marine Species:	12
Whales and Other Cetaceans:	None
Critical Habitats:	None
Commonwealth Reserves Terrestrial:	None
Australian Marine Parks:	None

Extra Information

This part of the report provides information that may also be relevant to the area you have nominated.

State and Territory Reserves:	None
Regional Forest Agreements:	1
Invasive Species:	20
Nationally Important Wetlands:	None
Key Ecological Features (Marine)	None

Details

Matters of National Environmental Significance

Listed Threatened Ecological Communities		[Resource Information]
For threatened ecological communities where the distr plans, State vegetation maps, remote sensing imagery community distributions are less well known, existing v produce indicative distribution maps.	and other sources. Where	threatened ecological
Name	Status	Type of Presence
Banksia Woodlands of the Swan Coastal Plain ecological community	Endangered	Community may occur within area
Listed Threatened Species		[Resource Information]
Name	Status	Type of Presence
Birds		
Botaurus poiciloptilus		
Australasian Bittern [1001]	Endangered	Species or species habitat may occur within area
Calidris ferruginea		
Curlew Sandpiper [856]	Critically Endangered	Species or species habitat may occur within area
Calyptorhynchus banksii naso		
Forest Red-tailed Black-Cockatoo, Karrak [67034]	Vulnerable	Species or species habitat likely to occur within area
Calyptorhynchus baudinii		
Baudin's Cockatoo, Long-billed Black-Cockatoo [769]	Endangered	Breeding likely to occur within area
<u>Calyptorhynchus latirostris</u>		
Carnaby's Cockatoo, Short-billed Black-Cockatoo [59523]	Endangered	Breeding likely to occur within area
Falco hypoleucos Grey Falcon [929]	Vulnerable	Species or species habitat may occur within area
Numenius madagascariensis Eastern Curlew, Far Eastern Curlew [847]	Critically Endangered	Species or species habitat may occur within area
		a, oosar wariin aroa
Mammals		
Dasyurus geoffroii		
Chuditch, Western Quoll [330]	Vulnerable	Species or species habitat likely to occur within area
Pseudocheirus occidentalis		
Western Ringtail Possum, Ngwayir, Womp, Woder, Ngoor, Ngoolangit [25911]	Critically Endangered	Species or species habitat may occur within area
Plants		
Diuris drummondii		
Tall Donkey Orchid [4365]	Vulnerable	Species or species habitat may occur within area
<u>Diuris micrantha</u>		
Dwarf Bee-orchid [55082]	Vulnerable	Species or species

Name	Status	Type of Presence
		habitat likely to occur within
<u>Diuris purdiei</u>		area
Purdie's Donkey-orchid [12950]	Endangered	Species or species habitat may occur within area
Synaphea sp. Fairbridge Farm (D. Papenfus 696) Selena's Synaphea [82881]	Critically Endangered	Species or species habitat may occur within area
Synaphea sp. Pinjarra Plain (A.S. George 17182) [86878]	Endangered	Species or species habitat may occur within area
Synaphea stenoloba Dwellingup Synaphea [66311]	Endangered	Species or species habitat likely to occur within area
Listed Migratory Species	# FDD0 A / TI /	[Resource Information]
* Species is listed under a different scientific name on Name	the EPBC Act - Threatened Threatened	d Species list. Type of Presence
Migratory Marine Birds	THEALENEU	Type of Mesence
Apus pacificus		
Fork-tailed Swift [678]		Species or species habitat likely to occur within area
Migratory Terrestrial Species		
Motacilla cinerea Grey Wagtail [642]		Species or species habitat may occur within area
Migratory Wetlands Species		
Actitis hypoleucos		
Common Sandpiper [59309]		Species or species habitat may occur within area
<u>Calidris acuminata</u> Sharp-tailed Sandpiper [874]		Species or species habitat may occur within area
		a, occar warm area
Calidris ferruginea Curlew Sandpiper [856]	Critically Endangered	Species or species habitat may occur within area
Calidris melanotos		
Pectoral Sandpiper [858]		Species or species habitat may occur within area
Numenius madagascariensis		
Eastern Curlew, Far Eastern Curlew [847]	Critically Endangered	Species or species habitat may occur within area
Pandion haliaetus		
Osprey [952]		Species or species habitat may occur within area

Other Matters Protected by the EPBC Act

Other Matters i Totected by the Li Bo Act		
Listed Marine Species		[Resource Information]
* Species is listed under a different scientific name on t	he EPBC Act - Threatened	Species list.
Name	Threatened	Type of Presence
Birds		
Actitis hypoleucos Common Sandpiper [59309]		Species or species habitat may occur within area
Apus pacificus Fork-tailed Swift [678]		Species or species habitat likely to occur within area
Ardea alba Great Egret, White Egret [59541]		Species or species habitat likely to occur within area
Ardea ibis Cattle Egret [59542]		Species or species habitat may occur within area
Calidris acuminata Sharp-tailed Sandpiper [874]		Species or species habitat may occur within area
Calidris ferruginea Curlew Sandpiper [856]	Critically Endangered	Species or species habitat may occur within area
Calidris melanotos Pectoral Sandpiper [858]		Species or species habitat may occur within area
Haliaeetus leucogaster White-bellied Sea-Eagle [943]		Species or species habitat may occur within area
Merops ornatus Rainbow Bee-eater [670]		Species or species habitat may occur within area
Motacilla cinerea Grey Wagtail [642]		Species or species habitat may occur within area
Numenius madagascariensis Eastern Curlew, Far Eastern Curlew [847]	Critically Endangered	Species or species habitat may occur within area
Pandion haliaetus Osprey [952]		Species or species habitat may occur within area

Extra Information

Regional Forest Agreements	[Resource Information]
Note that all areas with completed RFAs have been included.	
Name	State
South West WA RFA	Western Australia
Invasive Species	[Resource Information]

Weeds reported here are the 20 species of national significance (WoNS), along with other introduced plants that are considered by the States and Territories to pose a particularly significant threat to biodiversity. The following feral animals are reported: Goat, Red Fox, Cat, Rabbit, Pig, Water Buffalo and Cane Toad. Maps from Landscape Health Project, National Land and Water Resouces Audit, 2001.

Name	Status	Type of Presence
Birds		
Anas platyrhynchos Mallard [974]		Species or species habitat likely to occur within area
Columba livia Rock Pigeon, Rock Dove, Domestic Pigeon [803]		Species or species habitat likely to occur within area
Passer domesticus House Sparrow [405]		Species or species habitat likely to occur within area
Passer montanus Eurasian Tree Sparrow [406]		Species or species habitat likely to occur within area
Streptopelia chinensis Spotted Turtle-Dove [780]		Species or species habitat likely to occur within area
Streptopelia senegalensis Laughing Turtle-dove, Laughing Dove [781]		Species or species habitat likely to occur within area
Mammals		
Canis lupus familiaris		
Domestic Dog [82654]		Species or species habitat likely to occur within area
Felis catus Cat, House Cat, Domestic Cat [19]		Species or species habitat likely to occur within area
Feral deer Feral deer species in Australia [85733]		Species or species habitat likely to occur within area
Mus musculus House Mouse [120]		Species or species habitat likely to occur within area
Oryctolagus cuniculus Rabbit, European Rabbit [128]		Species or species habitat likely to occur within area
Rattus rattus Black Rat, Ship Rat [84]		Species or species habitat likely to occur within area
Sus scrofa Pig [6]		Species or species habitat likely to occur within area
Vulpes vulpes Red Fox, Fox [18]		Species or species

Name	Status	Type of Presence
Name	Status	Type of Presence habitat likely to occur within area
Plants		
Asparagus asparagoides Bridal Creeper, Bridal Veil Creeper, Smilax, Florist's Smilax, Smilax Asparagus [22473]		Species or species habitat likely to occur within area
Genista linifolia Flax-leaved Broom, Mediterranean Broom, Flax Broom [2800]	m	Species or species habitat likely to occur within area
Genista sp. X Genista monspessulana Broom [67538]		Species or species habitat may occur within area
Pinus radiata Radiata Pine Monterey Pine, Insignis Pine, Wilding Pine [20780]		Species or species habitat may occur within area
Rubus fruticosus aggregate Blackberry, European Blackberry [68406]		Species or species habitat likely to occur within area
Salix spp. except S.babylonica, S.x calodendron & S. Willows except Weeping Willow, Pussy Willow and Sterile Pussy Willow [68497]	x reichardtii	Species or species habitat likely to occur within area

Caveat

The information presented in this report has been provided by a range of data sources as acknowledged at the end of the report.

This report is designed to assist in identifying the locations of places which may be relevant in determining obligations under the Environment Protection and Biodiversity Conservation Act 1999. It holds mapped locations of World and National Heritage properties, Wetlands of International and National Importance, Commonwealth and State/Territory reserves, listed threatened, migratory and marine species and listed threatened ecological communities. Mapping of Commonwealth land is not complete at this stage. Maps have been collated from a range of sources at various resolutions.

Not all species listed under the EPBC Act have been mapped (see below) and therefore a report is a general guide only. Where available data supports mapping, the type of presence that can be determined from the data is indicated in general terms. People using this information in making a referral may need to consider the qualifications below and may need to seek and consider other information sources.

For threatened ecological communities where the distribution is well known, maps are derived from recovery plans, State vegetation maps, remote sensing imagery and other sources. Where threatened ecological community distributions are less well known, existing vegetation maps and point location data are used to produce indicative distribution maps.

Threatened, migratory and marine species distributions have been derived through a variety of methods. Where distributions are well known and if time permits, maps are derived using either thematic spatial data (i.e. vegetation, soils, geology, elevation, aspect, terrain, etc) together with point locations and described habitat; or environmental modelling (MAXENT or BIOCLIM habitat modelling) using point locations and environmental data layers.

Where very little information is available for species or large number of maps are required in a short time-frame, maps are derived either from 0.04 or 0.02 decimal degree cells; by an automated process using polygon capture techniques (static two kilometre grid cells, alpha-hull and convex hull); or captured manually or by using topographic features (national park boundaries, islands, etc). In the early stages of the distribution mapping process (1999-early 2000s) distributions were defined by degree blocks, 100K or 250K map sheets to rapidly create distribution maps. More reliable distribution mapping methods are used to update these distributions as time permits.

Only selected species covered by the following provisions of the EPBC Act have been mapped:

- migratory and
- marine

The following species and ecological communities have not been mapped and do not appear in reports produced from this database:

- threatened species listed as extinct or considered as vagrants
- some species and ecological communities that have only recently been listed
- some terrestrial species that overfly the Commonwealth marine area
- migratory species that are very widespread, vagrant, or only occur in small numbers

The following groups have been mapped, but may not cover the complete distribution of the species:

- non-threatened seabirds which have only been mapped for recorded breeding sites
- seals which have only been mapped for breeding sites near the Australian continent

Such breeding sites may be important for the protection of the Commonwealth Marine environment.

Coordinates

-33.42761 115.79802

Acknowledgements

This database has been compiled from a range of data sources. The department acknowledges the following custodians who have contributed valuable data and advice:

- -Office of Environment and Heritage, New South Wales
- -Department of Environment and Primary Industries, Victoria
- -Department of Primary Industries, Parks, Water and Environment, Tasmania
- -Department of Environment, Water and Natural Resources, South Australia
- -Department of Land and Resource Management, Northern Territory
- -Department of Environmental and Heritage Protection, Queensland
- -Department of Parks and Wildlife, Western Australia
- -Environment and Planning Directorate, ACT
- -Birdlife Australia
- -Australian Bird and Bat Banding Scheme
- -Australian National Wildlife Collection
- -Natural history museums of Australia
- -Museum Victoria
- -Australian Museum
- -South Australian Museum
- -Queensland Museum
- -Online Zoological Collections of Australian Museums
- -Queensland Herbarium
- -National Herbarium of NSW
- -Royal Botanic Gardens and National Herbarium of Victoria
- -Tasmanian Herbarium
- -State Herbarium of South Australia
- -Northern Territory Herbarium
- -Western Australian Herbarium
- -Australian National Herbarium, Canberra
- -University of New England
- -Ocean Biogeographic Information System
- -Australian Government, Department of Defence
- Forestry Corporation, NSW
- -Geoscience Australia
- -CSIRO
- -Australian Tropical Herbarium, Cairns
- -eBird Australia
- -Australian Government Australian Antarctic Data Centre
- -Museum and Art Gallery of the Northern Territory
- -Australian Government National Environmental Science Program
- -Australian Institute of Marine Science
- -Reef Life Survey Australia
- -American Museum of Natural History
- -Queen Victoria Museum and Art Gallery, Inveresk, Tasmania
- -Tasmanian Museum and Art Gallery, Hobart, Tasmania
- -Other groups and individuals

The Department is extremely grateful to the many organisations and individuals who provided expert advice and information on numerous draft distributions.

Please feel free to provide feedback via the Contact Us page.

© Commonwealth of Australia

APPENDIX C OBSERVED FAUNA LISTING

Fauna Observed

Lot 2 Banksia Road, Dardanup

Compiled from data collected by Astron (Nov 2014) and Greg Harewood (March 2021

Common Name	Conservation Status
Moaning Frog	LC
Burton's Legless Lizard	LC
Fence Skink	LC
West Coast Pale-flecked Morethia	LC
Australian White Ibis	LC
Black-shouldered Kite	LC
Common Bronzewing	Bh LC
	Moaning Frog Burton's Legless Lizard Fence Skink West Coast Pale-flecked Morethia Australian White Ibis Black-shouldered Kite

lass Family	Common Name	Conservation Status
Species	Name	Status
Psittacidae Parrots		
Calyptorhynchus banksii naso	Forest Red-tailed Black-Cockatoo	S3 VU Bp LC
Calyptorhynchus latirostris	Carnaby's Cockatoo	S2 EN Bp EN
Platycercus spurius	Red-capped Parrot	LC
Platycercus zonarius	Australian Ringneck	LC
Halcyonidae Tree Kingfishers		
Dacelo novaeguineae	Laughing Kookaburra	Introduced
Todiramphus sanctus	Sacred Kingfisher	LC
Meropidae Bee-eaters		
Merops ornatus	Rainbow Bee-eater	LC
Maluridae Fairy Wrens, GrassWrens		
Malurus splendens	Splendid Fairy-wren	Bh LC
Acanthizidae Thornbills, Geryones, Fieldwrens & Whitefaces		
Acanthiza apicalis	Broad-tailed Thornbill	Bh LC
Acanthiza chrysorrhoa	Yellow-rumped Thornbill	LC
Gerygone fusca	Western Gerygone	LC
Sericornis maculatis	Spotted Scrubwren	Bh LC
Smicrornis brevirostris	Weebill	LC
Meliphagidae Honeyeaters, Chats		
Lichenostomus virescens	Singing Honeyeater	LC
Lichmera indistincta	Brown Honeyeater	LC

Class Family Species	Common Name	Conservation Status
Dicruridae Monarchs, Magpie Lark, Flycatchers, Fantails, Dro	ongo	
Rhipidura fuliginosa	Grey Fantail	LC
Cracticidae Currawongs, Magpies & Butcherbirds		
Cracticus tibicen	Australian Magpie	LC
Corvidae Ravens, Crows		
Corvus coronoides	Australian Raven	LC
Hirundinidae Swallows, Martins		
Hirundo neoxena	Welcome Swallow	LC
Zosteropidae White-eyes		
Zosterops lateralis	Silvereye	LC
Mammalia		
Dasyuridae Carnivorous Marsupials		
Antechinus flavipes	Yellow-footed Antechinus, Mardo	LC
Phascogale tapoatafa wambenger	South-western Brush-tailed Phascogal	S6 NT
Phalangeridae Brushtail Possums, Cuscuses		
Trichosurus vulpecula vulpecula	Common Brushtail Possum	LC
Macropodidae Kangaroos, Wallabies		
Macropus fuliginosus	Western Grey Kangaroo	LC
Molossidae Freetail Bats		
Ozimops kitcheneri	Southern Freetail-bat	LC

Class Family Species	Common Name	Conservation Status
Vespertilionidae Ordinary Bats		
Chalinolobus gouldii	Gould's Wattled Bat	LC
Chalinolobus morio	Chocolate Wattled Bat	LC
Falsistrellus mackenziei	Western False Pipistrelle	P4 VU
Nyctophilus geoffroyi	Lesser Long-eared Bat	LC
Vespadelus regulus	Southern Forest Bat	LC
Canidae Dogs, Foxes		
Vulpes vulpes	Red Fox	Introduced

APPENDIX D

HABITAT TREE DETAILS/HOLLOW PHOTOGRAPHS

Habitat Trees (DBH >50cm) Modified from Astron (2014)

Datum - GDA94

I tree I I I I I I I I I I I I I I I I I I	anas of most on
No.	ence of past or
1 388208 6300213 Eucalyptus marginata 20 - - - - No 2 388192 6300268 Eucalyptus marginata 20 - - - - No 3 388292 6300333 Eucalyptus marginata 22 - - - - No 4 388290 6300426 Corymbia calophylla 30 - - - - No 5 388290 6300383 Corymbia calophylla 25 1 15 30 Dead ? No 6 388266 6300391 Corymbia calophylla 30 - - - - No 8 388209 6300394 Eucalyptus marginata 25 - - - No 9 388204 6300401 Eucalyptus marginata 25 - - - No 12 388177 6300411 Corymbia calophylla 30 <td>rent breeding</td>	rent breeding
2 388192 6300268 Eucalyptus marginata 20 - - - - - No 3 388229 6300333 Eucalyptus marginata 22 - - - - No 4 388292 6300383 Corymbia calophylla 30 - - - - No 5 388296 6300383 Corymbia calophylla 25 1 15 30 Dead ? No 6 388286 6300391 Corymbia calophylla 30 - - - - No 8 388209 6300394 Eucalyptus marginata 25 - - - - No 9 388204 6300394 Eucalyptus marginata 25 - - - - No 10 388219 6300389 Eucalyptus marginata 25 - - - - No 11 388206 6300389 <td>(Yes/No)</td>	(Yes/No)
3 388229 6300333 Eucalyptus marginata 22 - No No	No
4 388292 6300426 Corymbia calophylla 30 - - - - - No 5 388290 6300383 Corymbia calophylla 15 - - - - No 6 388286 6300391 Corymbia calophylla 15 - - - - No 7 388251 6300412 Corymbia calophylla 25 - - - - No 8 388209 6300394 Eucalyptus marginata 25 - - - - No 10 388219 6300394 Eucalyptus marginata 25 - - - - No 11 388206 6300389 Eucalyptus marginata 25 - - - - No 12 388177 6300411 Corymbia calophylla 30 - - - - No 13 388166 6300415 Corymbia	No
5 388290 6300383 Corymbia calophylla 25 1 15 30 Dead ? No 6 388286 6300391 Corymbia calophylla 15 - - - - No 7 388251 6300401 Corymbia calophylla 30 - - - - No 8 388209 6300401 Eucalyptus marginata 25 - - - - No 9 388219 6300401 Eucalyptus marginata 25 - - - - No 10 388219 6300394 Eucalyptus marginata 25 - - - - No 11 388206 6300389 Eucalyptus marginata 30 - - - - No 12 388177 6300411 Corymbia calophylla 30 2 15;30 25;40 Living 20;? No 15 388124	No
6 388286 6300391 Corymbia calophylla 15 - - - - No 7 388251 6300412 Corymbia calophylla 30 - - - - No 8 388209 6300394 Eucalyptus marginata 25 - - - - No 9 388204 6300401 Eucalyptus marginata 25 - - - - No 10 388219 6300394 Eucalyptus marginata 25 - - - - No 11 388206 6300389 Eucalyptus marginata 30 - - - - No 12 388177 6300411 Corymbia calophylla 30 2 15; 30 25; 40 Living 20; ? No 14 388165 6300402 Corymbia calophylla 20 - - - No 15 388124 6300415 Corymbi	No
7 388251 6300412 Corymbia calophylla 30 - - - - No 8 388209 6300394 Eucalyptus marginata 25 - - - - No 9 388219 6300394 Eucalyptus marginata 25 - - - - No 10 388219 6300389 Eucalyptus marginata 25 - - - - No 11 388206 6300389 Eucalyptus marginata 30 - - - - No 12 388177 6300411 Corymbia calophylla 30 - - - - No 13 388165 6300402 Corymbia calophylla 20 - - - - No 15 388124 6300415 Corymbia calophylla 20 - - - - No 16 388160 6300434 Corymbia calophylla	No
8 388209 6300394 Eucalyptus marginata 25 - - - - No 9 388204 6300401 Eucalyptus marginata 25 - - - - No 10 388219 6300394 Eucalyptus marginata 25 - - - - No 11 388206 6300389 Eucalyptus marginata 30 - - - - No 12 388177 6300411 Corymbia calophylla 30 - - - - No 13 388165 6300402 Corymbia calophylla 30 2 15; 30 25; 40 Living 20; ? No 14 388164 6300415 Corymbia calophylla 20 - - - - No 16 388160 6300434 Corymbia calophylla 25 - - - - No 18 388214 6300430 <td>No</td>	No
9 388204 6300401 Eucalyptus marginata 25 No 10 388219 6300394 Eucalyptus marginata 25 No 11 388206 6300389 Eucalyptus marginata 30 No 12 388177 6300411 Corymbia calophylla 30 No 13 388165 6300402 Corymbia calophylla 30 2 15; 30 25; 40 Living 20; ? No 14 388164 6300415 Corymbia calophylla 20 No 15 388124 6300411 Eucalyptus marginata 30 No 16 388160 6300424 Corymbia calophylla 25 No 17 388191 6300429 Corymbia calophylla 25 No 18 388214 6300430 Corymbia calophylla 20 1 15 - No 19 388237 6300434 Corymbia calophylla 25 No 20 388248 6300430 Eucalyptus marginata 25 No 21 388289 6300422 Corymbia calophylla 27 No 22 388253 6300431 Eucalyptus marginata 25 No 23 388245 6300431 Eucalyptus marginata 25 No 24 388326 6300436 Corymbia calophylla 30 No 25 388293 6300437 Eucalyptus marginata 18 No 26 388188 6300487 Eucalyptus marginata 18 No 27 No 28 388188 6300487 Eucalyptus marginata 18 No 28 388188 6300487 Eucalyptus marginata 18 No 29 388188 6300487 Eucalyptus marginata 18 No 20 388188 6300487 Eucalyptus marginata 18 No 20 388188 6300487 Eucalyptus marginata 18 No	No
10 388219 6300394 Eucalyptus marginata 25 - - - - No 11 388206 6300389 Eucalyptus marginata 30 - - - - No 12 388177 6300411 Corymbia calophylla 30 - - - - No 13 388165 6300402 Corymbia calophylla 30 2 15; 30 25; 40 Living 20; ? No 14 388164 6300415 Corymbia calophylla 20 - - - - No 15 388124 6300411 Eucalyptus marginata 30 - - - - No 16 388160 6300434 Corymbia calophylla 25 - - - - No 17 388191 6300429 Corymbia calophylla 20 1 15 - Living 35 No 19 388237 </td <td>No</td>	No
11 388206 6300389 Eucalyptus marginata 30 - - - - No 12 388177 6300411 Corymbia calophylla 30 - - - - - No 13 388165 6300402 Corymbia calophylla 30 2 15; 30 25; 40 Living 20; ? No 14 388164 6300415 Corymbia calophylla 20 - - - - No 15 388124 6300411 Eucalyptus marginata 30 - - - - No 16 388160 6300434 Corymbia calophylla 25 - - - - No 17 388191 6300429 Corymbia calophylla 15 - - - - No 18 388214 6300430 Corymbia calophylla 25 - - - - No 20 388248	No
12 388177 6300411 Corymbia calophylla 30 - - - - No 13 388165 6300402 Corymbia calophylla 30 2 15; 30 25; 40 Living 20; ? No 14 388164 6300415 Corymbia calophylla 20 - - - - No 15 388124 6300411 Eucalyptus marginata 30 - - - - No 16 388160 6300434 Corymbia calophylla 25 - - - - No 17 388191 6300429 Corymbia calophylla 20 1 15 - - - - No 19 388237 6300434 Corymbia calophylla 25 - - - - No 20 388248 6300430 Eucalyptus marginata 25 - - - - No 21	No
13 388165 6300402 Corymbia calophylla 30 2 15; 30 25; 40 Living 20; ? No 14 388164 6300415 Corymbia calophylla 20 - - - - No 15 388124 6300411 Eucalyptus marginata 30 - - - - No 16 388160 6300434 Corymbia calophylla 25 - - - - No 17 388191 6300429 Corymbia calophylla 15 - - - - No 18 388214 6300430 Corymbia calophylla 20 1 15 - - - No 19 388248 6300430 Eucalyptus marginata 25 - - - - No 20 388289 6300422 Corymbia calophylla 27 - - - - No 22 388253	No
14 388164 6300415 Corymbia calophylla 20 - - - - No 15 388124 6300411 Eucalyptus marginata 30 - - - - No 16 388160 6300434 Corymbia calophylla 25 - - - - No 17 388191 6300429 Corymbia calophylla 15 - - - - No 18 388214 6300430 Corymbia calophylla 20 1 15 - Living 35 No 19 388237 6300434 Corymbia calophylla 25 - - - - No 20 388248 6300430 Eucalyptus marginata 25 - - - - No 21 388289 6300422 Corymbia calophylla 27 - - - - No 23 388347 6300418 <t< td=""><td>No</td></t<>	No
15 388124 6300411 Eucalyptus marginata 30 - - - - - No 16 388160 6300434 Corymbia calophylla 25 - - - - No 17 388191 6300429 Corymbia calophylla 15 - - - - No 18 388214 6300430 Corymbia calophylla 20 1 15 - - - No 20 388248 6300430 Eucalyptus marginata 25 - - - - No 21 388289 6300422 Corymbia calophylla 27 - - - - No 22 388253 6300431 Eucalyptus marginata 25 - - - - No 23 388347 6300418 Corymbia calophylla 30 - - - - No 24 388326 6300436 </td <td>No</td>	No
16 388160 6300434 Corymbia calophylla 25 - - - - No 17 388191 6300429 Corymbia calophylla 15 - - - - No 18 388214 6300430 Corymbia calophylla 20 1 15 - - - No 19 388237 6300434 Corymbia calophylla 25 - - - - No 20 388248 6300430 Eucalyptus marginata 25 - - - - No 21 388289 6300422 Corymbia calophylla 27 - - - - No 22 388253 6300431 Eucalyptus marginata 25 - - - - No 24 388326 6300436 Corymbia calophylla 35 3 10; 20; 20 35; 35; 40 Living 20; ?; ? No 25 3881	No
17 388191 6300429 Corymbia calophylla 15 - - - - No 18 388214 6300430 Corymbia calophylla 20 1 15 - Living 35 No 19 388237 6300434 Corymbia calophylla 25 - - - - No 20 388248 6300430 Eucalyptus marginata 25 - - - - No 21 388289 6300422 Corymbia calophylla 27 - - - - No 22 388253 6300431 Eucalyptus marginata 25 - - - - No 23 388347 6300418 Corymbia calophylla 30 - - - - No 24 388326 6300436 Corymbia calophylla 35 3 10; 20; 20 35; 35; 40 Living 20; ?; ? No 25 <t< td=""><td>No</td></t<>	No
18 388214 6300430 Corymbia calophylla 20 1 15 - Living 35 No 19 388237 6300434 Corymbia calophylla 25 - - - - No 20 388248 6300430 Eucalyptus marginata 25 - - - - No 21 388289 6300422 Corymbia calophylla 27 - - - - No 22 388253 6300431 Eucalyptus marginata 25 - - - - No 23 388347 6300418 Corymbia calophylla 30 - - - - No 24 388326 6300436 Corymbia calophylla 35 3 10; 20; 20 35; 35; 40 Living 20; ?; ? No 25 388188 6300439 Corymbia calophylla 25 - - - - - No <td< td=""><td>No</td></td<>	No
19 388237 6300434 Corymbia calophylla 25 - - - - No 20 388248 6300430 Eucalyptus marginata 25 - - - - No 21 388289 6300422 Corymbia calophylla 27 - - - - No 22 388253 6300431 Eucalyptus marginata 25 - - - - No 23 388347 6300418 Corymbia calophylla 30 - - - - No 24 388326 6300436 Corymbia calophylla 35 3 10; 20; 20 35; 35; 40 Living 20; ?; ? No 25 388188 6300439 Corymbia calophylla 25 - - - - - No 26 388188 6300487 Eucalyptus marginata 18 - - - - - - No	No
20 388248 6300430 Eucalyptus marginata 25 - - - - No 21 388289 6300422 Corymbia calophylla 27 - - - - No 22 388253 6300431 Eucalyptus marginata 25 - - - - No 23 388347 6300418 Corymbia calophylla 30 - - - - No 24 388326 6300436 Corymbia calophylla 35 3 10; 20; 20 35; 35; 40 Living 20; ?; ? No 25 388293 6300439 Corymbia calophylla 25 - - - - No 26 388188 6300487 Eucalyptus marginata 18 - - - - - No	No
21 388289 6300422 Corymbia calophylla 27 - - - - No 22 388253 6300431 Eucalyptus marginata 25 - - - - No 23 388347 6300418 Corymbia calophylla 30 - - - - No 24 388326 6300436 Corymbia calophylla 35 3 10; 20; 20 35; 35; 40 Living 20; ?; ? No 25 388293 6300439 Corymbia calophylla 25 - - - - - No 26 388188 6300487 Eucalyptus marginata 18 - - - - - No	No
22 388253 6300431 Eucalyptus marginata 25 - - - - No 23 388347 6300418 Corymbia calophylla 30 - - - - No 24 388326 6300436 Corymbia calophylla 35 3 10; 20; 20 35; 35; 40 Living 20; ?; ? No 25 388293 6300439 Corymbia calophylla 25 - - - - No 26 388188 6300487 Eucalyptus marginata 18 - - - - No	No
23 388347 6300418 Corymbia calophylla 30 - - - - No 24 388326 6300436 Corymbia calophylla 35 3 10; 20; 20 35; 35; 40 Living 20; ?; ? No 25 388293 6300439 Corymbia calophylla 25 - - - - No 26 388188 6300487 Eucalyptus marginata 18 - - - - No	No
24 388326 6300436 Corymbia calophylla 35 3 10; 20; 20 35; 35; 40 Living 20; ?; ? No 25 388293 6300439 Corymbia calophylla 25 - - - - - No 26 388188 6300487 Eucalyptus marginata 18 - - - - - No	No
25 388293 6300439 Corymbia calophylla 25 - - - - No 26 388188 6300487 Eucalyptus marginata 18 - - - - - No	No
25 388293 6300439 Corymbia calophylla 25 - - - - - No 26 388188 6300487 Eucalyptus marginata 18 - - - - - No	No
26 388188 6300487 Eucalyptus marginata 18 No	No
	No
	No
28 388347 6300458 Eucalyptus marginata 25 No	No
	es; potential
30 388304 6300491 Eucalyptus marginata 20 No	No

_				Tree	No. of possible	Hollow	Diameter		Hollow	Possibly	Evidence of past or
Tree	mE	mN	Tree species	height	large hollows	height	of branch	Status of branch	entrance	Suitable For	current breeding
No.			·	(m)	visible	(m)	(cm)	(living/dead)	diameter	Cockatoos	(Yes/No)
31	388250	6300534	Corymbia calophylla	25	-	-	-	-	-	No	No
32	388253	6300532	Eucalyptus marginata	25	-	-	-	-	-	No	No
33	388301	6300535	Eucalyptus marginata	27	-	-	-	-	-	No	No
34	388316	6300534	Corymbia calophylla	25	-	-	-	-	-	No	No
35	388337	6300564	Corymbia calophylla	30	-	-	-	-	-	No	No
36	388329	6300572	Eucalyptus marginata	20	-	-	-	-	-	No	No
37	388332	6300577	Eucalyptus marginata	30	1	20	40	Dead	~35?	No	No
38	388316	6300582	Corymbia calophylla	25	-	-	-	-	-	No	No
39	388285	6300586	Corymbia calophylla	25	-	-	-	-	1	No	No
40	388283	6300614	Corymbia calophylla	20	1	10	30	Dead	~30?	No	No
41	388313	6300612	Eucalyptus marginata	25	1	11	31	Living	~25?	No	No
42	388308	6300650	Corymbia calophylla	24	1	14	20	Dead	~15?	No	No
43	388249	6300651	Corymbia calophylla	20	1	18	35	Dead	?	No	No
44	388257	6300649	Eucalyptus marginata	15	-	-	-	-	1	No	No
45	388250	6300653	Eucalyptus marginata	20	2	17; 17	~30; 35	Dead	~20??	No	No
46	388231	6300639	Corymbia calophylla	25	1	19	40	Dead	20	No	No
47	388197	6300658	Corymbia calophylla	26	-	-	-	-	-	No	No
48	388184	6300688	Eucalyptus marginata	30	-	-	-	-	-	No	No
49	388142	6300652	Corymbia calophylla	30	-	-	-	-	-	No	No
50	388133	6300673	Corymbia calophylla	28	-	-	-	-	-	No	No
51	388150	6300701	Corymbia calophylla	28	-	-	-	-	-	No	No
52	388242	6300690	Corymbia calophylla	20	-	-	-	-	-	No	No
53	388247	6300694	Corymbia calophylla	20	-	-	-	-	-	No	No
54	388265	6300708	Corymbia calophylla	25	-	-	-	-	-	No	No
55	388322	6300735	Eucalyptus marginata	20	-	-	-	-	-	No	No
56	388304	6300754	Corymbia calophylla	20	-	-	-	-	-	No	No
57	388294	6300736	Corymbia calophylla	25	-	-	-	-	-	No	No
58	388252	6300722	Eucalyptus marginata	25	-	-	-	-	-	No	No
59	388275	6300759	Eucalyptus marginata	20	-	-	-	-	-	No	No
60	388271	6300767	Corymbia calophylla	25	-	-	-	-	-	No	No
61	388276	6300767	Corymbia calophylla	25	-	-	-	-	-	No	No
62	388241	6300783	Eucalyptus marginata	25	1	17	-	Living	~30??	No	No
63	388232	6300788	Eucalyptus marginata	25	-	-	-	-	-	No	No

Tree No.	mE	mN	Tree species	Tree height (m)	No. of possible large hollows visible	Hollow height (m)	Diameter of branch (cm)	Status of branch (living/dead)	Hollow entrance diameter	Possibly Suitable For Cockatoos	Evidence of past or current breeding (Yes/No)
64	388204	6300790	Eucalyptus marginata	18	-	-	-	-	-	No	No
65	388149	6300760	Eucalyptus marginata	30	-	-	-	-	-	No	No
66	388169	6300748	Corymbia calophylla	30	-	-	-	-	-	No	No
67	388169	6300782	Corymbia calophylla	30	-	-	-	-	-	No	No
68	388194	6300812	Corymbia calophylla	25	-	-	-	-	-	No	No
69	388288	6300827	Eucalyptus marginata	20	1	18	40	Dead	??	No	No
70	388312	6300831	Corymbia calophylla	28	-	ı	-	-	-	No	No
71	388305	6300824	Corymbia calophylla	20	-	1	-	-	-	No	No
72	388317	6300865	Corymbia calophylla	26	-	1	-	-	-	No	No
73	388245	6300837	Eucalyptus marginata	20	-	1	-	-	-	No	No
74	388190	6300831	Corymbia calophylla	30	1	20	35	Dead	; ;	Yes	No
75	388198	6300846	Corymbia calophylla	25	-	1	-	-	-	No	No
76	388198	6300815	Corymbia calophylla	25	-	1	-	-	-	No	No
77	388187	6300795	Corymbia calophylla	15	-	1	-	-	-	No	No
78	388171	6300784	Corymbia calophylla	30	1	20	45	Dead	40	Yes	No
79	388139	6300823	Corymbia calophylla	20	-	-	-	-	-	No	No
80	388079	6300732	Corymbia calophylla	30	-	-	-	-	-	No	No
81	388087	6300759	Eucalyptus marginata	25	-	-	-	-	-	No	No


WPT	Coordinates (MGA 94/Z50)	388289 mE	6300382 mN	Tree Species	Dead (Marri)	Survey Date	24/03/2021
5	Comments		or a black cockato	The hollow has a relatively large entrance o to use for nesting purposes. No evidend spout type hollows.			Unsuitable Hollows.









WPT	Coordinates (MGA 94/Z50)	388164 mE	6300402 mN	Tree Species	Marri	Survey Date	24/03/2021
13	Comments		table with one app	type hollow and a possible large side enti bearing to be too small and the other hav			Unsuitable Hollows.










WPT	Coordinates (MGA 94/Z50)	388213 mE	6300429 mN	Tree Species	Marri	Survey Date	24/03/2021
18	Comments			ut type hollow. The hollow was found to hand to have the hollow. No evidence of use by fauna of		Classification	Unsuitable Hollow.








WPT	Coordinates (MGA 94/Z50)	388326 mE	6300436 mN	Tree Species	Marri	Survey Date	24/03/2021
24	Comments	single side entry hol	low's entrancé (pi	lows. All but one hollow was found to be ctured below) appears to be too small for alah activity though not conclusive.		Classification	Unsuitable Hollow.







WPT	Coordinates (MGA 94/Z50)	388318 mE	6300485 mN	Tree Species	Marri	Survey Date	24/03/2021
29	Comments			rpe hollow. The hollow was found to have entrance (see picture below) suggesting			Chewed Hollow.







WPT	Coordinates (MGA 94/Z50)	388332 mE	6300577 mN	Tree Species	Jarrah	Survey Date	24/03/2021
37	Comments	found to have no de	pth when examine	arge chimney/spout type hollow. The ho ed with a drone. Several much smaller po e of use by fauna of any type.			Unsuitable Hollow/No Hollow.








WPT	Coordinates (MGA 94/Z50)	388283 mE	6300614 mN	Tree Species	Marri	Survey Date	24/03/2021
40	Comments		makes it unfavour	ollows. The hollow appears to have some able for black cockatoos to use for nesti			Unsuitable Hollow.







WPT	Coordinates (MGA 94/Z50)	388313 mE	6300611 mN	Tree Species	Jarrah	Survey Date	24/03/2021
41	Comments	provides entry into a	relatively small bra	ollow. The hollow appears to have son anch/trunk of a size unsuitable for black co by fauna of any type.			Unsuitable Hollow.







WPT	Coordinates (MGA 94/Z50)	388307 mE	6300650 mN	Tree Species	Marri	Survey Date	24/03/2021
42	Comments		small trunk of a siz	 The hollow appears to have some depther unsuitable for black cockatoos to use for be. 			Unsuitable Hollow.








WPT	Coordinates (MGA 94/Z50)	388249 mE	6300650 mN	Tree Species	Marri	Survey Date	24/03/2021
43	Comments			e hollow only provides entry into a relative o use for nesting purposes. No evidence			Unsuitable Hollow.







WPT	Coordinates (MGA 94/Z50)	388250 mE	6300652 mN	Tree Species	Jarrah	Survey Date	24/03/2021
45	Comments			vs. Both hollows only provide entry into ckatoos to use for nesting purposes. No e			Unsuitable Hollows.












WPT	Coordinates (MGA 94/Z50)	388230 mE	6300639 mN	Tree Species	Marri	Survey Date	24/03/2021
46	Comments	appears to have a lar	rge entrance and s	d recently when a branch of the tree brok some depth but appears too small internally nesting purposes. No evidence of use by	y to be considered	Classification	Unsuitable Hollow.








W	Coordinates (MGA 94/Z50)	388197 mE	6300657 mN	Tree Species	Marri	Survey Date	24/03/2021
4	7 Comments	Marri with a possible with a drone.	e side entry hollow	The hollow was found to be non-existed	nt when examined	Classification	No Hollow.







WPT	Coordinates (MGA 94/Z50)	388275 mE	6300758 mN	Tree Species	Jarrah	Survey Date	24/03/2021
59	Comments	Jarrah with possible with the drone.	chimney type hollo	w. The hollow was found to be non-existe	nt when examined	Classification	No Hollow.







WPT	Coordinates (MGA 94/Z50)	388241 mE	6300782 mN	Tree Species	Marri	Survey Date	24/03/2021
62	Comments			e hollow appears to be very shallow/ope toos to use for nesting purposes. No ev			Unsuitable Hollow.








WPT	Coordinates (MGA 94/Z50)	388288 mE	6300827 mN	Tree Species	Jarrah	Survey Date	24/03/2021
69	Comments			e hollow appears to be very shallow/ope toos to use for nesting purposes. No ev			Unsuitable Hollow.








WPT	Coordinates (MGA 94/Z50)	388189 mE	6300830 mN	Tree Species	Marri	Survey Date	24/03/2021
74	Comments		st be considered	e hollow has a large entrance and appears potentially suitable for black cockatoos t a of any type.			Unused Hollow.







WPT	Coordinates (MGA 94/Z50)	388187 mE	6300795 mN	Tree Species	Marri	Survey Date	24/03/2021
77	Comments			e hollow appears to be very shallow/oper toos to use for nesting purposes. No ev			Unsuitable Hollow.







WPT	Coordinates (MGA 94/Z50)	388170 mE	6300784 mN	Tree Species	Marri	Survey Date	24/03/2021
78	Comments) to be classified a	e hollows possibly joined. Both hollows ap as potentially suitable for black cockatoos			Unused Hollows.









WPT	Coordinates (MGA 94/Z50)	388087 mE	6300759 mN	Tree Species	Jarrah	Survey Date	24/03/2021
81	Comments	Near dead jarrah with a possible chimney type hollow. This hollow was found to be non-existent when examined with a drone. Several much smaller possible spout type hollows in dead branches.				Classification	Unsuitable Hollows.







DISCLAIMER

This fauna assessment report ("the report") has been prepared in accordance with the scope of services set out in the contract, or as otherwise agreed, between the Client and Greg Harewood ("the Author"). In some circumstances the scope of services may have been limited by a range of factors such as time, budget, access and/or site disturbance constraints. In accordance with the scope of services, the Author has relied upon the data and has conducted environmental field monitoring and/or testing in the preparation of the report. The nature and extent of monitoring and/or testing conducted is described in the report.

The conclusions are based upon field data and the environmental monitoring and/or testing carried out over a limited period of time and are therefore merely indicative of the environmental condition of the site at the time of preparing the report. Also it should be recognised that site conditions, can change with time.

Within the limitations imposed by the scope of services, the field assessment and preparation of this report have been undertaken and performed in a professional manner, in accordance with generally accepted practices and using a degree of skill and care ordinarily exercised by reputable environmental consultants under similar circumstances. No other warranty, expressed or implied, is made.

In preparing the report, the Author has relied upon data, surveys, analyses, designs, plans and other information provided by the Client and other individuals and organisations, most of which are referred to in the report ("the data"). Except as otherwise stated in the report, the Author has not verified the accuracy of completeness of the data. To the extent that the statements, opinions, facts, information, conclusions and/or recommendations in the report ("conclusions") are based in whole or part on the data, those conclusions are contingent upon the accuracy and completeness of the data. The Author will not be liable in relation to incorrect conclusions should any data, information or condition be incorrect or have been concealed, withheld, misrepresented or otherwise not fully disclosed to the Author.

The report has been prepared for the benefit of the Client and no other party. The Author assumes no responsibility and will not be liable to any other person or organisation for or in relation to any matter dealt with or conclusions expressed in the report, or for any loss or damage suffered by any other person or organisation arising from matters dealt with or conclusions expressed in the report (including without limitation matters arising from any negligent act or omission of the Author or for any loss or damage suffered by any other party relying upon the matters dealt with or conclusions expressed in the report). Other parties should not rely upon the report or the accuracy or completeness of any conclusions and should make their own enquiries and obtain independent advice in relation to such matters.

The Author will not be liable to update or revise the report to take into account any events or emergent circumstances or facts occurring or becoming apparent after the date of the report.