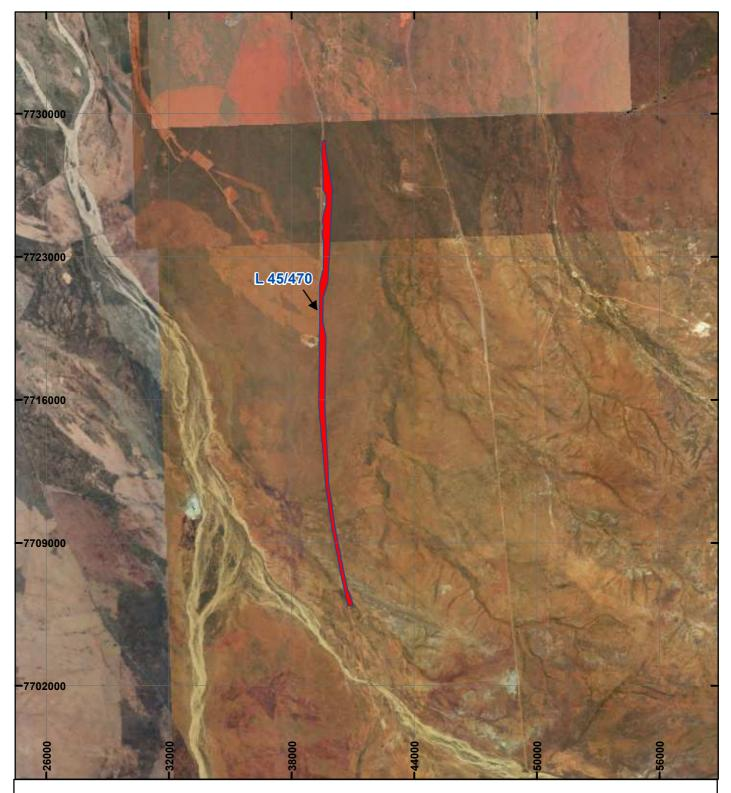
## PLAN 9282/1A



## LEGEND

Mining Tenements

Clearing Instruments

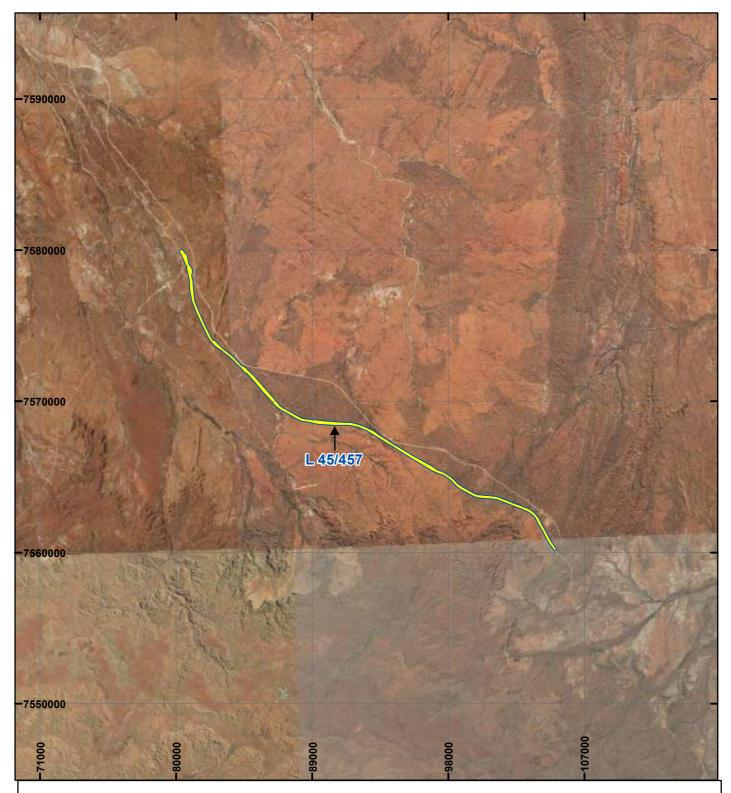
Areas Approved to Clear
Areas Subject to Condition 8

Orthophotography sourced from Landgate

 $\Delta$ 8,000 M Scale 1:185,000 (Appoximate when reproduced at A4) Geocentric Datum Australia 1994 Note: the data in this map have not been projected. This may result in geometric distortion or measurement inaccuracies. DANIEL ENDACOTT Date 08/07/2021 Officer with delegated authority under Section 20 of the Environmental Protection Act 1986 Information derived from this map should be confirmed with the data custodian acknowleged by the agency acronym in the legend.



## PLAN 9282/1B




## LEGEND

Mining Tenements

**Clearing Instruments** Areas Approved to Clear

Areas Subject to Condition 8

Orthophotography sourced from Landgate



WA Crow

right 2002