

CLEARING REFERRAL DETERMINATION NOTICE

Referral details

| Referral number: | REF 10429/1 |
|--------------------------------|---|
| Referral submitted by: | Regional Power Corporation, trading as Horizon |
| | Power |
| Purpose of proposed clearing: | Extension of the electricity supply system to support |
| | water supply infrastructure |
| Location of proposed clearing: | Lot 505 on Deposited Plan 64833 (Crown Reserve |
| | 23136) |
| | Lot 360 on Deposited Plan 76780 (Unallocated |
| | Crown Land) |
| Locality: | Halls Creek |
| | Mueller Ranges |
| Clearing size: | 0.128 hectares |
| Expiration date: | 29 January 2026 |

Referral determination

The Department of Water and Environmental Regulation has considered the above referral and determined under section 51DA(3) of the *Environmental Protection Act 1986* (the EP Act) that a clearing permit **is not required** for the proposed clearing of native vegetation within the areas cross-hatched green on the attached map detailed in Schedule 1.

The reason for this determination is that the proposed clearing satisfies all of the criteria specified in section 51DA(4) of the EP Act.

Please note that this determination is valid only until the expiration date specified above.


Temika Mathieson A/SENIOR ENVIRONMENTAL OFFICER NATIVE VEGETATION REGULATION

Officer delegated under section 20 of the Environmental Protection Act 1986

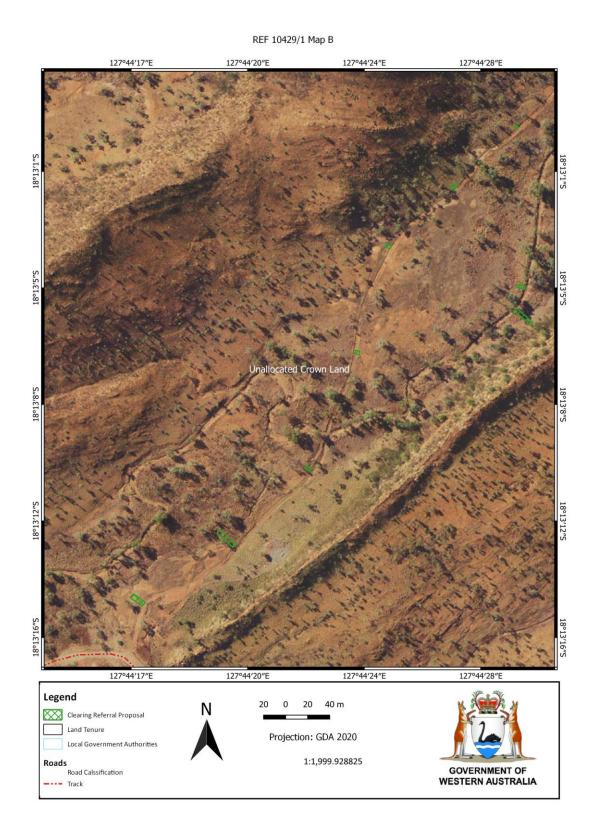
29 January 2024

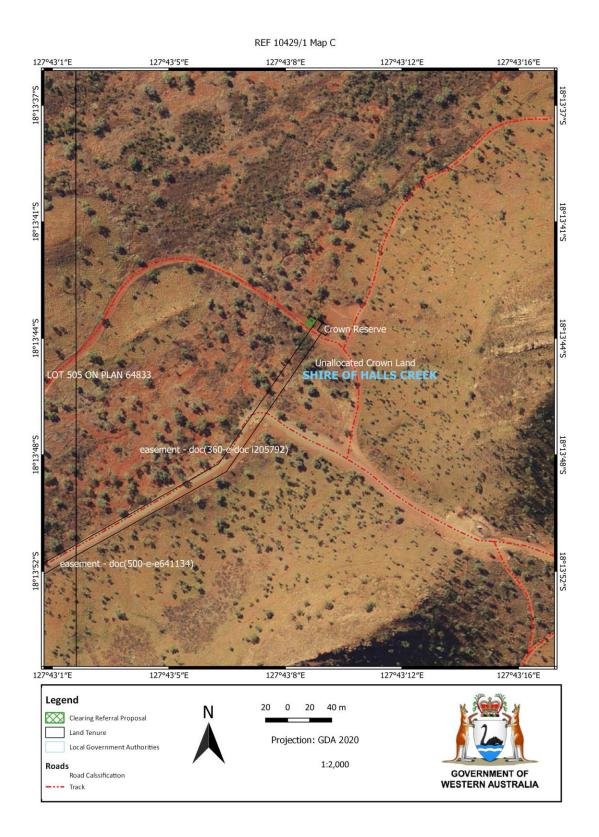
Schedule 1: Map

Figure 1: Maps of the referral areas within which clearing of native vegetation does not require a clearing permit.



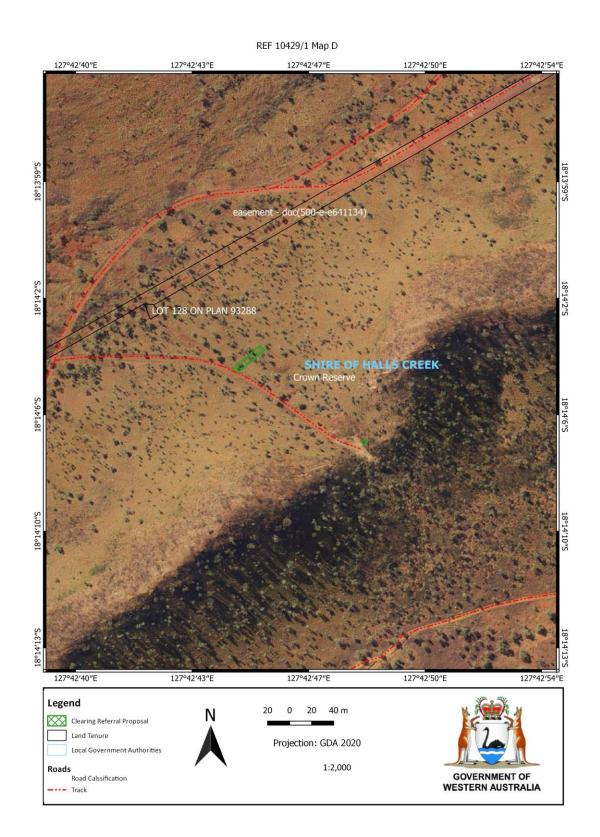
OFFICIAL



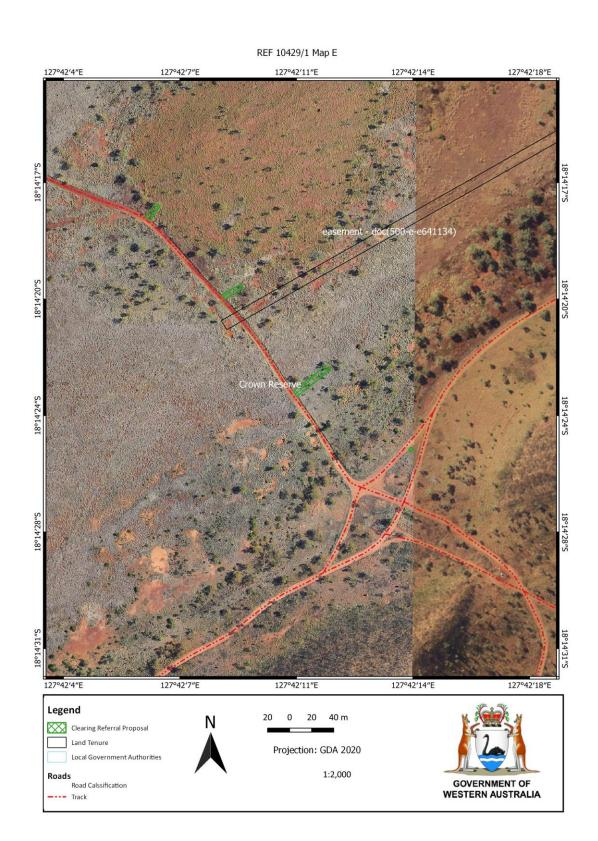


4

OFFICIAL



5



6